

TOWN OF NEWBURGH PLANNING BOARD TECHNICAL REVIEW COMMENTS

PROJECT NAME: PERUGINO 2 LOT SUBDIVISION

PROJECT NO.: 24-2

PROJECT LOCATION: SECTION 14, BLOCK 1, LOT 150.2

REVIEW DATE: 12 JULY 2024
MEETING DATE: 18 JULY 2024

PROJECT REPRESENTATIVE: NOSEK SURVEYING

- 1. The project is before the Board for a Public Hearing for the 2-lot subdivision. One new residential lot is proposed with the balance parcel remaining vacant.
- 2. The Planning Board declared a Negative Declaration for this Type I Action. The project is located in the Town's Critical Environmental Area Chadwick Reservoir Environs.
- 3. This office has reviewed provisions for water and sewer on the site and take no exception to the design plans proposed.
- 4. The project requires a driveway access permit from the Town Highway Superintendent prior to issuance of a building permit.

Respectfully submitted,

MHE Engineering, D.P.C.
Patrick of Office

Patrick J. Hines

Principal PJH/ltm/kbw

NOSEK ENGINEERING

2245 ALBANY POST ROAD WALDEN, NY 12586 (845) 926-7790

nosekengineering@hotmail.com

March 23, 2024

Town of Newburgh Planning Board 21 Hudson Valley Professional Plaza Newburgh, NY 12550

Attn: John Ewasutyn, Chairman

Re: Perugino 2-Lot Subdivision

Travis Lane

Town of Newburgh, Orange County, N.Y.

Dear Mr. Ewasutyn,

Pursuant to the technical review comments from MHE, Town Engineer dated January 23, 2024, attached please find revised plans to depict the following changes per their review:

- 1. So noted. No comment.
- 2. Plans were personally delivered to the Highway Superintendent's office on February 2, 2024.
- 3. As noted at the previous meeting, the wire fence denotes the area used for planting corn by the owner.
- 4. A completed long form EAF was previously submitted and is attached.
- 5. The sewage disposal system is now completed on the plans.
- 6. The plans were sent to the OCPD. It has been more than 30 days and we have not received any comments.
- 7. The bulk table has been updated accordingly.
- 8. The bulk table has been updated to show compliance with Section 185-22 specifically with regards to compliance with land activities and site development maximum coverage. Erosion control silt fencing and stabilized construction entrance is now also shown.

We have also sent out all certified mailings for the notification of proposed development and future public hearing.

Please feel free to contact me regarding any questions that you may have. Please place this matter on the next available planning board meeting.

Thank you in advance.

Sincerely,

John V. Nosek, P.E., Nosek Engineering

Cc: Brooke Perugino

Full Environmental Assessment Form Part 1 - Project and Setting

Instructions for Completing Part 1

Part 1 is to be completed by the applicant or project sponsor. Responses become part of the application for approval or funding, are subject to public review, and may be subject to further verification.

Complete Part 1 based on information currently available. If additional research or investigation would be needed to fully respond to any item, please answer as thoroughly as possible based on current information; indicate whether missing information does not exist, or is not reasonably available to the sponsor; and, when possible, generally describe work or studies which would be necessary to update or fully develop that information.

Applicants/sponsors must complete all items in Sections A & B. In Sections C, D & E, most items contain an initial question that must be answered either "Yes" or "No". If the answer to the initial question is "Yes", complete the sub-questions that follow. If the answer to the initial question is "No", proceed to the next question. Section F allows the project sponsor to identify and attach any additional information. Section G requires the name and signature of the applicant or project sponsor to verify that the information contained in Part 1 is accurate and complete.

A. Project and Applicant/Sponsor Information.

	·
building lot plus remaining lands of 8	8.6 acres. Lot will be serviced by
Telephone: 845-863-7075	
E-Mail: brooke.perugino@aol.com	
State: NY	Zip Code: 12550
Telephone: 845-926-77	90
E-Mail: nosekengineering@hotmail.com	
State: New York	Zip Code: 12586
Telephone: NA	
E-Mail: NA	
·	
State: New York	Zip Code ₁₂₅₅₀
	Telephone: 845-863-707 E-Mail: brooke.peruginon State: NY Telephone: 845-926-77 E-Mail: nosekengineeri State: New York Telephone: NA E-Mail: NA

B. Government Approvals

B. Government Approvals, Funding, or Spot assistance.)	nsorship. ("Funding" includes grants, loans, ta	x relief, and any othe	r forms of financial
Government Entity	If Yes: Identify Agency and Approval(s) Required	Applicati (Actual or	
a. City Counsel, Town Board, ☐Yes☐No or Village Board of Trustees			
b. City, Town or Village Yes No Planning Board or Commission	Subdivision Approval	December 2023	
c. City, Town or ☐Yes☐No Village Zoning Board of Appeals			
d. Other local agencies ☐Yes☐No			
e. County agencies ☐Yes☐No			
f. Regional agencies			
g. State agencies □Yes□No			
h. Federal agencies Yes No		<u></u>	
i. Coastal Resources.i. Is the project site within a Coastal Area, or	or the waterfront area of a Designated Inland W	aterway?	□Yes ☑ No
ii. Is the project site located in a community iii. Is the project site within a Coastal Erosior	with an approved Local Waterfront Revitalizat h Hazard Area?	ion Program?	☐ Yes ☑ No ☐ Yes ☐ No
C. Planning and Zoning			
C.1. Planning and zoning actions.			
 Will administrative or legislative adoption, or a only approval(s) which must be granted to enal If Yes, complete sections C, F and G. If No, proceed to question C.2 and cor 		-	□Yes ☑ No
C.2. Adopted land use plans.			
a. Do any municipally- adopted (city, town, vil where the proposed action would be located?		include the site	□Yes☑No
If Yes, does the comprehensive plan include spowould be located?	ecific recommendations for the site where the p	roposed action	□Yes□No
b. Is the site of the proposed action within any l Brownfield Opportunity Area (BOA); design or other?) If Yes, identify the plan(s):	ocal or regional special planning district (for exact of the state of Federal heritage area; watershed to the state of Federal heritage area; watershed to the state of Federal heritage area;		□Yes ☑ No
c. Is the proposed action located wholly or part or an adopted municipal farmland protection If Yes, identify the plan(s):		pal open space plan,	□Yes ☑ No

C.3. Zoning	
a. Is the site of the proposed action located in a municipality with an adopted zoning law or ordinance. If Yes, what is the zoning classification(s) including any applicable overlay district? RR Residential Zone	☑ Yes □ No
b. Is the use permitted or allowed by a special or conditional use permit?	✓ Yes No
c. Is a zoning change requested as part of the proposed action? If Yes, i. What is the proposed new zoning for the site?	☐ Yes ☑ No
C.4. Existing community services.	
a. In what school district is the project site located? Wallkill School District	
b. What police or other public protection forces serve the project site? Town of Newburgh	
c. Which fire protection and emergency medical services serve the project site? Cronomer Valley Fire District	
d. What parks serve the project site? Chadwick Lake PArk	
D. Project Details	
D.1. Proposed and Potential Development	
a. What is the general nature of the proposed action (e.g., residential, industrial, commercial, recreational; if mix components)? Residential Subdivision	ed, include all
b. a. Total acreage of the site of the proposed action? 9.5 acres	
b. Total acreage to be physically disturbed? c. Total acreage (project site and any contiguous properties) owned	
or controlled by the applicant or project sponsor? 9.5 acres	
 c. Is the proposed action an expansion of an existing project or use? i. If Yes, what is the approximate percentage of the proposed expansion and identify the units (e.g., acres, mile square feet)? %	☐ Yes No es, housing units,
d. Is the proposed action a subdivision, or does it include a subdivision? If Yes,	∠ Yes □ No
 i. Purpose or type of subdivision? (e.g., residential, industrial, commercial; if mixed, specify types) Residential - one new single family home 	
ii. Is a cluster/conservation layout proposed?	☐Yes ☑No
iii. Number of lots proposed? 2 iv. Minimum and maximum proposed lot sizes? Minimum 2.6 Acres Maximum 6.9 Acres	
e. Will the proposed action be constructed in multiple phases? i. If No, anticipated period of construction: months	☐ Yes 🗹 No
ii. If Yes:	
 Total number of phases anticipated Anticipated commencement date of phase 1 (including demolition) month year Anticipated completion date of final phase month year 	
 Generally describe connections or relationships among phases, including any contingencies where progretermine timing or duration of future phases: 	ress of one phase may

f Doos the musicest		4:-10	.		
f. Does the project if Yes, show number					✓Yes□No
	One Family	Two Family	Three Family	Multiple Family (four or more)	
	1	1 HO THINK	Tince I anniy	with the Laminy (total of more)	
Initial Phase					
At completion	1				
of all phases					
g. Does the propose If Yes,	d action include	new non-residentia	l construction (inclu	nding expansions)?	□Yes☑No
i. Total number of	fstructures				
ii. Dimensions (in	feet) of largest pr	oposed structure:	height:	width; and length	
iii. Approximate ex	tent of building s	pace to be heated of	or cooled:	square feet	
				result in the impoundment of any	□Yes☑No
liquids, such as c	reation of a water	supply, reservoir,	pond, lake, waste la	agoon or other storage?	
If Yes,					
<i>i</i> . Purpose of the ir <i>ii</i> . If a water impou	npoundment:				
				Ground water Surface water stream	ms Other specify:
iii. If other than wat	er, identify the ty	pe of impounded/c	contained liquids and	d their source.	
iv. Approximate siz	e of the proposed	l impoundment.	Volume:	million gallons; surface area:	acres
v. Dimensions of t	he proposed dam	or impounding stra	ucture:	height; length	"
vi. Construction me	thod/materials for	or the proposed dan	m or impounding str	ucture (e.g., earth fill, rock, wood, cond	crete):
					
D.2. Project Opera	ations		<u> </u>	, <u></u>	
(Not including as	u action include a	iny excavation, mil	ning, or dredging, di	aring construction, operations, or both?	☐Yes ☑ No
materials will ren	nerai sne prepara nain onsite)	tion, grading or ins	stantation of utilities	or foundations where all excavated	
If Yes:	idili Onsite)				
i. What is the purp	ose of the excava	tion or dredging?			
				be removed from the site?	-
 Volume (si 	ecify tons or cub	ic vards):	,) 10 proposed v		
Over what	duration of time?				
iii. Describe nature	and characteristic	s of materials to be	excavated or dredg	ged, and plans to use, manage or dispose	e of them.
iv. Will there be or		r processing of exc	avated materials?		Yes No
If yes, describe.		n processing or ex	cavated materials:		L I ES NO
v. What is the total	area to be dredge	ed or excavated? _		acres	·
vi. What is the max	imum area to be v	worked at any one	time?	acres	
vii. What would be t	the maximum dep	oth of excavation or	r dredging?	feet	
viii. Will the excava					∐Yes∐No
ix. Summarize site r	eclamation goals	and plan:	·		
-	 .				
		.		·	
				crease in size of, or encroachment	☐ Yes ✓ No
Into any existing	wenand, waterbo	wy, snorenne, beac	ch or adjacent area?		
	and or waterhods	which would be a	ffected (by name is	vater index number, wetland map numb	or or goographic
description):	and or materioody	which would be a	Treeted (by Haine, w	muex number, wettand map numb	er or geographic
					-
			·		

ii. Describe how the proposed action would affect that waterbody or wetland, e.g. excavation, fill, placed alteration of channels, banks and shorelines. Indicate extent of activities, alterations and additions in s	ment of structures, or square feet or acres:
iii. Will the proposed action cause or result in disturbance to bottom sediments? If Yes, describe:	□Yes□No
iv. Will the proposed action cause or result in the destruction or removal of aquatic vegetation?	□Yes□No
If Yes:	
acres of aquatic vegetation proposed to be removed:	
expected acreage of aquatic vegetation remaining after project completion:	
purpose of proposed removal (e.g. beach clearing, invasive species control, boat access):	<u> </u>
proposed method of plant removal:	
if chemical/herbicide treatment will be used, specify product(s): Describe any proposed recommendation / mitigation following that the second recommendation / mitigation following the second recommendation / mitigation / mi	
v. Describe any proposed reclamation/mitigation following disturbance:	
:. Will the proposed action use, or create a new demand for water?	✓ Yes □No
f Yes:	■ 1 €2 □ 140
i. Total anticipated water usage/demand per day: 400 gallons/day	
ii. Will the proposed action obtain water from an existing public water supply?	☐Yes Z No
f Yes:	
Name of district or service area:	
Does the existing public water supply have capacity to serve the proposal?	☐Yes☐No
• Is the project site in the existing district?	☐ Yes☐ No
• Is expansion of the district needed?	☐ Yes☐ No
 Do existing lines serve the project site? 	☐ Yes☐ No
iii. Will line extension within an existing district be necessary to supply the project? f Yes:	□Yes □No
Describe extensions or capacity expansions proposed to serve this project:	
Source(s) of supply for the district:	-
iv. Is a new water supply district or service area proposed to be formed to serve the project site?	
f, Yes:	☐ Yes☐No
 Applicant/sponsor for new district: Date application submitted or anticipated: 	
Proposed source(s) of supply for new district:	
v. If a public water supply will not be used, describe plans to provide water supply for the project:	
vi. If water supply will be from wells (public or private), what is the maximum pumping capacity:5	_ gallons/minute.
. Will the proposed action generate liquid wastes? f Yes:	∠ Yes N o
 i. Total anticipated liquid waste generation per day: 400 gallons/day ii. Nature of liquid wastes to be generated (e.g., sanitary wastewater, industrial; if combination, describe a 	all components and
approximate volumes or proportions of each):	
ii. Will the proposed action use any existing public wastewater treatment facilities?	□Yes☑No
If Yes:	
 Name of wastewater treatment plant to be used: Name of district: 	
 Does the existing wastewater treatment plant have capacity to serve the project? 	□Yes□No
• Is the project site in the existing district?	☐Yes ☐No
• Is expansion of the district needed?	□Yes □No

 Do existing sewer lines serve the project site? 	□Yes□No
 Will a line extension within an existing district be necessary to serve the project? 	□Yes□No
If Yes:	□ 162□INO
Describe extensions or capacity expansions proposed to serve this project:	
iv. Will a new wastewater (sewage) treatment district be formed to serve the project site?	□Yes ☑ No
If Yes:	
Applicant/sponsor for new district:	
Data amplication submitted or entisinated	
What is the receiving water for the wastewater discharge?	
v. If public facilities will not be used, describe plans to provide wastewater treatment for the project, including speci	<u> </u>
republic facilities will not be used, describe plans to provide wastewater treatment for the project, including speci	rying proposed
receiving water (name and classification if surface discharge or describe subsurface disposal plans): individual on-site subsurface septic system	
molviduai on-site substitiace septic system	
vi. Describe any plans or designs to capture, recycle or reuse liquid waste:	
e. Will the proposed action disturb more than one acre and create stormwater runoff, either from new point	☐Yes ☑No
sources (i.e. ditches, pipes, swales, curbs, gutters or other concentrated flows of stormwater) or non-point	
source (i.e. sheet flow) during construction or post construction?	
If Yes:	
i. How much impervious surface will the project create in relation to total size of project parcel?	
Square feet or acres (impervious surface)	
Square feet or acres (parcel size)	
ii Describe trace of new point sources	
ii. Describe types of new point sources.	
When the control of the Province of the Provin	
iii. Where will the stormwater runoff be directed (i.e. on-site stormwater management facility/structures, adjacent pr	operties,
groundwater, on-site surface water or off-site surface waters)?	
If to surface waters, identify receiving water bodies or wetlands:	
Will stormwater runoff flow to adjacent properties?	☐ Yes☐ No
iv. Does the proposed plan minimize impervious surfaces, use pervious materials or collect and re-use stormwater?	□Yes□No
f. Does the proposed action include, or will it use on-site, one or more sources of air emissions, including fuel	□Yes☑No
combustion, waste incineration, or other processes or operations?	I res No
If Yes, identify:	
i. Mobile sources during project operations (e.g., heavy equipment, fleet or delivery vehicles)	
ii. Stationary sources during construction (e.g., power generation, structural heating, batch plant, crushers)	
iii. Stationary sources during operations (e.g., process emissions, large boilers, electric generation)	
g. Will any air emission sources named in D.2.f (above), require a NY State Air Registration, Air Facility Permit,	□Yes□No
or Federal Clean Air Act Title IV or Title V Permit?	
If Yes:	
i. Is the project site located in an Air quality non-attainment area? (Area routinely or periodically fails to meet	□Yes□No
ambient air quality standards for all or some parts of the year)	
ii. In addition to emissions as calculated in the application, the project will generate:	
•Tons/year (short tons) of Carbon Dioxide (CO ₂)	
• Tons/year (short tons) of Nitrous Oxide (N ₂ O)	
Tons/year (short tons) of Perfluorocarbons (PFCs)	
•Tons/year (short tons) of Sulfur Hexafluoride (SF ₆)	
•Tons/year (short tons) of Carbon Dioxide equivalent of Hydroflourocarbons (HFCs)	
 Tons/year (short tons) of Hazardous Air Pollutants (HAPs) 	

 h. Will the proposed action generate or emit methane (including, but not limited to, sewage treatment plants, landfills, composting facilities)? If Yes: i. Estimate methane generation in tons/year (metric): ii. Describe any methane capture, control or elimination measures included in project design (e.g., combustion to generation); ii. Describe any methane capture, control or elimination measures included in project design (e.g., combustion to generate or emit methane (including, but not limited to, sewage treatment plants, landfills, composting facilities)? 	☐Yes ☑ No enerate heat or
 i. Will the proposed action result in the release of air pollutants from open-air operations or processes, such as quarry or landfill operations? If Yes: Describe operations and nature of emissions (e.g., diesel exhaust, rock particulates/dust): 	∐Yes☑No
j. Will the proposed action result in a substantial increase in traffic above present levels or generate substantial new demand for transportation facilities or services? If Yes: i. When is the peak traffic expected (Check all that apply):	∐Yes ⊿ No s):
 iii. Parking spaces: Existing Proposed Net increase/decrease iv. Does the proposed action include any shared use parking? v. If the proposed action includes any modification of existing roads, creation of new roads or change in existing vi. Are public/private transportation service(s) or facilities available within ½ mile of the proposed site? vii Will the proposed action include access to public transportation or accommodations for use of hybrid, electric or other alternative fueled vehicles? viii. Will the proposed action include plans for pedestrian or bicycle accommodations for connections to existing pedestrian or bicycle routes? 	☐Yes☐No access, describe: ☐Yes☐No ☐Yes☐No ☐Yes☐No
 k. Will the proposed action (for commercial or industrial projects only) generate new or additional demand for energy? If Yes: i. Estimate annual electricity demand during operation of the proposed action: ii. Anticipated sources/suppliers of electricity for the project (e.g., on-site combustion, on-site renewable, via grid/loother): iii. Will the proposed action require a new, or an upgrade, to an existing substation? 	□Yes No ocal utility, or □Yes No
1. Hours of operation. Answer all items which apply. ii. During Operations: • Monday - Friday: • Monday - Friday: • Saturday: • Saturday: • Sunday: • Sunday: • Holidays: • Holidays:	

 m. Will the proposed action produce noise that will exceed existing ambient noise levels during construction, operation, or both? If yes: i. Provide details including sources, time of day and duration: 	□Yes□No
ii. Will the proposed action remove existing natural barriers that could act as a noise barrier or screen? Describe:	□Yes□No
n. Will the proposed action have outdoor lighting? If yes: i. Describe source(s), location(s), height of fixture(s), direction/aim, and proximity to nearest occupied structure.	☐Yes ☑No
ii. Will proposed action remove existing natural barriers that could act as a light barrier or screen? Describe:	□Yes□No
o. Does the proposed action have the potential to produce odors for more than one hour per day? If Yes, describe possible sources, potential frequency and duration of odor emissions, and proximity to near occupied structures:	☐ Yes ☑ No est
p. Will the proposed action include any bulk storage of petroleum (combined capacity of over 1,100 gallons) or chemical products 185 gallons in above ground storage or any amount in underground storage? If Yes: i. Product(s) to be stored ii. Volume(s) per unit time (e.g., month, year) iii. Generally, describe the proposed storage facilities:	☐ Yes ☑ No
q. Will the proposed action (commercial, industrial and recreational projects only) use pesticides (i.e., herbicides insecticides) during construction or operation? If Yes: i. Describe proposed treatment(s):	s, □Yes ☑No
ii. Will the proposed action use Integrated Pest Management Practices?	☐ Yes ☐No
r. Will the proposed action (commercial or industrial projects only) involve or require the management or disposof solid waste (excluding hazardous materials)? If Yes: i. Describe any solid waste(s) to be generated during construction or operation of the facility: • Construction: tons per (unit of time) ii. Describe any proposals for on-site minimization, recycling or reuse of materials to avoid disposal as solid w • Construction:	sal □ Yes ☑No vaste:
Operation: iii. Proposed disposal methods/facilities for solid waste generated on-site: Construction:	
Operation:	

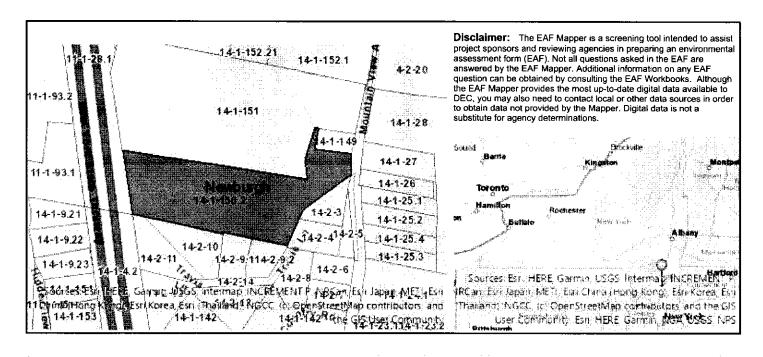
s. Does the proposed action include construction or modi	ification of a solid waste n	nanagement facility?	Yes No
If Yes: i Type of management or handling of waste proposed.	for the size (
 Type of management or handling of waste proposed other disposal activities); 	for the site (e.g., recycling	g or transfer station, compostin	g, landfill, or
ii. Anticipated rate of disposal/processing:	· · · · · · · · · · · · · · · · · · ·	<u> </u>	
• Tons/month, if transfer or other non-	combustion/thermal treatn	nent, or	
 Tons/hour, if combustion or thermal 	treatment	,	
iii. If landfill, anticipated site life:	years		
t. Will the proposed action at the site involve the comme	rcial generation, treatment	, storage, or disposal of hazard	ous Yes No
waste?	- ,	, <u> </u>	
If Yes:			
i. Name(s) of all hazardous wastes or constituents to be	generated, handled or ma	naged at facility:	
	<u>. </u>		
ii. Generally describe processes or activities involving h	azardous wastes or consti	tuents:	
Street Consideration and the Land and the La			
iii. Specify amount to be handled or generated to	ons/month		
iv. Describe any proposals for on-site minimization, rec	yening or reuse of nazargo	us constituents:	
	·		
v. Will any hazardous wastes be disposed at an existing	offsite hazardous waste fa	acility?	☐Yes☐No
If Yes: provide name and location of facility:			
If No: describe proposed management of any hazardous v	wastes which will not be so	ent to a hazardous waste facility	y:
E. Site and Setting of Proposed Action			
E 1 Landurges on and amount discount in the			·
E.1. Land uses on and surrounding the project site			
a. Existing land uses.	* · · · · · · ·		· · · · · · · · · · · · · · · · · · ·
i. Check all uses that occur on, adjoining and near the ☐ Urban ☐ Industrial ☐ Commercial ☑ Reside	project site.	1 (C	
☐ Forest ☐ Agriculture ☐ Aquatic ☐ Other	(specify):	aral (non-farm)	
ii. If mix of uses, generally describe:	(openis)		
b. Land uses and covertypes on the project site.	<u> </u>		<u>u </u>
Land use or	Current	Acreage After	Change
Covertype	Acreage	Project Completion	(Acres +/-)
Roads, buildings, and other paved or impervious		•	
surfaces	0.0	0.4	+0.4
• Forested			
Meadows, grasslands or brushlands (non-	9.5	9.1	0.4
agricultural, including abandoned agricultural)		9.1	-0.4
Agricultural	· · · · · · · · · · · · · · · · · · ·		
(includes active orchards, field, greenhouse etc.)			
Surface water features			
(lakes, ponds, streams, rivers, etc.)			
Wetlands (freshwater or tidal)			
Non-vegetated (bare rock, earth or fill)			·- <u>-</u>
• Other			
Describe:			

i. If Yes: explain:	□Yes☑No
d. Are there any facilities serving children, the elderly, people with disabilities (e.g., schools, hospitals, licensed day care centers, or group homes) within 1500 feet of the project site? f Yes, i. Identify Facilities:	□Yes ₽ No
. Does the project site contain an existing dam?	□Yes∎No
f Yes:	
 i. Dimensions of the dam and impoundment: Dam height: feet 	
A Domilar ash	
Surface and	
Volume impounded: gallons OR acre-feet	
ii. Dam's existing hazard classification:	
iii. Provide date and summarize results of last inspection:	
Has the project site ever been used as a municipal, commercial or industrial solid waste management facility, or does the project site adjoin property which is now, or was at one time, used as a solid waste management facility: Yes:	☐Yes ☑No cility?
i. Has the facility been formally closed?	I IYesi I No
i. Has the facility been formally closed?If yes, cite sources/documentation:	□Yes□ No
	∐Yes∐ No
If yes, cite sources/documentation:	∐Yes∐ No
If yes, cite sources/documentation: ii. Describe the location of the project site relative to the boundaries of the solid waste management facility: Compared to the solid waste management facility: C	
If yes, cite sources/documentation: ii. Describe the location of the project site relative to the boundaries of the solid waste management facility: Compared to the solid waste management facility: C	
If yes, cite sources/documentation: Describe the location of the project site relative to the boundaries of the solid waste management facility: Describe any development constraints due to the prior solid waste activities: Have hazardous wastes been generated, treated and/or disposed of at the site, or does the project site adjoin property which is now or was at one time used to commercially treat, store and/or dispose of hazardous waste?	□Yes☑No
If yes, cite sources/documentation: Describe the location of the project site relative to the boundaries of the solid waste management facility: Describe any development constraints due to the prior solid waste activities: Have hazardous wastes been generated, treated and/or disposed of at the site, or does the project site adjoin property which is now or was at one time used to commercially treat, store and/or dispose of hazardous waste? Yes:	□ Yes Z No
If yes, cite sources/documentation: Describe the location of the project site relative to the boundaries of the solid waste management facility: Describe any development constraints due to the prior solid waste activities: Have hazardous wastes been generated, treated and/or disposed of at the site, or does the project site adjoin property which is now or was at one time used to commercially treat, store and/or dispose of hazardous waste? Yes: Describe waste(s) handled and waste management activities, including approximate time when activities occu	□ Yes Z No
If yes, cite sources/documentation: Describe the location of the project site relative to the boundaries of the solid waste management facility: Describe any development constraints due to the prior solid waste activities: Have hazardous wastes been generated, treated and/or disposed of at the site, or does the project site adjoin property which is now or was at one time used to commercially treat, store and/or dispose of hazardous waste? Yes: Describe waste(s) handled and waste management activities, including approximate time when activities occu Potential contamination history. Has there been a reported spill at the proposed project site, or have any remedial actions been conducted at or adjacent to the proposed site?	□ Yes Z No
• If yes, cite sources/documentation: Describe the location of the project site relative to the boundaries of the solid waste management facility: Describe any development constraints due to the prior solid waste activities: Have hazardous wastes been generated, treated and/or disposed of at the site, or does the project site adjoin property which is now or was at one time used to commercially treat, store and/or dispose of hazardous waste? Yes: Describe waste(s) handled and waste management activities, including approximate time when activities occu Potential contamination history. Has there been a reported spill at the proposed project site, or have any remedial actions been conducted at or adjacent to the proposed site? Yes: Is any portion of the site listed on the NYSDEC Spills Incidents database or Environmental Site Remediation database? Check all that apply:	☐ Yes ☑ No rred: ☐ Yes ☑ No ☐ Yes ☐ No
 If yes, cite sources/documentation: Describe the location of the project site relative to the boundaries of the solid waste management facility: Describe any development constraints due to the prior solid waste activities: Have hazardous wastes been generated, treated and/or disposed of at the site, or does the project site adjoin property which is now or was at one time used to commercially treat, store and/or dispose of hazardous waste? Yes: 	☐Yes ☑No rred: ☐Yes ☑ No ☐Yes ☑ No
• If yes, cite sources/documentation: Describe the location of the project site relative to the boundaries of the solid waste management facility: Describe any development constraints due to the prior solid waste activities: Have hazardous wastes been generated, treated and/or disposed of at the site, or does the project site adjoin property which is now or was at one time used to commercially treat, store and/or dispose of hazardous waste? Yes: Describe waste(s) handled and waste management activities, including approximate time when activities occu Potential contamination history. Has there been a reported spill at the proposed project site, or have any remedial actions been conducted at or adjacent to the proposed site? Yes: Is any portion of the site listed on the NYSDEC Spills Incidents database or Environmental Site Remediation database? Check all that apply:	☐ Yes ☑ No rred: ☐ Yes ☑ No ☐ Yes ☐ No
If yes, cite sources/documentation: Describe the location of the project site relative to the boundaries of the solid waste management facility: Describe any development constraints due to the prior solid waste activities: Have hazardous wastes been generated, treated and/or disposed of at the site, or does the project site adjoin property which is now or was at one time used to commercially treat, store and/or dispose of hazardous waste? Yes: Describe waste(s) handled and waste management activities, including approximate time when activities occu Potential contamination history. Has there been a reported spill at the proposed project site, or have any remedial actions been conducted at or adjacent to the proposed site? Yes: Is any portion of the site listed on the NYSDEC Spills Incidents database or Environmental Site Remediation database? Check all that apply: Yes - Spills Incidents database Provide DEC ID number(s): Provide DEC ID number(s):	☐ Yes No rred: ☐ Yes No ☐ Yes No
If yes, cite sources/documentation: Describe the location of the project site relative to the boundaries of the solid waste management facility: Describe any development constraints due to the prior solid waste activities: Have hazardous wastes been generated, treated and/or disposed of at the site, or does the project site adjoin property which is now or was at one time used to commercially treat, store and/or dispose of hazardous waste? Yes: Describe waste(s) handled and waste management activities, including approximate time when activities occu Potential contamination history. Has there been a reported spill at the proposed project site, or have any remedial actions been conducted at or adjacent to the proposed site? Yes: Is any portion of the site listed on the NYSDEC Spills Incidents database or Environmental Site Remediation database? Check all that apply: Yes - Spills Incidents database Provide DEC ID number(s): Provide DEC ID number(s):	☐ Yes No rred: ☐ Yes No ☐ Yes No

v. Is the project site subject to an institutional control limiting property uses?	□Yes□No
If yes, DEC site ID number:	
 Describe the type of institutional control (e.g., deed restriction or easement): Describe any use limitations: 	
Describe any use limitations: Describe any engineering controls: Will the project of the described in the descri	
Will the project affect the institutional or engineering controls in place?	□Yes□No
Explain:	
E.2. Natural Resources On or Near Project Site	
a. What is the average depth to bedrock on the project site? 6 feet	
b. Are there bedrock outcroppings on the project site?	□Yes☑No
If Yes, what proportion of the site is comprised of bedrock outcroppings?%	
c. Predominant soil type(s) present on project site: MdC 100 %	
	·
d. What is the average depth to the water table on the project site? Average: 6+ feet	
e. Drainage status of project site soils: Well Drained: 80 % of site	·- <u>-</u>
✓ Moderately Well Drained: 20% of site	
Poorly Drained % of site	
f. Approximate proportion of proposed action site with slopes: 0-10%: 10 % of site	-
 ✓ 10-15%: 90 % of site ✓ 15% or greater: % of site 	
g. Are there any unique geologic features on the project site?	
If Yes, describe:	□Yes☑No
	
h Surface water features	
h. Surface water features. i. Does any portion of the project site contain wetlands or other waterbodies (including streams, rivers.	□Yes•No
i. Does any portion of the project site contain wetlands or other waterbodies (including streams, rivers, ponds or lakes)?	□Yes☑No
i. Does any portion of the project site contain wetlands or other waterbodies (including streams, rivers, ponds or lakes)?ii. Do any wetlands or other waterbodies adjoin the project site?	□Yes Z No
 i. Does any portion of the project site contain wetlands or other waterbodies (including streams, rivers, ponds or lakes)? ii. Do any wetlands or other waterbodies adjoin the project site? If Yes to either i or ii, continue. If No, skip to E.2.i. 	□Yes☑No
 i. Does any portion of the project site contain wetlands or other waterbodies (including streams, rivers, ponds or lakes)? ii. Do any wetlands or other waterbodies adjoin the project site? If Yes to either i or ii, continue. If No, skip to E.2.i. iii. Are any of the wetlands or waterbodies within or adjoining the project site regulated by any federal, 	
 i. Does any portion of the project site contain wetlands or other waterbodies (including streams, rivers, ponds or lakes)? ii. Do any wetlands or other waterbodies adjoin the project site? If Yes to either i or ii, continue. If No, skip to E.2.i. iii. Are any of the wetlands or waterbodies within or adjoining the project site regulated by any federal, state or local agency? 	□Yes☑No
 i. Does any portion of the project site contain wetlands or other waterbodies (including streams, rivers, ponds or lakes)? ii. Do any wetlands or other waterbodies adjoin the project site? If Yes to either i or ii, continue. If No, skip to E.2.i. iii. Are any of the wetlands or waterbodies within or adjoining the project site regulated by any federal, state or local agency? iv. For each identified regulated wetland and waterbody on the project site, provide the following information: 	□Yes ☑No
 i. Does any portion of the project site contain wetlands or other waterbodies (including streams, rivers, ponds or lakes)? ii. Do any wetlands or other waterbodies adjoin the project site? If Yes to either i or ii, continue. If No, skip to E.2.i. iii. Are any of the wetlands or waterbodies within or adjoining the project site regulated by any federal, state or local agency? iv. For each identified regulated wetland and waterbody on the project site, provide the following information: Streams: Name Classification Lakes or Ponds: Name Classification 	□Yes ☑ No □Yes ☑ No
 i. Does any portion of the project site contain wetlands or other waterbodies (including streams, rivers, ponds or lakes)? ii. Do any wetlands or other waterbodies adjoin the project site? If Yes to either i or ii, continue. If No, skip to E.2.i. iii. Are any of the wetlands or waterbodies within or adjoining the project site regulated by any federal, state or local agency? iv. For each identified regulated wetland and waterbody on the project site, provide the following information: Streams: Name Classification Lakes or Ponds: Name Classification Wetlands: Name Approximate Size 	□Yes ☑ No □Yes ☑ No
 i. Does any portion of the project site contain wetlands or other waterbodies (including streams, rivers, ponds or lakes)? ii. Do any wetlands or other waterbodies adjoin the project site? If Yes to either i or ii, continue. If No, skip to E.2.i. iii. Are any of the wetlands or waterbodies within or adjoining the project site regulated by any federal, state or local agency? iv. For each identified regulated wetland and waterbody on the project site, provide the following information: Streams: Name Classification Lakes or Ponds: Name Wetlands: Name Approximate Size Wetland No. (if regulated by DEC)	□Yes ☑No
 i. Does any portion of the project site contain wetlands or other waterbodies (including streams, rivers, ponds or lakes)? ii. Do any wetlands or other waterbodies adjoin the project site? If Yes to either i or ii, continue. If No, skip to E.2.i. iii. Are any of the wetlands or waterbodies within or adjoining the project site regulated by any federal, state or local agency? iv. For each identified regulated wetland and waterbody on the project site, provide the following information: Streams: Name Classification Lakes or Ponds: Name Wetlands: Name Wetland No. (if regulated by DEC) v. Are any of the above water bodies listed in the most recent compilation of NYS water quality-impaired waterbodies?	□Yes ☑ No □Yes ☑ No
 i. Does any portion of the project site contain wetlands or other waterbodies (including streams, rivers, ponds or lakes)? ii. Do any wetlands or other waterbodies adjoin the project site? If Yes to either i or ii, continue. If No, skip to E.2.i. iii. Are any of the wetlands or waterbodies within or adjoining the project site regulated by any federal, state or local agency? iv. For each identified regulated wetland and waterbody on the project site, provide the following information: Streams: Name Classification Lakes or Ponds: Name Wetlands: Name Wetland No. (if regulated by DEC) v. Are any of the above water bodies listed in the most recent compilation of NYS water quality-impaired	□Yes ☑No □Yes ☑No □Yes ☑No
 i. Does any portion of the project site contain wetlands or other waterbodies (including streams, rivers, ponds or lakes)? ii. Do any wetlands or other waterbodies adjoin the project site? If Yes to either i or ii, continue. If No, skip to E.2.i. iii. Are any of the wetlands or waterbodies within or adjoining the project site regulated by any federal, state or local agency? iv. For each identified regulated wetland and waterbody on the project site, provide the following information: Streams: Name Classification Lakes or Ponds: Name Wetlands: Name Wetland No. (if regulated by DEC) v. Are any of the above water bodies listed in the most recent compilation of NYS water quality-impaired waterbodies? If yes, name of impaired water body/bodies and basis for listing as impaired:	□Yes ☑No □Yes ☑No □Yes ☑No
 i. Does any portion of the project site contain wetlands or other waterbodies (including streams, rivers, ponds or lakes)? ii. Do any wetlands or other waterbodies adjoin the project site? If Yes to either i or ii, continue. If No, skip to E.2.i. iii. Are any of the wetlands or waterbodies within or adjoining the project site regulated by any federal, state or local agency? iv. For each identified regulated wetland and waterbody on the project site, provide the following information: Streams: Name Classification Eakes or Ponds: Name Wetlands: Wetland No. (if regulated by DEC) v. Are any of the above water bodies listed in the most recent compilation of NYS water quality-impaired waterbodies? If yes, name of impaired water body/bodies and basis for listing as impaired: i. Is the project site in a designated Floodway? 	□Yes ☑No □Yes ☑No □Yes ☑No
 i. Does any portion of the project site contain wetlands or other waterbodies (including streams, rivers, ponds or lakes)? ii. Do any wetlands or other waterbodies adjoin the project site? If Yes to either i or ii, continue. If No, skip to E.2.i. iii. Are any of the wetlands or waterbodies within or adjoining the project site regulated by any federal, state or local agency? iv. For each identified regulated wetland and waterbody on the project site, provide the following information: Streams: Name Classification b. Wetlands: Name Wetland No. (if regulated by DEC) v. Are any of the above water bodies listed in the most recent compilation of NYS water quality-impaired waterbodies? If yes, name of impaired water body/bodies and basis for listing as impaired: i. Is the project site in a designated Floodway? j. Is the project site in the 100-year Floodplain? 	□Yes ☑No □Yes ☑No □Yes ☑No
 i. Does any portion of the project site contain wetlands or other waterbodies (including streams, rivers, ponds or lakes)? ii. Do any wetlands or other waterbodies adjoin the project site? If Yes to either i or ii, continue. If No, skip to E.2.i. iii. Are any of the wetlands or waterbodies within or adjoining the project site regulated by any federal, state or local agency? iv. For each identified regulated wetland and waterbody on the project site, provide the following information: Streams: Name Classification Eakes or Ponds: Name Wetlands: Wetland No. (if regulated by DEC) v. Are any of the above water bodies listed in the most recent compilation of NYS water quality-impaired waterbodies? If yes, name of impaired water body/bodies and basis for listing as impaired: i. Is the project site in a designated Floodway? 	Yes ✓No Yes ✓No Yes ✓No
 i. Does any portion of the project site contain wetlands or other waterbodies (including streams, rivers, ponds or lakes)? ii. Do any wetlands or other waterbodies adjoin the project site? If Yes to either i or ii, continue. If No, skip to E.2.i. iii. Are any of the wetlands or waterbodies within or adjoining the project site regulated by any federal, state or local agency? iv. For each identified regulated wetland and waterbody on the project site, provide the following information: Streams: Name Classification b. Lakes or Ponds: Name Wetlands: Name Wetlands: Name Approximate Size v. Are any of the above water bodies listed in the most recent compilation of NYS water quality-impaired waterbodies? If yes, name of impaired water body/bodies and basis for listing as impaired: i. Is the project site in a designated Floodway? j. Is the project site in the 100-year Floodplain? k. Is the project site in the 500-year Floodplain? l. Is the project site located over, or immediately adjoining, a primary, principal or sole source aquifer?	Yes ✓No Yes ✓No Yes ✓No Yes ✓No Yes ✓No
 i. Does any portion of the project site contain wetlands or other waterbodies (including streams, rivers, ponds or lakes)? ii. Do any wetlands or other waterbodies adjoin the project site? If Yes to either i or ii, continue. If No, skip to E.2.i. iii. Are any of the wetlands or waterbodies within or adjoining the project site regulated by any federal, state or local agency? iv. For each identified regulated wetland and waterbody on the project site, provide the following information: Streams: Name Classification b. Lakes or Ponds: Name Wetlands: Name Wetland No. (if regulated by DEC) v. Are any of the above water bodies listed in the most recent compilation of NYS water quality-impaired waterbodies? If yes, name of impaired water body/bodies and basis for listing as impaired: i. Is the project site in a designated Floodway? j. Is the project site in the 100-year Floodplain? k. Is the project site in the 500-year Floodplain? 1. Is the project site located over, or immediately adjoining, a primary, principal or sole source aquifer? If Yes:	☐Yes ☑No
 i. Does any portion of the project site contain wetlands or other waterbodies (including streams, rivers, ponds or lakes)? ii. Do any wetlands or other waterbodies adjoin the project site? If Yes to either i or ii, continue. If No, skip to E.2.i. iii. Are any of the wetlands or waterbodies within or adjoining the project site regulated by any federal, state or local agency? iv. For each identified regulated wetland and waterbody on the project site, provide the following information: Streams: Name Classification b. Lakes or Ponds: Name Wetlands: Name Wetlands: Name Approximate Size v. Are any of the above water bodies listed in the most recent compilation of NYS water quality-impaired waterbodies? If yes, name of impaired water body/bodies and basis for listing as impaired: i. Is the project site in a designated Floodway? j. Is the project site in the 100-year Floodplain? k. Is the project site in the 500-year Floodplain? l. Is the project site located over, or immediately adjoining, a primary, principal or sole source aquifer?	☐Yes ☑No

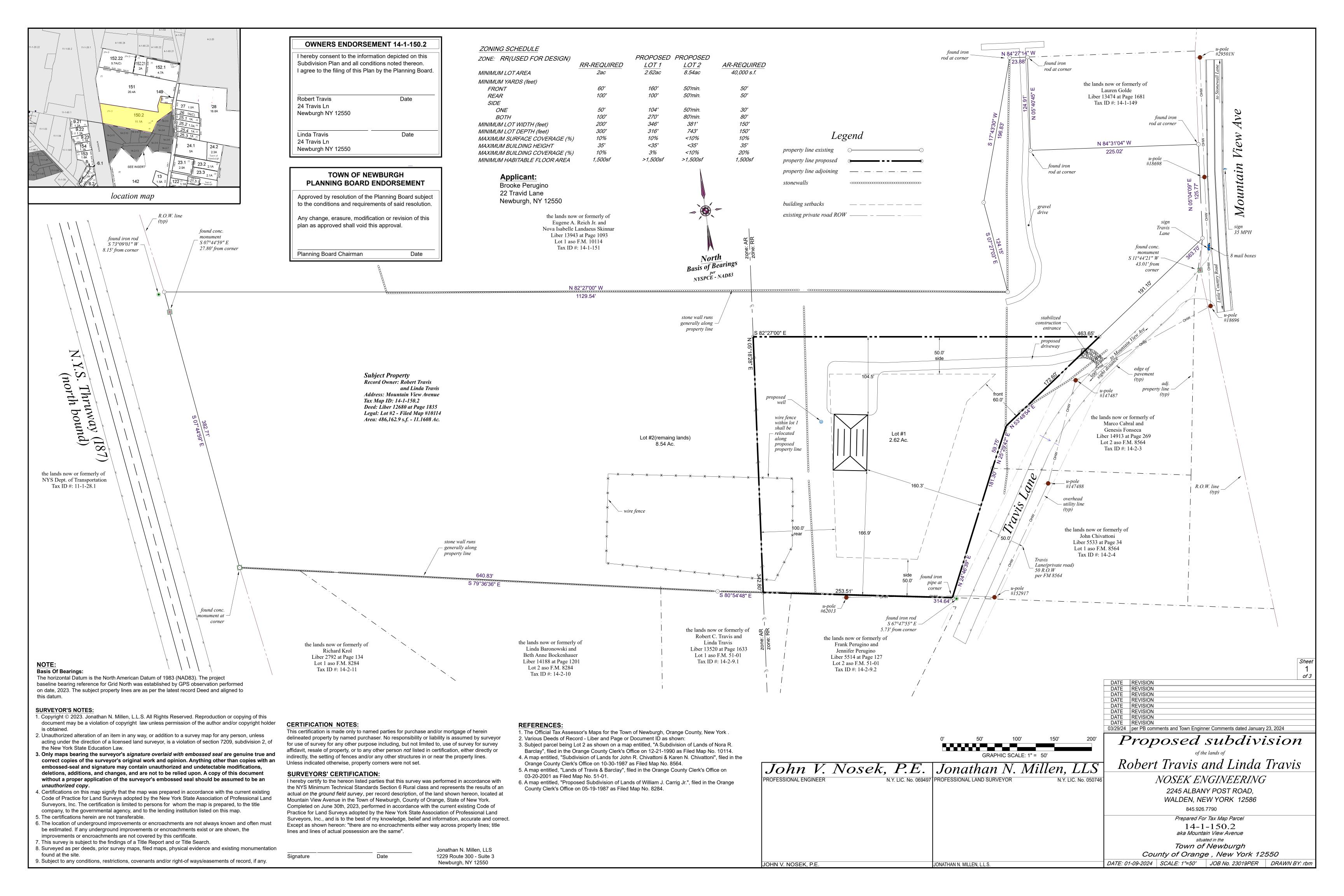
m. Identify the predominant wildlife species that occupy or use the project site:	
n. Does the project site contain a designated significant natural community? If Yes:	☐Yes ☑No
i. Describe the habitat/community (composition, function, and basis for designation):	
ii. Source(s) of description or evaluation:	
iii. Extent of community/habitat:	
 Currently: acres Following completion of project as proposed: acres 	
• Gain or loss (indicate + or -):	
o. Does project site contain any species of plant or animal that is listed by the federal government or NYS as	☐ Yes ✓ No
endangered or threatened, or does it contain any areas identified as habitat for an endangered or threatened spec	eies?
If Yes:	
i. Species and listing (endangered or threatened):	
p. Does the project site contain any species of plant or animal that is listed by NYS as rare, or as a species of special concern?	□Yes☑No
If Yes:	
i. Species and listing:	_
q. Is the project site or adjoining area currently used for hunting, trapping, fishing or shell fishing? If yes, give a brief description of how the proposed action may affect that use:	□Yes□No
E.3. Designated Public Resources On or Near Project Site	
a. Is the project site, or any portion of it, located in a designated agricultural district certified pursuant to	☐Yes ✓ No
Agriculture and Markets Law, Article 25-AA, Section 303 and 304?	I es NIVO
If Yes, provide county plus district name/number:	
b. Are agricultural lands consisting of highly productive soils present?	□Yes□No
i. If Yes: acreage(s) on project site?	
ii. Source(s) of soil rating(s):	
c. Does the project site contain all or part of, or is it substantially contiguous to, a registered National Natural Landmark?	□Yes☑No
If Yes:	
i. Nature of the natural landmark:	
ii. Provide brief description of landmark, including values behind designation and approximate size/extent:	
d. Is the project site located in or does it adjoin a state listed Critical Environmental Area?	☑ Yes No
If Yes:	۰۰۰ ۱۳
i. CEA name: Chadwick Lake Reservoir ii. Basis for designation: Development threat to public health	
iii. Designating agency and date: Agency:Newburgh, Town of, Date:5-21-87	

e. Does the project site contain, or is it substantially contiguous to, a building, archaeological site, or district which is listed on the National or State Register of Historic Places, or that has been determined by the Commissi Office of Parks, Recreation and Historic Preservation to be eligible for listing on the State Register of Historic Pl If Yes: i. Nature of historic/archaeological resource: Archaeological Site Historic Building or District ii. Name: iii. Brief description of attributes on which listing is based:	☐ Yes☐ No oner of the NYS aces?
f. Is the project site, or any portion of it, located in or adjacent to an area designated as sensitive for archaeological sites on the NY State Historic Preservation Office (SHPO) archaeological site inventory?	☐Yes ☑ No
g. Have additional archaeological or historic site(s) or resources been identified on the project site? If Yes: i. Describe possible resource(s): ii. Basis for identification:	□Yes□No
h. Is the project site within fives miles of any officially designated and publicly accessible federal, state, or local scenic or aesthetic resource? If Yes: i. Identify resource: Notice of or besigned and publicly accessible federal, state, or local scenic or aesthetic resource?	□Yes □No
 ii. Nature of, or basis for, designation (e.g., established highway overlook, state or local park, state historic trail or etc.); iii. Distance between project and resource: miles. 	scenic byway,
 i. Is the project site located within a designated river corridor under the Wild, Scenic and Recreational Rivers Program 6 NYCRR 666? If Yes: i. Identify the name of the river and its designation: 	∏ Yes Z No
ii. Is the activity consistent with development restrictions contained in 6NYCRR Part 666?	□Yes□No
F. Additional Information Attach any additional information which may be needed to clarify your project. If you have identified any adverse impacts which could be associated with your proposal, please describe those in measures which you propose to avoid or minimize them.	npacts plus any
G. Verification I certify that the information provided is true to the best of my knowledge. Applicant/Sponsor Name TOHN V. NOSEK, PE Date February 2, 2024 Signature Title PROJECT ENGINEE	L R



No	
No	
Digital mapping data are not available or are incomplete. Refer to EAF Workbook.	
Digital mapping data are not available or are incomplete. Refer to EAF Workbook.	
Digital mapping data are not available or are incomplete. Refer to EAF Workbook.	
Digital mapping data are not available or are incomplete. Refer to EAF Workbook.	
No	

E.3.c. [National Natural Landmark]	³ No
E.3.d [Critical Environmental Area]	Yes
E.3.d [Critical Environmental Area - Name]	Chadwick Lake Reservoir
E.3.d.ii [Critical Environmental Area - Reason]	Development threat to public health
E.3.d.iii [Critical Environmental Area – Date and Agency]	Agency:Newburgh, Town of, Date:5-21-87
E.3.e. [National or State Register of Historic Places or State Eligible Sites]	Digital mapping data are not available or are incomplete. Refer to EAF Workbook.
E.3.f. [Archeological Sites]	No
E.3.i. [Designated River Corridor]	No

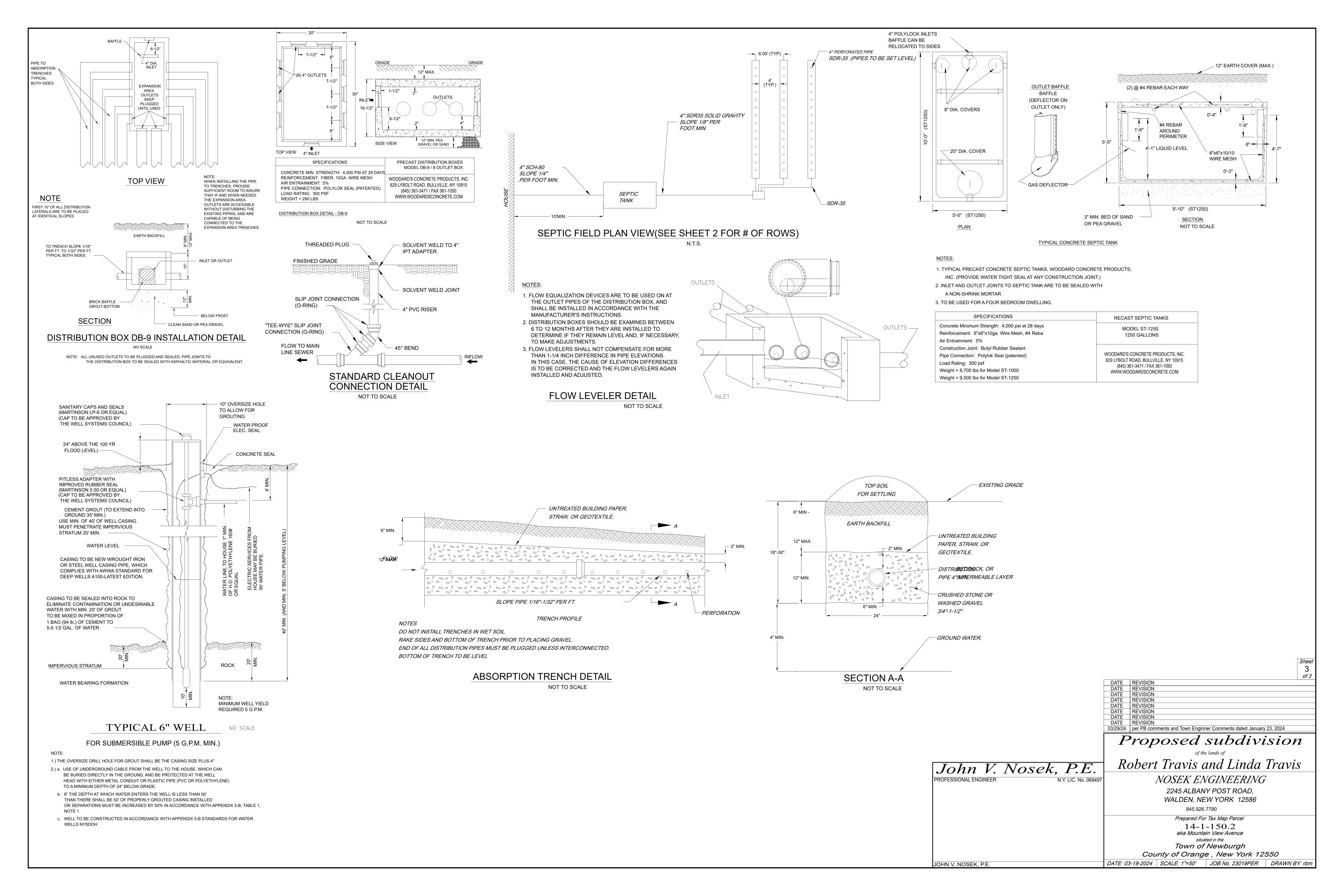


GENERAL SEPTIC SYSTEM NOTES: EROSION CONTROL STANDARD NOTES 1. THERE WILL BE NO REGRADING OR COMPACTING IN THE AREA OF THE PROPOSED TILE FIELD. HEAVY EQUIPMENT SHALL BE KEPT OFF THE AREA OF THE TILE FIELD EXCEPT FOR THE ACTUAL 1. EXCAVATION, FILLING, GRADING AND STRIPPING SHALL BE PERMITTED CONSTRUCTION OF THE FIELD. THERE SHALL BE NO UNNECESSARY MOVEMENT OF CONSTRUCTION TO BE UNDERTAKEN ONLY IN SUCH LOCATIONS AND IN SUCH A MATTER EQUIPMENT IN THE TILE FIELD AREA BEFORE, DURING OR AFTER CONSTRUCTION. AS TO MINIMIZE THE POTENTIAL OF EROSION AND SEDIMENT AND THE THREAT TO THE HEALTH. SAFETY AND WELFARE OF NEIGHBORING 2. SANITARY FACILITIES ARE NOT TO BE RELOCATED OR REDESIGNED WITHOUT REVIEW BY THE PROPERTY OWNERS AND THE GENERAL PUBLIC. COUNTY HEALTH DEPARTMENT. 2. SITE PREPARATION AND CONSTRUCTION SHALL BE FITTED TO THE found iron 3. CELLAR, ROOF AND FOOTING DRAINS SHALL NOT BE DISCHARGED INTO THE SEPTIC SYSTEM OR IN VEGETATION, TOPOGRAPHY AND OTHER NATURAL FEATURES OF THE rod at corner THE VICINITY OF THE TILE FIELD. SITE AND SHALL PRESERVE AS MANY OF THESE FEATURES AS FEASIBLE. 4. CONSTRUCTION OF THE SANITARY FACILITIES SHALL BE PERFORMED UNDER THE GUIDANCE OF A 3. THE CONTROL OF EROSION AND SEDIMENT SHALL BE A CONTINUOUS rod at corner PROFESSIONAL ENGINEER LICENSED TO PRACTICE IN NEW YORK STATE. CERTIFICATION THAT THE PROCESS UNDERTAKEN AS NECESSARY PRIOR TO, DURING AND AFTER INSTALLATION WAS MADE IN ACCORDANCE WITH APPROVED PLANS WILL BE MADE TO THE THE SITE PREPARATION AND CONSTRUCTION. LOCAL CODE ENFORCEMENT OFFICER. THE CERTIFICATION SHALL INCLUDE THAT THE SEPTIC TANK the lands now or formerly of 4. THE SMALLEST PRACTICAL AREA OF LAND SHALL BE EXPOSED BY SITE JOINTS HAVE BEEN SEALED AND TESTED FOR WATER TIGHTNESS AND THAT THE TANK WAS Lauren Golde PREPARATION AT ANY GIVEN TIME. INSTALLED IN ACCORDANCE WITH APPENDIX 75-A 5. THE EXPOSURE OF AREAS BY SITE PREPARATION SHALL BE KEPT TO Liber 13474 at Page 1681 5. NO SWIMMING POOLS, DRIVEWAYS OR OTHER STRUCTURES THAT MAY COMPACT THE GROUND THE SHORTEST PRACTICAL PERIOD OF TIME PRIOR TO THE Tax ID #: 14-1-149 SHALL BE PLACED OVER ANY PORTION OF THE TILE FIELD. CONSTRUCTION OF STRUCTURES OR IMPROVEMENTS OR THE RESTORATION OF THE EXPOSED AREAS TO AN ATTRACTIVE NATURAL 6. TOILETS OR SINKS IN THE BASEMENT MAY REQUIRE SPECIAL DESIGN AND APPROVAL CONDITION. 6. MULCHING OR TEMPORARY VEGETATION SUITABLE TO THE SITE SHALL 7. THE SEPTIC TANK SHALL BE A 1,250 GALLON CONCRETE TANK AS SHOWN ON PLANS, BY WOODARDS BE USED WHERE NECESSARY TO PROTECT AREAS EXPOSED BY SITE CONCRETE PRODUCTS, BULLVILLE, NEW YORK OR AN APPROVED EQUAL. A CERTIFICATION SHALL PREPARATION. AND PERMANENT VEGETATION WHICH IS WELL ADAPTED BE INCLUDED THAT THE SEPTIC TANK JOINTS HAVE BEEN SEALED AND TESTED FOR WATER TIGHTNESS AND THAT THE TANK WAS INSTALLED IN ACCORDANCE WITH APPENDIX 75-A. TO THE SITE SHALL BE INSTALLED AS SOON AS PRACTICAL. 7. WHERE SLOPES ARE TO BE REVEGETATED IN AREAS EXPOSED BY SITE 8. ANY CHANGE IN DIRECTION OF SOLID TILE SEWAGE PIPE WILL REQUIRE A CLEANOUT. property line existing PREPARATION, THE SLOPES SHALL NOT BE OF SUCH STEEPNESS THAT VEGETATION CANNOT BE READILY ESTABLISHED OR THAT PROBLEMS OF 9. THE SEWAGE DISPOSAL SYSTEM HAS NOT BEEN DESIGNED TO ACCOMMODATE GARBAGE EROSION OR SEDIMENT MAY RESULT. GRINDERS, JACUZZI TYPE TUB OVER 100 GALLONS OR WATER SOFTENERS. AS SUCH, THESE ITEMS 8. SITE PREPARATION AND CONSTRUCTION SHALL NOT ADVERSELY SHOULD NOT BE INSTALLED UNLESS THE SEWAGE DISPOSAL SYSTEM IS REDESIGNED TO ACCOUNT property line adjoining rod at corner AFFECT THE FREE FLOW OF WATER BY ENCROACHING ON. BLOCKING OR RESTRICTING WATERCOURSES. 10. THE TOWN BUILDING DEPARTMENT MUST BE CONTACTED 48 HOURS PRIOR TO THE BEGINNING OF stonewalls 9. ALL FILL MATERIAL SHALL BE COMPOSITION SUITABLE FOR THE ANY CONSTRUCTION TO SCHEDULE A REVIEW OF THE INSTALLATION. ULTIMATE USE OF THE FILL, FREE OF RUBBISH AND CAREFULLY contours existing 11. CONTRACTOR TO VERIFY EXISTING CONDITIONS AND ELEVATIONS BEFORE SUBMITTING BID. RESTRICTED IN ITS CONTENT OF BRUSH. STUMPS, TREE DEBRIS, ROCKS, FROZEN MATERIAL AND SOFT OR EASILY COMPRESSIBLE MATERIAL. 12. CONTRACTOR SHALL VERIFY INVERTS OF ALL NEW UNITS INSTALLED BY THIS CONTRACT. building setbacks 10. FILL MATERIAL SHALL BE COMPACTED SUFFICIENTLY TO PREVENT CONTRACTOR SHALL SUBMIT SHOP DRAWINGS TO ENGINEER SHOWING INVERT ELEVATIONS PROBLEMS OF EROSION, AND WHERE THE MATERIAL IS TO SUPPORT drive PRIOR TO STARTING CONSTRUCTION. existing private road ROW the lands now or formerly of STRUCTURES, IT SHALL BE COMPACTED TO A MINIMUM OF NINETY 13. ALL PLUMBING SHALL CONFORM TO THE NEW YORK STATE PLUMBING CODE. LATEST EDITION. Eugene A. Reich Jr. and PERCENT (90%) OF STANDARD PROCTOR WITH PROPER MOISTURE Soil type CONTROL Nova Isabelle Landaeus Skinnar 14. ANY MODIFICATIONS OR ADDITIONS TO THIS DESIGN MUST RECEIVE APPROVAL BY THE COUNTY 35 MPH 11. ALL TOPSOIL WHICH IS EXCAVATED FROM A SITE SHALL BE Liber 13943 at Page 1093 HEALTH DEPARTMENT AND THE DESIGN ENGINEER PRIOR TO EXECUTION BY CONTRACTOR. STOCKPILED AND USED FOR THE RESTORATION OF THE SITE, AND SUCH Silt fence Lot 1 aso F.M. 10114 15. ALL JOINTS BETWEEN PIPING AND SEPTIC SYSTEM COMPONENTS (ie. SEPTIC TANK, & DISTRIBUTION STOCKPILES, WHERE NECESSARY, SHALL BE SEEDED OR OTHERWISE found conc. Tax ID #: 14-1-151 BOXES) SHALL BE SEALED WATERTIGHT WITH NONSHRINK GROUT. TREATED TO MINIMIZE THE EFFECTS OF EROSION. monument --North 8 mail boxes 12. PRIOR TO, DURING AND AFTER SITE PREPARATION AND S 11°44'21" W 16. EXISTING WELLS AND SEWAGE DISPOSAL SYSTEMS SHOWN ARE NOT PART OF THIS APPROVAL. CONSTRUCTION, AN INTEGRATED DRAINAGE SYSTEM SHALL BE Basis of Bearings 43.01' from PROVIDED WHICH AT ALL TIMES MINIMIZES EROSION, SEDIMENT, 17. BACKFILL INTO ANY TRENCH SHALL NOT HAVE ANY DIMENSION EXCEEDING 4 INCHES. FILL TO BE NYSPCE - NAD83 HAZARDS OF SLOPE INSTABILITY AND ADVERSE EFFECT ON NEIGHBORING ACCEPTABLE BY THE ENGINEER. PROPERTY OWNERS. 18. SEWAGE DISPOSAL SYSTEM SHALL ONLY RECEIVE SANITARY WASTES. 13. THE NATURAL DRAINAGE SYSTEM SHALL GENERALLY BE PRESERVED IN PREFERENCE TO MODIFICATIONS OF THIS SYSTEM, EXCEPTING WHERE 19. PRIOR TO CERTIFICATE OF OCCUPANCY, A LETTER AND A AS-BUILT PLAN MUST BE SUBMITTED SUCH MODIFICATIONS ARE NECESSARY TO REDUCE LEVELS OF EROSION TO THE TOWN BY A N.Y.S. LICENSED PROFESSIONAL ENGINEER CERTIFYING THAT THE AND SEDIMENT AND ADVERSE EFFECTS ON NEIGHBORING PROPERTY SEWERAGE DISPOSAL SYSTAM IS INSTALLED IN ACCORDANCE WITH THESE PLANS. 20. UTILIZATION OF THE EXPANSION AREA REQUIRES A NEW DESIGN BY A NEW YORK STATE 14. ALL DRAINAGE SYSTEMS SHALL BE DESIGNED TO HANDLE LICENSED PROFESSIONAL ENGINEER AND THE PERMISSION OF THE ORANGE COUNTY HEALTH ADEQUATELY ANTICIPATED FLOWS, BOTH WITHIN THE SITE AND FROM stone wall runs stabilized THE ENTIRE UPSTREAM DRAINAGE BASIN. generally along onstruction -28.479.0sf(0.65ac) 21. IF DURING CONSTRUCTION EXISTING FOOTING DRAINS TO REMAIN ARE EXPOSED, THESE DRAINS 15. SUFFICIENT GRADES AND DRAINAGE FACILITIES SHALL BE PROVIDED entrance property line SHALL BE RE-ROUTED TO ENSURE THAT THEY ARE NOT DISCHARGING INTO THE SEPTIC SYSTEM OR TO PREVENT THE PONDING OF WATER, UNLESS SUCH PONDING IS INTO THE VICINITY OF THE TILE FIELD. PROPOSED WITHIN SITE PLANS. IN WHICH EVENT THERE SHALL BE 22. MINIMUM DISTANCE FROM ANY WELL TO ANY SEPTIC SYSTEM AT A HIGHER ELEVATION SHALL BE 200 SUFFICIENT WATER FLOW TO MAINTAIN PROPOSED WATER LEVELS AND driveway. FT. NO KNOWN WELLS EXIST WITHIN 200 FT. OF S.D.S. NOT SHOWN ON PLAN. TO AVOID STAGNATION. 16. THERE SHALL BE PROVIDED WHERE NECESSARY TO MINIMIZE 23. THE MINIMUM DISTANCE FROM ANY SEPTIC SYSTEM TO ANY PRIVATE WELL IS 100 FT. WHEN THE EROSION AND SEDIMENT SUCH MEASURES AS BENCHES, BERMS, WELL IS AT A HIGHER ELEVATION. TERRACES. DIVERSIONS AND SEDIMENT. DEBRIS AND RETENTION BASINS. 24. MINIMUM DISTANCE FROM SEPTIC SYSTEM TO ANY PUBLIC WELL SHALL BE 200 FT. 17. DRAINAGE SYSTEMS, PLANTINGS AND OTHER EROSION OR SEDIMENT CONTROL DEVICES SHALL BE MAINTAINED AS FREQUENTLY AS 25 THE FIRST 10' OF ALL OUTLET PIPES FROM THE DISTRIBUTION BOX MUST HAVE THE SAME INVERT NECESSARY TO PROVIDE ADEQUATE PROTECTION AGAINST EROSION AND AND THE SAME EXITING SLOPE. SPEED LEVELERS SHALL BE USED IN EACH LATERAL TO ENSURE ALL SEDIMENT AND TO ENSURE THAT THE FREE FLOW OF WATER IS NOT INVERTS ARE THE SAME WITHIN THE DISTRIBUTION BOX. OBSTRUCTED BY THE ACCUMULATION OF SILT, DEBRIS OR OTHER MATERIAL OR BY STRUCTURAL DAMAGE. 26. THE TOPS OF THE SEPTIC TANK AND THE DISTRIBUTION BOX SHALL BE NO MORE THEN 12" BELOW THE FINISHED GRADE WHEN ALL WORK IS COMPLETE. ORIGINAL GRADE SHALL BE MODIFIED ACCORDINGLY TO PROVIDE 12" OF COVER AT ALL INVERT ELEVATIONS. 27. ALL OUTLET PIPES FROM DISTRIBUTOR BOX MUST HAVE THE SAME INVERT "USING FLOW the lands now or formerly of LEVELERS" AND THE SAME EXISTING SLOPE FOR AT LEAST THE FIRST 10 FEET within lot 1 Marco Cabral and 50% septic Genesis Fonseca SYMBOL WOVEN WIRE FENCE Lot #2(remaing lands) PAVEMENT -W/ MAX. 6" MESH Lot 2 aso F.M. 8564 8.54 Ac. SPACING) Tax ID #: 14-2-3 ∠ MOUNTABLE BERM FILTER ____ (OPTIONAL) 36" MIN. LENGTH FENCE PROFILE_ POSTS DRIVEN MIN. 16 INTO GROUND HEIGHT OF FILTER **EXISTING** #*Î47488* = 16! MIN GROUND **DEEP SOIL TEST** PAVEMENT utility line PERSPECTIVE VIEW SYMBOL PLAN VIEW WOVEN WIRE FENCE (MIN. 14 the lands now or formerly of 1/2 GAUGE W/ MAX. 6" MESH √reai August. 18, 2023 August. 18, 2023 John Chivattoni CONSTRUCTION SPECIFICATIONS SPACING) WITH FILTER CLOTH Liber 5533 at Page 34 0-6" TOPSOIL 0-4" TOPSOIL Lot 1 aso F.M. 8564 I. STONE SIZE - USE 2" STONE, OR RECLAIMED OR RECYCLED CONCRETE EQUIVALENT. Tax ID #: 14-2-4 2. LENGTH - NOT LESS THAN 50 FEET (EXCEPT ON A SINGLE RESIDENCE LOT WHERE COMPACTED SOIL A 30 FOOT MINIMUM LENGTH WOULD APPLY). EMBED FILTER CLOTH *Lane(private road)* 3. THICKNESS - NOT LESS THAN SIX (6) INCHES. 50 R.O.W **BROWN SILT LOAM** A MIN. OF 6" IN GROUND. per FM 8564 ound iron 4. WIDTH - TWELVE (12) FOOT MINIMUM, BUT NOT LESS THAN THE FULL WIDTH AT SECTION VIEW 50.0' POINTS WHERE INGRESS OR EGRESS OCCURS. TWENTY-FOUR (24) FOOT IF SINGLE pipe at CONSTRUCTION SPECIFICATIONS ENTRANCE TO SITE corner SILT LOAM with #152917 5. FILTER CLOTH - WILL BE PLACED OVER THE ENTIRE AREA PRIOR TO PLACING GRAVEL OF STONE. 1. WOVEN WIRE FENCE TO BE FASTENED SECURELY TO FENCE POSTS WITH WIRE TIES **BROWN SILT LOAM** OR STAPLES. POSTS SHALL BE STEEL EITHER "T" OR "U" TYPE OR HARDWOOD. 6. SURFACE WATER - ALL SURFACE WATER FLOWING OR DIVERTED TOWARD CON-WITH LARGE STRUCTION ENTRANCES SHALL BE PIPED ACROSS THE ENTRANCE. IF PIPING IS FILTER CLOTH TO BE TO BE FASTENED SECURELY TO WOVEN WIRE IMPRACTICAL, A MOUNTABLE BERM WITH 5:1 SLOPES WILL BE PERMITTED. STONE found iron rod FENCE WITH TIES SPACED EVERY 24" AT TOP AND MID SECTION. S 67°47′55" E 7. MAINTENANCE - THE ENTRANCE SHALL BE MAINTAINED IN A CONDITION WHICH WILL FENCE SHALL BE WOVEN WIRE, 12 1/2 GAUGE, 6" MAXIMUM MESH OPENING. PREVENT TRACKING OR FLOWING OF SEDIMENT ONTO PUBLIC RIGHTS-OF-WAY, ALL 5.73' from corner the lands now or formerly of 3. WHEN TWO SECTIONS OF FILTER CLOTH ADJOIN EACH OTHER THEY SHALL BE OVER-SEDIMENT SPILLED, DROPPED, WASHED OR TRACTED ONTO PUBLIC RIGHTS-OF-WAY Robert C. Travis and the lands now or formerly of MUST BE REMOVED IMMEDIATELY LAPPED BY SIX INCHES AND FOLDED. FILTER CLOTH SHALL BE EITHER FILTER X, SILT LOAM, the lands now or formerly of Linda Travis Frank Perugino and MIRAFI 100X, STABILINKA T140N, OR APPROVED EQUIVALENT. GRAVEL AND 8. WHEN WASHING IS REQUIRED, IT SHALL BE DONE ON A AREA STABILIZED WITH Linda Baronowski and Liber 13520 at Page 1633 Jennifer Perugino STONE AND WHICH DRAINS INTO AN APPROVED SEDIMENT TRAPPING DEVICE. LARGE STONES 4. PREFABRICATED UNITS SHALL BE GEOFAB, ENVIROFENCE, OR APPROVED EQUIVALENT. Beth Anne Bockenhauer Lot 1 aso F.M. 51-01 Liber 5514 at Page 127 9. PERIODIC INSPECTION AND NEEDED MAINTENANCE SHALL BE PROVIDED AFTER EACH Liber 14188 at Page 1201 Tax ID #: 14-2-9.1 5. MAINTENANCE SHALL BE PERFORMED AS NEEDED AND MATERIAL REMOVED WHEN Lot 2 aso F.M. 51-01 GROUNDWATER @ 6 "BULGES" DEVELOP IN THE SILT FENCE. Lot 2 aso F.M. 8284 NO GROUNDWATER Tax ID #: 14-2-9.2 NO BEDROCK NO BEDROCK Tax ID #: 14-2-10 U.S. DEPARTMENT OF AGRICULTURE STABILIZED U.S. DEPARTMENT OF AGRICULTURE NATURAL RESOURCES CONSERVATION SERVICE CONSTRUCTION NATURAL RESOURCES CONSERVATION SERVICE NEW YORK STATE DEPARTMENT OF ENVIRONMENTAL CONSERVATION SILT FENCE NEW YORK STATE DEPARTMENT OF ENVIRONMENTAL CONSERVATION NEW YORK STATE SOIL & WATER CONSERVATION COMMITTEE ENTRANCE NEW YORK STATE SOIL & WATER CONSERVATION COMMITTEE SEWAGE DISPOSAL DESIGN CRITERIA Proposed subdivision DESIGN MINIMUM TRENCH LENGTH STABILIZED DEPTH OF 4 BEDROOM HOUSE PERC NO. DATE PERC RATE PERC RATE PERC HOLE GRAPHIC SCALE: 1" = 50' PROVIDED RESERVE AREA Robert Travis and Linda Travis PT1 08/18/23 27 MIN 420 I F 420 I F PT2 22 MIN 11/21/23 24" 21-30 MINUTES (7 LINES AT 60 L.F.) (7 LINES AT 60 L.F.) NOSEK ENGINEERING N.Y. LIC. No. 069497 ROFESSIONAL ENGINEER THE PERCOLATION TESTS WERE PERFORMED BY STOPWATCH. THE DAILY FLOW = 4 BEDROOMS @ 110 GPD EACH = 440 GPD RESERVE IS TO BE THE SAME DESIGN AS THE PRIMARY SYSTEM 2245 ALBANY POST ROAD, WALDEN, NEW YORK 12586 845.926.7790 Prepared For Tax Map Parcel REVISION 14-1-150.2 DATE DATE DATE DATE REVISION aka Mountain View Avenue REVISION situated in the REVISION Town of Newburgh REVISION DATE REVISION County of Orange , New York 12550 REVISION

03/29/2024 per PB comments and Town Enginner Comments dated January 23, 2024

JOHN V. NOSEK, P.E

DATE: 03-19-2024 | SCALE: 1"=50' | JOB No. 23019PER | DRAWN BY: rbm



GENERAL SEPTIC SYSTEM NOTES: EROSION CONTROL STANDARD NOTES 1. THERE WILL BE NO REGRADING OR COMPACTING IN THE AREA OF THE PROPOSED TILE FIELD. HEAVY EQUIPMENT SHALL BE KEPT OFF THE AREA OF THE TILE FIELD EXCEPT FOR THE ACTUAL 1. EXCAVATION, FILLING, GRADING AND STRIPPING SHALL BE PERMITTED CONSTRUCTION OF THE FIELD. THERE SHALL BE NO UNNECESSARY MOVEMENT OF CONSTRUCTION TO BE UNDERTAKEN ONLY IN SUCH LOCATIONS AND IN SUCH A MATTER EQUIPMENT IN THE TILE FIELD AREA BEFORE, DURING OR AFTER CONSTRUCTION. AS TO MINIMIZE THE POTENTIAL OF EROSION AND SEDIMENT AND THE THREAT TO THE HEALTH. SAFETY AND WELFARE OF NEIGHBORING 2. SANITARY FACILITIES ARE NOT TO BE RELOCATED OR REDESIGNED WITHOUT REVIEW BY THE PROPERTY OWNERS AND THE GENERAL PUBLIC. COUNTY HEALTH DEPARTMENT. 2. SITE PREPARATION AND CONSTRUCTION SHALL BE FITTED TO THE found iron 3. CELLAR, ROOF AND FOOTING DRAINS SHALL NOT BE DISCHARGED INTO THE SEPTIC SYSTEM OR IN VEGETATION, TOPOGRAPHY AND OTHER NATURAL FEATURES OF THE rod at corner THE VICINITY OF THE TILE FIELD. SITE AND SHALL PRESERVE AS MANY OF THESE FEATURES AS FEASIBLE. 4. CONSTRUCTION OF THE SANITARY FACILITIES SHALL BE PERFORMED UNDER THE GUIDANCE OF A 3. THE CONTROL OF EROSION AND SEDIMENT SHALL BE A CONTINUOUS rod at corner PROFESSIONAL ENGINEER LICENSED TO PRACTICE IN NEW YORK STATE. CERTIFICATION THAT THE PROCESS UNDERTAKEN AS NECESSARY PRIOR TO, DURING AND AFTER INSTALLATION WAS MADE IN ACCORDANCE WITH APPROVED PLANS WILL BE MADE TO THE THE SITE PREPARATION AND CONSTRUCTION. LOCAL CODE ENFORCEMENT OFFICER. THE CERTIFICATION SHALL INCLUDE THAT THE SEPTIC TANK the lands now or formerly of 4. THE SMALLEST PRACTICAL AREA OF LAND SHALL BE EXPOSED BY SITE JOINTS HAVE BEEN SEALED AND TESTED FOR WATER TIGHTNESS AND THAT THE TANK WAS Lauren Golde PREPARATION AT ANY GIVEN TIME. INSTALLED IN ACCORDANCE WITH APPENDIX 75-A 5. THE EXPOSURE OF AREAS BY SITE PREPARATION SHALL BE KEPT TO Liber 13474 at Page 1681 5. NO SWIMMING POOLS, DRIVEWAYS OR OTHER STRUCTURES THAT MAY COMPACT THE GROUND THE SHORTEST PRACTICAL PERIOD OF TIME PRIOR TO THE Tax ID #: 14-1-149 SHALL BE PLACED OVER ANY PORTION OF THE TILE FIELD. CONSTRUCTION OF STRUCTURES OR IMPROVEMENTS OR THE RESTORATION OF THE EXPOSED AREAS TO AN ATTRACTIVE NATURAL 6. TOILETS OR SINKS IN THE BASEMENT MAY REQUIRE SPECIAL DESIGN AND APPROVAL CONDITION. 6. MULCHING OR TEMPORARY VEGETATION SUITABLE TO THE SITE SHALL 7. THE SEPTIC TANK SHALL BE A 1,250 GALLON CONCRETE TANK AS SHOWN ON PLANS, BY WOODARDS BE USED WHERE NECESSARY TO PROTECT AREAS EXPOSED BY SITE CONCRETE PRODUCTS, BULLVILLE, NEW YORK OR AN APPROVED EQUAL. A CERTIFICATION SHALL PREPARATION. AND PERMANENT VEGETATION WHICH IS WELL ADAPTED BE INCLUDED THAT THE SEPTIC TANK JOINTS HAVE BEEN SEALED AND TESTED FOR WATER TIGHTNESS AND THAT THE TANK WAS INSTALLED IN ACCORDANCE WITH APPENDIX 75-A. TO THE SITE SHALL BE INSTALLED AS SOON AS PRACTICAL. 7. WHERE SLOPES ARE TO BE REVEGETATED IN AREAS EXPOSED BY SITE 8. ANY CHANGE IN DIRECTION OF SOLID TILE SEWAGE PIPE WILL REQUIRE A CLEANOUT. property line existing PREPARATION, THE SLOPES SHALL NOT BE OF SUCH STEEPNESS THAT VEGETATION CANNOT BE READILY ESTABLISHED OR THAT PROBLEMS OF 9. THE SEWAGE DISPOSAL SYSTEM HAS NOT BEEN DESIGNED TO ACCOMMODATE GARBAGE EROSION OR SEDIMENT MAY RESULT. GRINDERS, JACUZZI TYPE TUB OVER 100 GALLONS OR WATER SOFTENERS. AS SUCH, THESE ITEMS 8. SITE PREPARATION AND CONSTRUCTION SHALL NOT ADVERSELY SHOULD NOT BE INSTALLED UNLESS THE SEWAGE DISPOSAL SYSTEM IS REDESIGNED TO ACCOUNT property line adjoining rod at corner AFFECT THE FREE FLOW OF WATER BY ENCROACHING ON. BLOCKING OR RESTRICTING WATERCOURSES. 10. THE TOWN BUILDING DEPARTMENT MUST BE CONTACTED 48 HOURS PRIOR TO THE BEGINNING OF stonewalls 9. ALL FILL MATERIAL SHALL BE COMPOSITION SUITABLE FOR THE ANY CONSTRUCTION TO SCHEDULE A REVIEW OF THE INSTALLATION. ULTIMATE USE OF THE FILL, FREE OF RUBBISH AND CAREFULLY contours existing 11. CONTRACTOR TO VERIFY EXISTING CONDITIONS AND ELEVATIONS BEFORE SUBMITTING BID. RESTRICTED IN ITS CONTENT OF BRUSH. STUMPS, TREE DEBRIS, ROCKS, FROZEN MATERIAL AND SOFT OR EASILY COMPRESSIBLE MATERIAL. 12. CONTRACTOR SHALL VERIFY INVERTS OF ALL NEW UNITS INSTALLED BY THIS CONTRACT. building setbacks 10. FILL MATERIAL SHALL BE COMPACTED SUFFICIENTLY TO PREVENT CONTRACTOR SHALL SUBMIT SHOP DRAWINGS TO ENGINEER SHOWING INVERT ELEVATIONS PROBLEMS OF EROSION, AND WHERE THE MATERIAL IS TO SUPPORT drive PRIOR TO STARTING CONSTRUCTION. existing private road ROW the lands now or formerly of STRUCTURES, IT SHALL BE COMPACTED TO A MINIMUM OF NINETY 13. ALL PLUMBING SHALL CONFORM TO THE NEW YORK STATE PLUMBING CODE. LATEST EDITION. Eugene A. Reich Jr. and PERCENT (90%) OF STANDARD PROCTOR WITH PROPER MOISTURE Soil type CONTROL Nova Isabelle Landaeus Skinnar 14. ANY MODIFICATIONS OR ADDITIONS TO THIS DESIGN MUST RECEIVE APPROVAL BY THE COUNTY 35 MPH 11. ALL TOPSOIL WHICH IS EXCAVATED FROM A SITE SHALL BE Liber 13943 at Page 1093 HEALTH DEPARTMENT AND THE DESIGN ENGINEER PRIOR TO EXECUTION BY CONTRACTOR. STOCKPILED AND USED FOR THE RESTORATION OF THE SITE, AND SUCH Silt fence Lot 1 aso F.M. 10114 15. ALL JOINTS BETWEEN PIPING AND SEPTIC SYSTEM COMPONENTS (ie. SEPTIC TANK, & DISTRIBUTION STOCKPILES, WHERE NECESSARY, SHALL BE SEEDED OR OTHERWISE found conc. Tax ID #: 14-1-151 BOXES) SHALL BE SEALED WATERTIGHT WITH NONSHRINK GROUT. TREATED TO MINIMIZE THE EFFECTS OF EROSION. monument --North 8 mail boxes 12. PRIOR TO, DURING AND AFTER SITE PREPARATION AND S 11°44'21" W 16. EXISTING WELLS AND SEWAGE DISPOSAL SYSTEMS SHOWN ARE NOT PART OF THIS APPROVAL. CONSTRUCTION, AN INTEGRATED DRAINAGE SYSTEM SHALL BE Basis of Bearings 43.01' from PROVIDED WHICH AT ALL TIMES MINIMIZES EROSION, SEDIMENT, 17. BACKFILL INTO ANY TRENCH SHALL NOT HAVE ANY DIMENSION EXCEEDING 4 INCHES. FILL TO BE NYSPCE - NAD83 HAZARDS OF SLOPE INSTABILITY AND ADVERSE EFFECT ON NEIGHBORING ACCEPTABLE BY THE ENGINEER. PROPERTY OWNERS. 18. SEWAGE DISPOSAL SYSTEM SHALL ONLY RECEIVE SANITARY WASTES. 13. THE NATURAL DRAINAGE SYSTEM SHALL GENERALLY BE PRESERVED IN PREFERENCE TO MODIFICATIONS OF THIS SYSTEM, EXCEPTING WHERE 19. PRIOR TO CERTIFICATE OF OCCUPANCY, A LETTER AND A AS-BUILT PLAN MUST BE SUBMITTED SUCH MODIFICATIONS ARE NECESSARY TO REDUCE LEVELS OF EROSION TO THE TOWN BY A N.Y.S. LICENSED PROFESSIONAL ENGINEER CERTIFYING THAT THE AND SEDIMENT AND ADVERSE EFFECTS ON NEIGHBORING PROPERTY SEWERAGE DISPOSAL SYSTAM IS INSTALLED IN ACCORDANCE WITH THESE PLANS. 20. UTILIZATION OF THE EXPANSION AREA REQUIRES A NEW DESIGN BY A NEW YORK STATE 14. ALL DRAINAGE SYSTEMS SHALL BE DESIGNED TO HANDLE LICENSED PROFESSIONAL ENGINEER AND THE PERMISSION OF THE ORANGE COUNTY HEALTH ADEQUATELY ANTICIPATED FLOWS, BOTH WITHIN THE SITE AND FROM stone wall runs stabilized THE ENTIRE UPSTREAM DRAINAGE BASIN. generally along onstruction -28.479.0sf(0.65ac) 21. IF DURING CONSTRUCTION EXISTING FOOTING DRAINS TO REMAIN ARE EXPOSED, THESE DRAINS 15. SUFFICIENT GRADES AND DRAINAGE FACILITIES SHALL BE PROVIDED entrance property line SHALL BE RE-ROUTED TO ENSURE THAT THEY ARE NOT DISCHARGING INTO THE SEPTIC SYSTEM OR TO PREVENT THE PONDING OF WATER, UNLESS SUCH PONDING IS INTO THE VICINITY OF THE TILE FIELD. PROPOSED WITHIN SITE PLANS. IN WHICH EVENT THERE SHALL BE 22. MINIMUM DISTANCE FROM ANY WELL TO ANY SEPTIC SYSTEM AT A HIGHER ELEVATION SHALL BE 200 SUFFICIENT WATER FLOW TO MAINTAIN PROPOSED WATER LEVELS AND driveway. FT. NO KNOWN WELLS EXIST WITHIN 200 FT. OF S.D.S. NOT SHOWN ON PLAN. TO AVOID STAGNATION. 16. THERE SHALL BE PROVIDED WHERE NECESSARY TO MINIMIZE 23. THE MINIMUM DISTANCE FROM ANY SEPTIC SYSTEM TO ANY PRIVATE WELL IS 100 FT. WHEN THE EROSION AND SEDIMENT SUCH MEASURES AS BENCHES, BERMS, WELL IS AT A HIGHER ELEVATION. TERRACES. DIVERSIONS AND SEDIMENT. DEBRIS AND RETENTION BASINS. 24. MINIMUM DISTANCE FROM SEPTIC SYSTEM TO ANY PUBLIC WELL SHALL BE 200 FT. 17. DRAINAGE SYSTEMS, PLANTINGS AND OTHER EROSION OR SEDIMENT CONTROL DEVICES SHALL BE MAINTAINED AS FREQUENTLY AS 25 THE FIRST 10' OF ALL OUTLET PIPES FROM THE DISTRIBUTION BOX MUST HAVE THE SAME INVERT NECESSARY TO PROVIDE ADEQUATE PROTECTION AGAINST EROSION AND AND THE SAME EXITING SLOPE. SPEED LEVELERS SHALL BE USED IN EACH LATERAL TO ENSURE ALL SEDIMENT AND TO ENSURE THAT THE FREE FLOW OF WATER IS NOT INVERTS ARE THE SAME WITHIN THE DISTRIBUTION BOX. OBSTRUCTED BY THE ACCUMULATION OF SILT, DEBRIS OR OTHER MATERIAL OR BY STRUCTURAL DAMAGE. 26. THE TOPS OF THE SEPTIC TANK AND THE DISTRIBUTION BOX SHALL BE NO MORE THEN 12" BELOW THE FINISHED GRADE WHEN ALL WORK IS COMPLETE. ORIGINAL GRADE SHALL BE MODIFIED ACCORDINGLY TO PROVIDE 12" OF COVER AT ALL INVERT ELEVATIONS. 27. ALL OUTLET PIPES FROM DISTRIBUTOR BOX MUST HAVE THE SAME INVERT "USING FLOW the lands now or formerly of LEVELERS" AND THE SAME EXISTING SLOPE FOR AT LEAST THE FIRST 10 FEET within lot 1 Marco Cabral and 50% septic Genesis Fonseca SYMBOL WOVEN WIRE FENCE Lot #2(remaing lands) PAVEMENT -W/ MAX. 6" MESH Lot 2 aso F.M. 8564 8.54 Ac. SPACING) Tax ID #: 14-2-3 ∠ MOUNTABLE BERM FILTER ____ (OPTIONAL) 36" MIN. LENGTH FENCE PROFILE_ POSTS DRIVEN MIN. 16 INTO GROUND HEIGHT OF FILTER **EXISTING** #*Î47488* = 16! MIN GROUND **DEEP SOIL TEST** PAVEMENT utility line PERSPECTIVE VIEW SYMBOL PLAN VIEW WOVEN WIRE FENCE (MIN. 14 the lands now or formerly of 1/2 GAUGE W/ MAX. 6" MESH √reai August. 18, 2023 August. 18, 2023 John Chivattoni CONSTRUCTION SPECIFICATIONS SPACING) WITH FILTER CLOTH Liber 5533 at Page 34 0-6" TOPSOIL 0-4" TOPSOIL Lot 1 aso F.M. 8564 I. STONE SIZE - USE 2" STONE, OR RECLAIMED OR RECYCLED CONCRETE EQUIVALENT. Tax ID #: 14-2-4 2. LENGTH - NOT LESS THAN 50 FEET (EXCEPT ON A SINGLE RESIDENCE LOT WHERE COMPACTED SOIL A 30 FOOT MINIMUM LENGTH WOULD APPLY). EMBED FILTER CLOTH *Lane(private road)* 3. THICKNESS - NOT LESS THAN SIX (6) INCHES. 50 R.O.W **BROWN SILT LOAM** A MIN. OF 6" IN GROUND. per FM 8564 ound iron 4. WIDTH - TWELVE (12) FOOT MINIMUM, BUT NOT LESS THAN THE FULL WIDTH AT SECTION VIEW 50.0' POINTS WHERE INGRESS OR EGRESS OCCURS. TWENTY-FOUR (24) FOOT IF SINGLE pipe at CONSTRUCTION SPECIFICATIONS ENTRANCE TO SITE corner SILT LOAM with #152917 5. FILTER CLOTH - WILL BE PLACED OVER THE ENTIRE AREA PRIOR TO PLACING GRAVEL OF STONE. 1. WOVEN WIRE FENCE TO BE FASTENED SECURELY TO FENCE POSTS WITH WIRE TIES **BROWN SILT LOAM** OR STAPLES. POSTS SHALL BE STEEL EITHER "T" OR "U" TYPE OR HARDWOOD. 6. SURFACE WATER - ALL SURFACE WATER FLOWING OR DIVERTED TOWARD CON-WITH LARGE STRUCTION ENTRANCES SHALL BE PIPED ACROSS THE ENTRANCE. IF PIPING IS FILTER CLOTH TO BE TO BE FASTENED SECURELY TO WOVEN WIRE IMPRACTICAL, A MOUNTABLE BERM WITH 5:1 SLOPES WILL BE PERMITTED. STONE found iron rod FENCE WITH TIES SPACED EVERY 24" AT TOP AND MID SECTION. S 67°47′55" E 7. MAINTENANCE - THE ENTRANCE SHALL BE MAINTAINED IN A CONDITION WHICH WILL FENCE SHALL BE WOVEN WIRE, 12 1/2 GAUGE, 6" MAXIMUM MESH OPENING. PREVENT TRACKING OR FLOWING OF SEDIMENT ONTO PUBLIC RIGHTS-OF-WAY, ALL 5.73' from corner the lands now or formerly of 3. WHEN TWO SECTIONS OF FILTER CLOTH ADJOIN EACH OTHER THEY SHALL BE OVER-SEDIMENT SPILLED, DROPPED, WASHED OR TRACTED ONTO PUBLIC RIGHTS-OF-WAY Robert C. Travis and the lands now or formerly of MUST BE REMOVED IMMEDIATELY LAPPED BY SIX INCHES AND FOLDED. FILTER CLOTH SHALL BE EITHER FILTER X, SILT LOAM, the lands now or formerly of Linda Travis Frank Perugino and MIRAFI 100X, STABILINKA T140N, OR APPROVED EQUIVALENT. GRAVEL AND 8. WHEN WASHING IS REQUIRED, IT SHALL BE DONE ON A AREA STABILIZED WITH Linda Baronowski and Liber 13520 at Page 1633 Jennifer Perugino STONE AND WHICH DRAINS INTO AN APPROVED SEDIMENT TRAPPING DEVICE. LARGE STONES 4. PREFABRICATED UNITS SHALL BE GEOFAB, ENVIROFENCE, OR APPROVED EQUIVALENT. Beth Anne Bockenhauer Lot 1 aso F.M. 51-01 Liber 5514 at Page 127 9. PERIODIC INSPECTION AND NEEDED MAINTENANCE SHALL BE PROVIDED AFTER EACH Liber 14188 at Page 1201 Tax ID #: 14-2-9.1 5. MAINTENANCE SHALL BE PERFORMED AS NEEDED AND MATERIAL REMOVED WHEN Lot 2 aso F.M. 51-01 GROUNDWATER @ 6 "BULGES" DEVELOP IN THE SILT FENCE. Lot 2 aso F.M. 8284 NO GROUNDWATER Tax ID #: 14-2-9.2 NO BEDROCK NO BEDROCK Tax ID #: 14-2-10 U.S. DEPARTMENT OF AGRICULTURE STABILIZED U.S. DEPARTMENT OF AGRICULTURE NATURAL RESOURCES CONSERVATION SERVICE CONSTRUCTION NATURAL RESOURCES CONSERVATION SERVICE NEW YORK STATE DEPARTMENT OF ENVIRONMENTAL CONSERVATION SILT FENCE NEW YORK STATE DEPARTMENT OF ENVIRONMENTAL CONSERVATION NEW YORK STATE SOIL & WATER CONSERVATION COMMITTEE ENTRANCE NEW YORK STATE SOIL & WATER CONSERVATION COMMITTEE SEWAGE DISPOSAL DESIGN CRITERIA Proposed subdivision DESIGN MINIMUM TRENCH LENGTH STABILIZED DEPTH OF 4 BEDROOM HOUSE PERC NO. DATE PERC RATE PERC RATE PERC HOLE GRAPHIC SCALE: 1" = 50' PROVIDED RESERVE AREA Robert Travis and Linda Travis PT1 08/18/23 27 MIN 420 I F 420 I F PT2 22 MIN 11/21/23 24" 21-30 MINUTES (7 LINES AT 60 L.F.) (7 LINES AT 60 L.F.) NOSEK ENGINEERING N.Y. LIC. No. 069497 ROFESSIONAL ENGINEER THE PERCOLATION TESTS WERE PERFORMED BY STOPWATCH. THE DAILY FLOW = 4 BEDROOMS @ 110 GPD EACH = 440 GPD RESERVE IS TO BE THE SAME DESIGN AS THE PRIMARY SYSTEM 2245 ALBANY POST ROAD, WALDEN, NEW YORK 12586 845.926.7790 Prepared For Tax Map Parcel REVISION 14-1-150.2 DATE DATE DATE DATE REVISION aka Mountain View Avenue REVISION situated in the REVISION Town of Newburgh REVISION DATE REVISION County of Orange , New York 12550 REVISION

03/29/2024 per PB comments and Town Enginner Comments dated January 23, 2024

JOHN V. NOSEK, P.E

DATE: 03-19-2024 | SCALE: 1"=50' | JOB No. 23019PER | DRAWN BY: rbm

