

TOWN OF NEWBURGH PLANNING BOARD TECHNICAL REVIEW COMMENTS

PROJECT NAME: SUBDIVISION LANDS OF RIVERA-38 ROSALINE LANE

PROJECT NO.: 22-24

PROJECT LOCATION: SECTION 111, BLOCK 2, LOT 20 & 21

REVIEW DATE: 8 FEBRUARY 2023
MEETING DATE: 16 FEBRUARY 2023
PROJECT REPRESENTATIVE: DARREN DOCE P.E.

- 1. Plans have been revised to depict an emergency vehicle turn around at the end of the common driveway on Lot #3.
- Common Driveway Access and Maintenance Agreement is required. Dominic Cordisco has determined that future subdivision of the lots being serviced by Roasaline Lane, the private road, are permitted.
- 3. Town Board approval for three lots on the common driveway has been received.
- 4. Compliance with the Town's Tree Preservation Ordinance must be documented.
- 5. A detail for the construction of the common driveway should be added to the plan sheets.

Respectfully submitted,

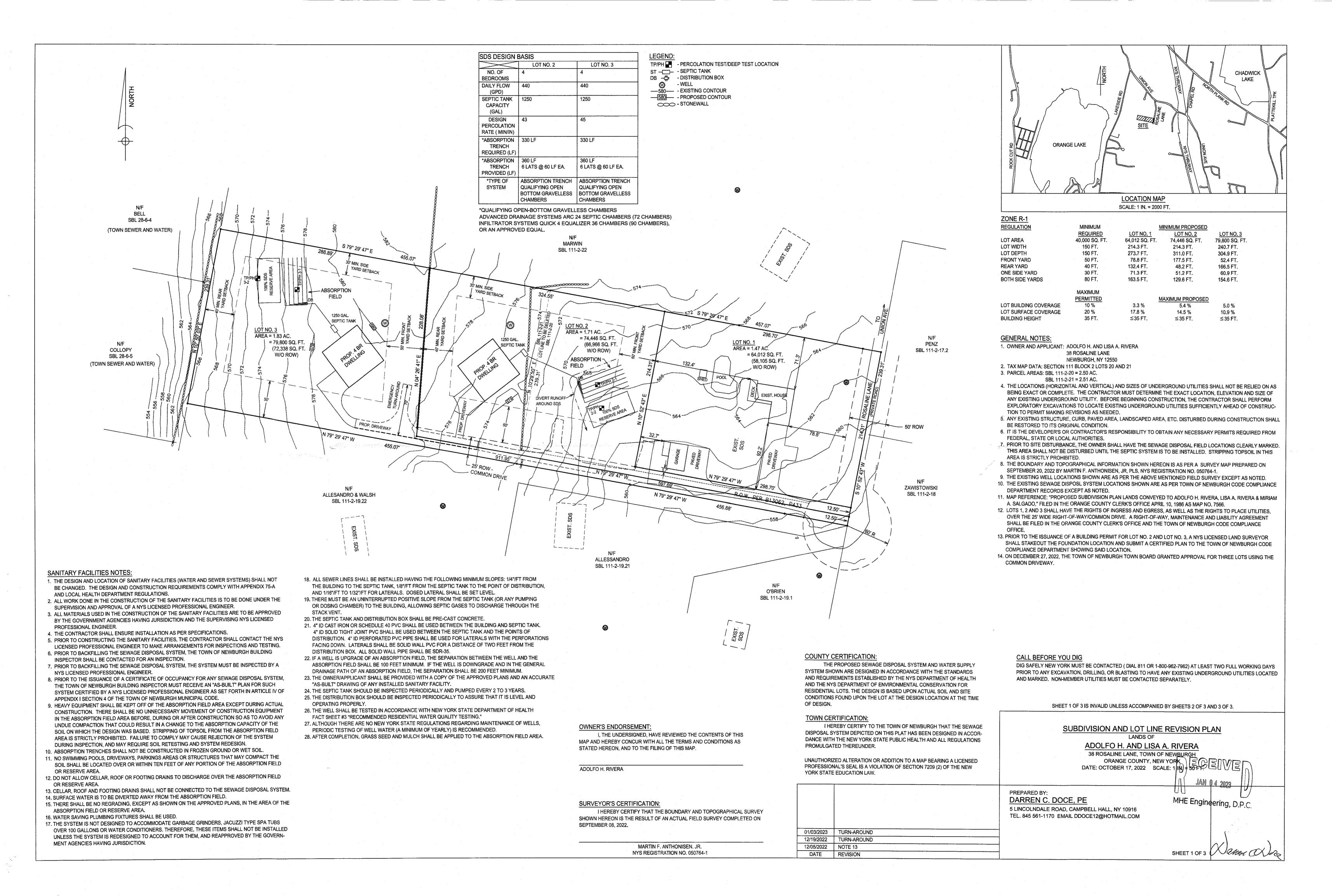
MHE Engineering, D.P.C.

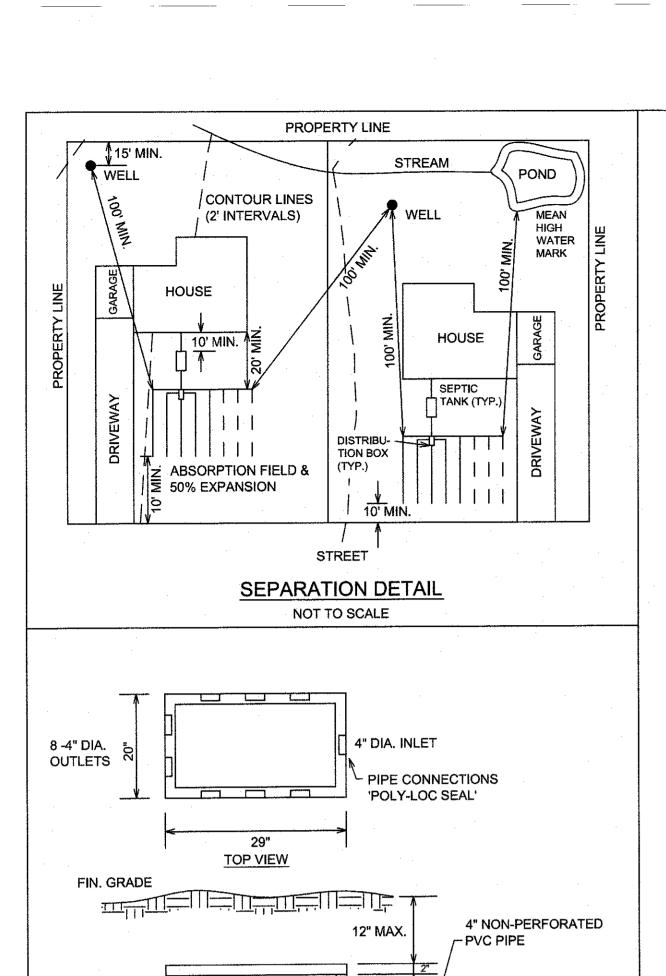
Patrit of Offenes

Patrick J. Hines

Principal

PJH/kbw





DISTRIBUTION BOX DETAIL

SIDE VIEW

I. DISTRIBUTION BOX TO BE PRE-CAST CONCRETE MODEL NO. DB-9 BY WOODARD'S

12" MIN. SAND, PEA GRAVEL OR TRENCH AGGREGATE

- CONTRACTOR TO INSTALL PLASTIC

PRODUCTS MODEL FGD ATTACHED

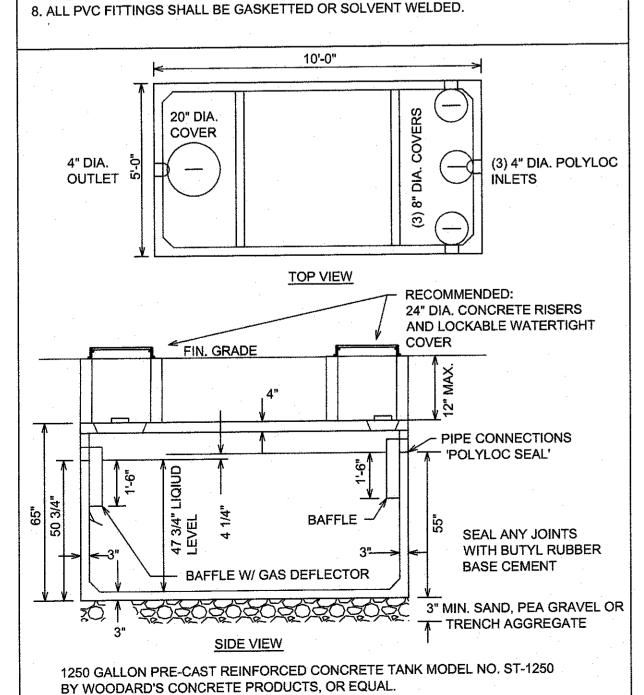
BAFFLE WOODARD'S CONCRETE

TO THE INLET PIPE

CONCRETE PRODUCTS, OR EQUAL.

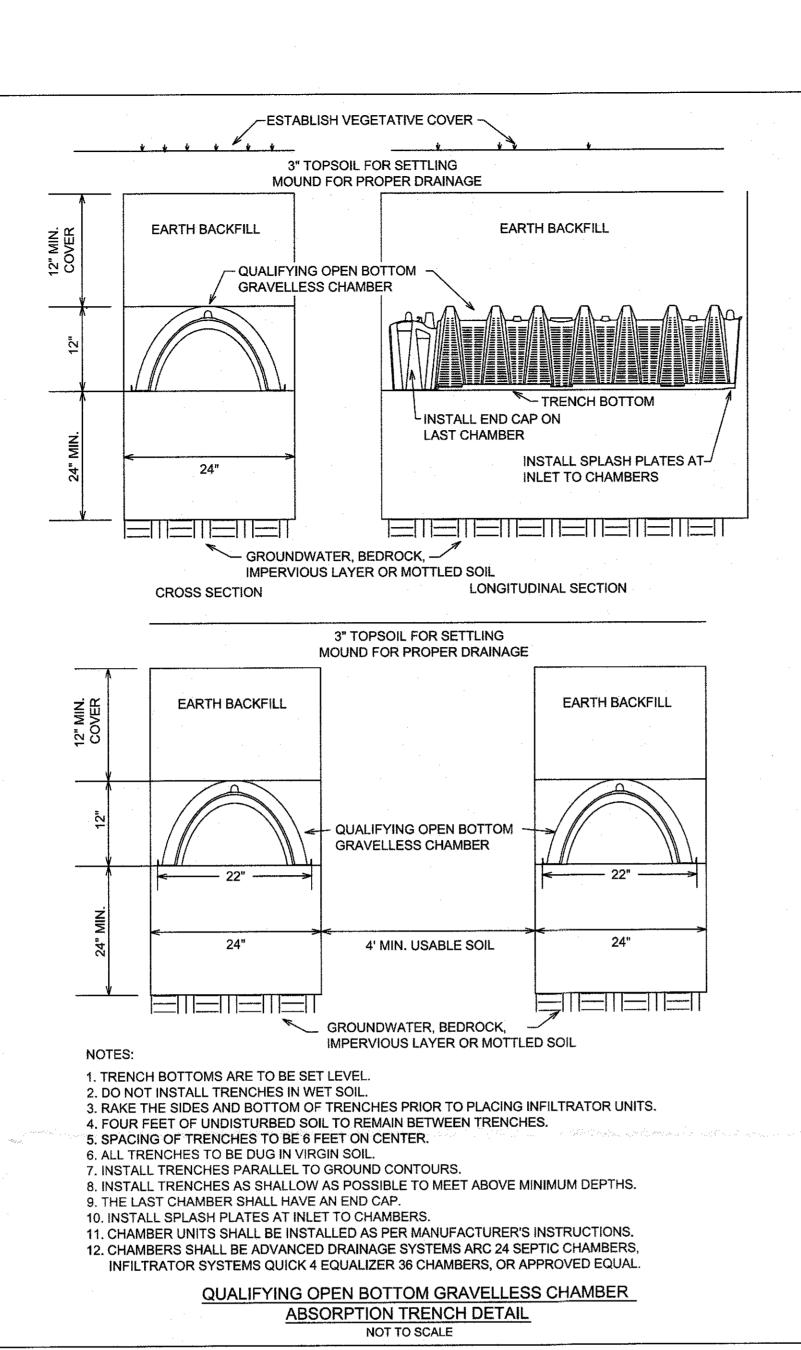
2. A BAFFLE IS TO BE INSTALLED IN THE DISTRIBUTION BOX. THE BAFFLE SHALL BE A PLASTIC BAFFLE MODEL FGD BY WOODARD'S CONCRETE PRODUCTS, OR EQUAL, INSTALLED BY THE CONTRACTOR ON-SITE. 3. ALL OUTLET INVERTS ARE TO BE AT THE SAME ELEVATION. FLOW EQUALIZERS

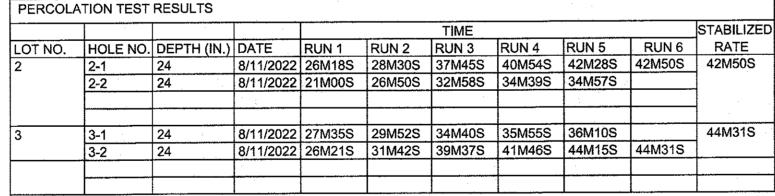
- ARE REQUIRED. 4. THE FIRST 10 FEET OF ALL OUTLET PIPES ARE TO BE SET AT IDENTICAL SLOPES.
- 5. ALL UNUSED OUTLETS ARE TO REMAIN PLUGGED. 6. OUTLETS SHALL BE UTILIZED IN A MANNER THAT WILL ALLOW ACCESS TO THE RESERVE AREA WITHOUT DISTURBING THE EXISTING PIPING. 7. LATERALS SHALL BE SOLID WALL PVC FOR A DISTANCE OF 2 FEET (MIN.) FROM
- THE DISTRIBUTION BOX.



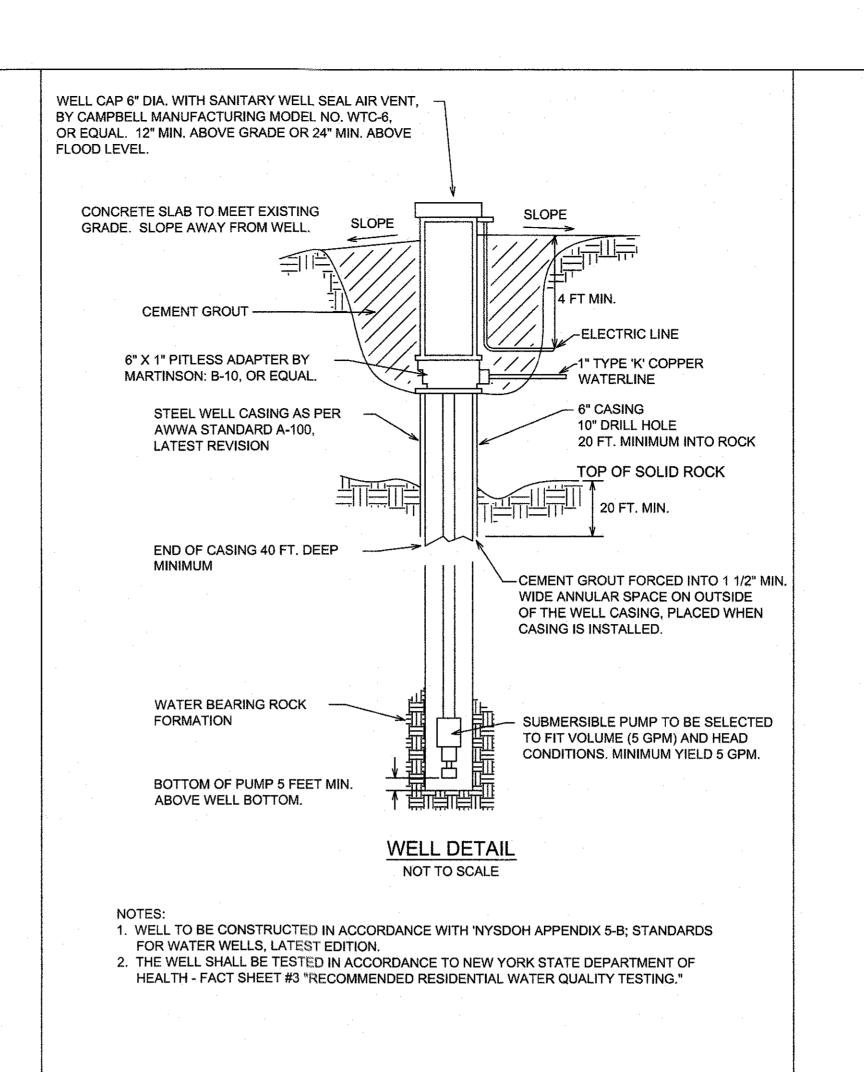
SEPTIC TANK DETAIL

NOT TO SCALE





OT NO.	HOLE NO.	DATE	DESCRIPTION		
2	2-1	8/25/2022	4" TO 16"		
	2-2	8/25/2022	6" TO 18"	TOPSOIL BROWN SILT LOAM TAN SILT LOAM NO GROUNDWATER NO BEDROCK	
3	3-1	8/25/2022		BROWN SILT LOAM	
	3-2	8/25/2022	0" TO 3" 3" TO 12" 12" TO 72"	BROWN SILT LOAM	



PERCOLATION TEST RESULTS

SHEET 2 OF 3 IS INVALID	UNLESS ACCOMPA	ANIED BY SHE	ETS 1 OF	3 AND	3 OF	
•						
 			******			_

ADOLFO H. & LISA A. RIVERA

DETAIL SHEET

38 ROSALINE LANE, TOWN OF NEWBURGH ORANGE COUNTY, NEW YORK DATE: OCTOBER 5, 2022 SCALE: AS SHOWN TAX PARCEL: SECTION 111 BLOCK 2 LOTS 20 & 21

PARED BY: RREN C. DOCE, PE COLNDALE ROAD, CAMPBELL HALL, NY 10916 B45 561-1170 EMAIL: DDOCE12@HOTMAIL.COM

UNAUTHORIZED ALTERATION OR ADDITION TO A MAP BEARING A LICENSED PROFESSIONAL'S SEAL IS A VIOLATION OF SECTION 7209 (2) OF THE NEW YORK STATE EDUCATION LAW.						
			The state of the s			
		•				

DATE REVISION

