

TOWN OF NEWBURGH PLANNING BOARD TECHNICAL REVIEW COMMENTS

PROJECT NAME:FOREST PARK SUBDIVSIONPROJECT NO.:2022-06PROJECT LOCATION:SECTION 1, BLOCK 1, LOT 12/231 FOREST RD.REVIEW DATE:11 MARCH 2022MEETING DATE:17 MARCH 2022PROJECT REPRESENTATIVE:TALCOTT ENGINEERING- CHARLIE BROWN, P.E.

- 1. The Building Department has noted that the front yard setback from the County Highway has not been revised.
- 2. The plan has been revised to contain four (4) lots with proposed Lot 4 becoming a 27.09 acre parcel.
- 3. DEC validation block will be required to be signed.
- 4. Adjoiner's Notices will be sent out to the Applicants representative for mailing now that the lot count has been adjusted based on previous comments.
- 5. The subsurface sanitary sewer disposal system septic design criteria chart on Sheet 2 of 4 identifies three bedroom houses, however the flow rate is for four bedroom houses.
- 6. Deep tests on several of the sanitary sewer disposal systems identify mottling at less than 24 inches in the soil profile. This condition occurs on both Lots 3 & 4. Appendix 75A for shallow absorption trenches identifies site requirements, "these systems are used where there is at least 2 feet but less than 4 feet of usable soil and/or separation to boundary conditions". The Applicants Engineer are requested to evaluate this requirement with regard to the deep test results identified.
- 7. County DPW approval for the driveway access is required.
- 8. The Planning Board should consider circulation for Lead Agency for the project as County DPW and DEC will be involved agencies in the project.

Respectfully submitted,

MHE Engineering, D.P.C.

Patient of Offener

Patrick J. Hines Principal PJH/kbw

NEW YORK OFFICE 33 Airport Center Drive, Suite 202, New Windsor, NY 12553 845-567-3100 | F: 845-567-3232 | mheny@mhepc.com

PENNSYLVANIA OFFICE

111 Wheatfield Drive, Suite 1, Milford, PA 18337 570-296-2765 | F: 570-296-2767 | mhepa@mhepc.com

Talcott Engineering DESIGN, PLLC

1 GARDNERTOWN ROAD ~ NEWBURGH, NY 12550 (845) 569-8400* ~ (fax) (845) 569-4583

March 8, 2022

Town of Newburgh Planning Board 21 Hudson Valley Professional Plaza Newburgh, NY 12550

Attn: John Ewasutyn, Chairman

Re: Resubmission Request Town Project No. 2022-06 Forest Park Subdivision 231 Forest Road SBL: 1-1-12 AR Zone Job No. 20310-KOE

RESUBMISSION REQUEST

Per the March 3 Planning Board Meeting, I have revised the application, EAF and Plans for this project to a four lot subdivision. In addition plan revisions include the following;

1) Reduced the lot count to 4 total.

2) Septic designs are now provided.

3) The 100 year flood plan is now shown per Orange County GIS, to be confirmed by the project surveyor of record.

On your authorization, I will deliver 12 Revised Planning Board Applications, 12 revised sets of plans, and 12 copies of the revised EAF Long Form, along with this resubmission request. I will PDF 1 copy of all materials to Dominic Cordisco and will deliver 1 copy of all materials to Pat Hines.

Respectfully yours,

Charles T. Brown, P.E. – President Talcott Engineering

Pc; Joe Kehoe, Client Pat Hines w/attachments Dominic Cordisco, Esq.

Full Environmental Assessment Form Part 1 - Project and Setting

Instructions for Completing Part 1

Part 1 is to be completed by the applicant or project sponsor. Responses become part of the application for approval or funding, are subject to public review, and may be subject to further verification.

Complete Part 1 based on information currently available. If additional research or investigation would be needed to fully respond to any item, please answer as thoroughly as possible based on current information; indicate whether missing information does not exist, or is not reasonably available to the sponsor; and, when possible, generally describe work or studies which would be necessary to update or fully develop that information.

Applicants/sponsors must complete all items in Sections A & B. In Sections C, D & E, most items contain an initial question that must be answered either "Yes" or "No". If the answer to the initial question is "Yes", complete the sub-questions that follow. If the answer to the initial question is "No", proceed to the next question. Section F allows the project sponsor to identify and attach any additional information. Section G requires the name and signature of the applicant or project sponsor to verify that the information contained in Part 1 is accurate and complete.

A. Project and Applicant/Sponsor Information.

Name of Action or Project: FOREST PARK SUBDIVISION	TED #20310-KOE	
Project Location (describe, and attach a general location map):	· · · · · · · · · · · · · · · · · · ·	
231 FOREST ROAD (COUNTY 23), TOWN OF NEWBURGH, NY		
Brief Description of Proposed Action (include purpose or need):		
SUBDIVIDE AN EXISTING VACANT 40.7 ACRE PARCEL TO CREATE 4 NEW SING		
ON-SITE SEPTICS AND WELLS AND BE ACCESSED BY INDIVIDUAL COMMON D	RIVEWAYS TO FOREST ROA	
Name of Applicant/Sponsor:	Telephone: 845-741.	0405
KEHOE CORP.		
	E-Mail: JOSEPH @F	KEHOE-CONSTRUCTION.COM
Address: 389 LAKE OSIRIS ROAD		
City/PO: WALDEN	State: NY	Zip Code: 12586
Project Contact (if not same as sponsor; give name and title/role):	Telephone: 845-741-	6105
JOSEPH KEHOE, OWNER	E-Mail: JOSEPH @KEHOE-CONSTRUCTION.COM	
Address:		
(SAME)		
City/PO:	State:	Zip Code:
Property Owner (if not same as sponsor):	Telephone:	
(SAME)	E-Mail:	
Address:		
City/PO:	State:	Zip Code:

B. Government Approvals

۲

١

Government	Entity	If Yes: Identify Agency and Approval(s) Required	Application Date (Actual or projected)
a. City Counsel, Town Boar or Village Board of Trus			
b. City, Town or Village Planning Board or Comm	∐Yes⊡No nission	PLANNING BOARD SUBDIVISION APPROVAL	2-9-2022
c. City, Town or Village Zoning Board of	∐Yes ∑ No Appeals		
d. Other local agencies	∐Yes Z No		
e. County agencies	∑ Yes⊡No	COUNTY HIGHWAY DEPT. FOR DRIVEWAYS	4-2-2022
f. Regional agencies	∐Yes ∑ No		
g. State agencies	□Yes ☑ No		
h. Federal agencies	∐Yes ∏ No		
 i. Coastal Resources. <i>i</i>. Is the project site with 	in a Coastal Area, o	or the waterfront area of a Designated Inland W	/aterway? □Yes ZNo
<i>ii</i> . Is the project site loca <i>iii</i> . Is the project site with		with an approved Local Waterfront Revitalizat	tion Program? □ Yes☑No □ Yes☑No

C. Planning and Zoning

C.1. Planning and zoning actions.	
 Will administrative or legislative adoption, or amendment of a plan, local law, ordinance, rule or regulation be the only approval(s) which must be granted to enable the proposed action to proceed? If Yes, complete sections C, F and G. If No, proceed to question C.2 and complete all remaining sections and questions in Part 1 	∐Yes ⊠ No
C.2. Adopted land use plans.	
a. Do any municipally- adopted (city, town, village or county) comprehensive land use plan(s) include the site where the proposed action would be located?	□Yes ZN0
If Yes, does the comprehensive plan include specific recommendations for the site where the proposed action would be located?	∐Yes☑No
 b. Is the site of the proposed action within any local or regional special planning district (for example: Greenway; Brownfield Opportunity Area (BOA); designated State or Federal heritage area; watershed management plan; or other?) If Yes, identify the plan(s): 	∐Yes Z No
 c. Is the proposed action located wholly or partially within an area listed in an adopted municipal open space plan, or an adopted municipal farmland protection plan? If Yes, identify the plan(s): 	∐Yes ZNo

٦

۰ ۱	
C.3. Zoning	
a. Is the site of the proposed action located in a municipality with an adopted zoning law or ordinance. If Yes, what is the zoning classification(s) including any applicable overlay district? AR-A <u>GRICULTURAL/RESIDENTIAL</u>	₩Yes No
b. Is the use permitted or allowed by a special or conditional use permit?	ℤ Yes □ No
c. Is a zoning change requested as part of the proposed action?If Yes,<i>i</i>. What is the proposed new zoning for the site?	∐Yes ⊠ No
C.4. Existing community services.	
a. In what school district is the project site located? WALLKILL	
b. What police or other public protection forces serve the project site? TOWN OF NEWBURGH	
c. Which fire protection and emergency medical services serve the project site? PLATTEKILL FIRE	
d. What parks serve the project site? CHADWICK AND CRONOMER	
D. Project Details	
D.1. Proposed and Potential Development	
a. What is the general nature of the proposed action (e.g., residential, industrial, commercial, recreational; if mixe components)? RESIDENTIAL	d, include all
b. a. Total acreage of the site of the proposed action? 40.7 acres b. Total acreage to be physically disturbed? 0.6 acres c. Total acreage (project site and any contiguous properties) owned or controlled by the applicant or project sponsor? 40.7 acres	
 c. Is the proposed action an expansion of an existing project or use? <i>i.</i> If Yes, what is the approximate percentage of the proposed expansion and identify the units (e.g., acres, miles square feet)? % Units: 	$\Box Yes \square No$ s, housing units,
 d. Is the proposed action a subdivision, or does it include a subdivision? If Yes, <i>i</i>. Purpose or type of subdivision? (e.g., residential, industrial, commercial; if mixed, specify types) RESIDENTIAL 	☑Yes □No
 ii. Is a cluster/conservation layout proposed? iii. Number of lots proposed?4	∐Yes ⊠ No
 e. Will the proposed action be constructed in multiple phases? If No, anticipated period of construction: If Yes: Total number of phases anticipated Anticipated commencement date of phase 1 (including demolition) monthyear Generally describe connections or relationships among phases, including any contingencies where progradetermine timing or duration of future phases: 	☐Yes☑No

Yes No
Yes 7 No
IYes 🔽 No
Yes 7 No
Yes 7 No
IYes ZINo
1
Other specify:
acres
acres
:
Yes 🛛 No
iem.
Yes No
Yes∏No
Yes
Yes
Yes No geographic

ii. Describe how the proposed action would affect that waterbody or wetland, e.g. excavation, fill, placemalteration of channels, banks and shorelines. Indicate extent of activities, alterations and additions in squ	ent of structures, or uare feet or acres:
ii. Will the proposed action cause or result in disturbance to bottom sediments? If Yes, describe:	□Yes □No
 w. Will the proposed action cause or result in the destruction or removal of aquatic vegetation? If Yes: 	Ves No
acres of aquatic vegetation proposed to be removed:	
expected acreage of aquatic vegetation remaining after project completion:	
purpose of proposed removal (e.g. beach clearing, invasive species control, boat access):	
proposed method of plant removal:	
if chemical/herbicide treatment will be used, specify product(s):	
2. Describe any proposed reclamation/mitigation following disturbance:	
Will the proposed action use, or create a new demand for water?	√ Yes No
Yes:	WT 1 CS T140
. Total anticipated water usage/demand per day: 1760 gallons/day	
Will the proposed action obtain water from an existing public water supply? Yes:	∐Yes ∑ No
Name of district or service area:	
• Does the existing public water supply have capacity to serve the proposal?	🗌 Yes 🗌 No
• Is the project site in the existing district?	🗌 Yes 🗌 No
• Is expansion of the district needed?	🗌 Yes 🗌 No
 Do existing lines serve the project site? 	□ Yes□ No
Will line extension within an existing district be necessary to supply the project? Yes:	∐Yes ∏ No
Describe extensions or capacity expansions proposed to serve this project:	
• Source(s) of supply for the district:	
Is a new water supply district or service area proposed to be formed to serve the project site? Yes:	☐ Yes⊡No
Applicant/sponsor for new district:	
Date application submitted or anticipated:	
Proposed source(s) of supply for new district:	
. If a public water supply will not be used, describe plans to provide water supply for the project: POSED INDIVIDUAL WELLS	
If water supply will be from wells (public or private), what is the maximum pumping capacity:	gallons/minute.
Will the proposed action generate liquid wastes? Yes:	☑ Yes □No
Total anticipated liquid waste generation per day: <u>1760</u> gallons/day	
Nature of liquid wastes to be generated (e.g., sanitary wastewater, industrial; if combination, describe all	
approximate volumes or proportions of each):	
ITARY WASTEWATER	
Will the proposed action use any existing public wastewater treatment facilities? If Yes:	Yes No
Name of wastewater treatment plant to be used:	
Name of district:	
• Does the existing wastewater treatment plant have capacity to serve the project?	∐Yes □ No
• Is the project site in the existing district?	Yes No
• Is expansion of the district needed?	∐Yes ∏ No

,

• Do existing sewer lines serve the project site?	Yes No
• Will a line extension within an existing district be necessary to serve the project?	□Yes□No
If Yes:	
Describe extensions or capacity expansions proposed to serve this project:	
iv. Will a new wastewater (sewage) treatment district be formed to serve the project site? If Yes:	🗌 Yes 🛛 No
Applicant/sponsor for new district: Date application submitted or anticipated:	
What is the receiving water for the wastewater discharge?	
v. If public facilities will not be used, describe plans to provide wastewater treatment for the project, including sp	ecifying proposed
receiving water (name and classification if surface discharge or describe subsurface disposal plans):	
vi. Describe any plans or designs to capture, recycle or reuse liquid waste:	
e. Will the proposed action disturb more than one acre and create stormwater runoff, either from new point sources (i.e. ditches, pipes, swales, curbs, gutters or other concentrated flows of stormwater) or non-point	🛛 Yes 🛛 No
sources (i.e. sheet flow) during construction or post construction?	
f Yes:	
<i>i</i> . How much impervious surface will the project create in relation to total size of project parcel?	
Square feet or acres (impervious surface)	
Square feet or acres (parcel size)	
<i>ii.</i> Describe types of new point sources.	
ii. Where will the stormwater runoff be directed (i.e. on-site stormwater management facility/structures, adjacent	properties,
groundwater, on-site surface water or off-site surface waters)?	
• If to surface waters, identify receiving water bodies or wetlands:	
• If to surface waters, identify receiving water bounds of wethands.	
• Will stormwater runoff flow to adjacent properties?	∐Yes∏No
v. Does the proposed plan minimize impervious surfaces, use pervious materials or collect and re-use stormwater	? □Yes□No
Does the proposed action include, or will it use on-site, one or more sources of air emissions, including fuel	Yes No
combustion, waste incineration, or other processes or operations?	
f Yes, identify:	
i. Mobile sources during project operations (e.g., heavy equipment, fleet or delivery vehicles)	
<i>ii.</i> Stationary sources during construction (e.g., power generation, structural heating, batch plant, crushers)	
iii. Stationary sources during operations (e.g., process emissions, large boilers, electric generation)	
. Will any air emission sources named in D.2.f (above), require a NY State Air Registration, Air Facility Permit,	□Yes 2 No
or Federal Clean Air Act Title IV or Title V Permit?	
f Yes:	
Is the project site located in an Air quality non-attainment area? (Area routinely or periodically fails to meet	□Yes□No
ambient air quality standards for all or some parts of the year)	
In addition to emissions as calculated in the application, the project will generate:	
•Tons/year (short tons) of Carbon Dioxide (CO ₂)	
•Tons/year (short tons) of Nitrous Oxide (N ₂ O)	
• Tons/year (short tons) of Perfluorocarbons (PFCs)	
 Tons/year (short tons) of Perfluorocarbons (PFCs) Tons/year (short tons) of Sulfur Hexafluoride (SF₆) 	
•Tons/year (short tons) of Perfluorocarbons (PFCs)	

 h. Will the proposed action generate or emit methane (including, but not limited to, sewage treatment plants, landfills, composting facilities)? If Yes: 	Yes No
 i. Estimate methane generation in tons/year (metric):	enerate heat or
 Will the proposed action result in the release of air pollutants from open-air operations or processes, such as quarry or landfill operations? If Yes: Describe operations and nature of emissions (e.g., diesel exhaust, rock particulates/dust): 	∐Yes ∏ No
 j. Will the proposed action result in a substantial increase in traffic above present levels or generate substantial new demand for transportation facilities or services? If Yes: i. When is the peak traffic expected (Check all that apply): Morning Evening Weekend Randomly between hours of to ii. For commercial activities only, projected number of truck trips/day and type (e.g., semi trailers and dump trucks) 	_Yes∑No \$):
 iii. Parking spaces: Existing Proposed Net increase/decrease iv. Does the proposed action include any shared use parking? v. If the proposed action includes any modification of existing roads, creation of new roads or change in existing a vi. Are public/private transportation service(s) or facilities available within ½ mile of the proposed site? vii Will the proposed action include access to public transportation or accommodations for use of hybrid, electric 	LIYes LINo
 will the proposed action include access to public transportation of accommodations for use of hybrid, electric or other alternative fueled vehicles? viii. Will the proposed action include plans for pedestrian or bicycle accommodations for connections to existing pedestrian or bicycle routes? 	∐Yes∐No
 k. Will the proposed action (for commercial or industrial projects only) generate new or additional demand for energy? If Yes: i. Estimate annual electricity demand during operation of the proposed action: 	∏Yes∐No
<i>ii</i> . Anticipated sources/suppliers of electricity for the project (e.g., on-site combustion, on-site renewable, via grid/lo other):	ocal utility, or
<i>iii.</i> Will the proposed action require a new, or an upgrade, to an existing substation?	∐Yes∐No
1. Hours of operation. Answer all items which apply. ii. During Operations: i. During Construction: iii. During Operations: • Monday - Friday: 8AM TO 8PM • Saturday: 8AM TO 8PM • Sunday: 8AM TO 8PM • Holidays: • Holidays:	

m. Will the proposed action produce noise that will exceed existing ambient noise levels during construction, operation, or both?	Yes No
If yes: Provide details including sources, time of day and duration:	
<i>i</i> . Will the proposed action remove existing natural barriers that could act as a noise barrier or screen? Describe:	□Yes□No
. Will the proposed action have outdoor lighting? If yes:	Yes VNo
<i>i</i> . Describe source(s), location(s), height of fixture(s), direction/aim, and proximity to nearest occupied structures:	
Will proposed action remove existing natural barriers that could act as a light barrier or screen? Describe:	□Yes□No
Does the proposed action have the potential to produce odors for more than one hour per day? If Yes, describe possible sources, potential frequency and duration of odor emissions, and proximity to nearest occupied structures:	∏ Yes ØNo
Will the proposed action include any bulk storage of petroleum (combined capacity of over 1,100 gallons) or chemical products 185 gallons in above ground storage or any amount in underground storage? Yes: i. Product(s) to be stored i. Volume(s) per unit time (e.g., month, year) i. Generally, describe the proposed storage facilities:	☐ Yes ℤNo
Will the proposed action (commercial, industrial and recreational projects only) use pesticides (i.e., herbicides, insecticides) during construction or operation? Yes: <i>i</i> . Describe proposed treatment(s):	Yes No
<i>ii.</i> Will the proposed action use Integrated Pest Management Practices? Will the proposed action (commercial or industrial projects only) involve or require the management or disposal of solid waste (excluding hazardous materials)? Yes:	☐ Yes ☐No ☐ Yes ☐No
 <i>i.</i> Describe any solid waste(s) to be generated during construction or operation of the facility: Construction: Operation : <i>i.</i> Describe any proposals for on-site minimization, recycling or reuse of materials to avoid disposal as solid waste: 	
Construction: Operation: Proposed disposal methods/facilities for solid waste generated on-site:	·····
Construction:	
• Operation:	····

s. Does the proposed action include construction or modif	fication of a solid waste n	nanagement facility?	🗌 Yes 🖌 No
 If Yes: <i>i</i>. Type of management or handling of waste proposed to the disposal activities): 	for the site (e.g., recycling	g or transfer station, composting	g, landfill, or
<i>ii.</i> Anticipated rate of disposal/processing:			······································
Anticipated rate of disposar processing. Tons/month, if transfer or other non-c	ombustion/thermal treatm	ent or	
Tons/hour, if combustion or thermal to			
iii. If landfill, anticipated site life:	years		
t. Will the proposed action at the site involve the commer-	cial generation treatment	storage, or disposal of hazardo	ous Yes No
waste?		, 500, age, of each of the second second	
If Yes:			
<i>i</i> . Name(s) of all hazardous wastes or constituents to be	generated, handled or ma	naged at facility:	
ii. Generally describe processes or activities involving ha	azardous wastes or consti	uents:	
		, w w	
<i>iii</i> . Specify amount to be handled or generated to		a constituentes	
iv. Describe any proposals for on-site minimization, recy	ching or reuse of nazardo	us constituents:	
v. Will any hazardous wastes be disposed at an existing	offsite hazardous waste fa	acility?	□Yes□No
If Yes: provide name and location of facility:			
If No: describe proposed management of any hazardous w	actes which will not be a	nt to a hazardous wasta facility	/*
in ino. describe proposed management of any nazardous w	vastes which whi not be so	tin to a flazar dous waste facility	· •
E. Site and Setting of Proposed Action			
E.1. Land uses on and surrounding the project site			
E.1. Land uses on and surrounding the project site a. Existing land uses.	project site.		
E.1. Land uses on and surrounding the project site		ral (non-farm)	
E.1. Land uses on and surrounding the project site a. Existing land uses. i. Check all uses that occur on, adjoining and near the p □ Urban □ Industrial □ Commercial ☑ Reside ☑ Forest □ Agriculture □ Aquatic	ential (suburban) 🛛 🔽 Ru	ral (non-farm)	
 E.1. Land uses on and surrounding the project site a. Existing land uses. <i>i</i>. Check all uses that occur on, adjoining and near the p □ Urban □ Industrial □ Commercial ☑ Reside 	ential (suburban) 🛛 🔽 Ru	ral (non-farm)	
E.1. Land uses on and surrounding the project site a. Existing land uses. i. Check all uses that occur on, adjoining and near the p □ Urban □ Industrial □ Commercial ☑ Reside ☑ Forest □ Agriculture □ Aquatic	ential (suburban) 🛛 🔽 Ru	ral (non-farm)	
 E.1. Land uses on and surrounding the project site a. Existing land uses. i. Check all uses that occur on, adjoining and near the p □ Urban □ Industrial □ Commercial ☑ Reside ☑ Forest □ Agriculture □ Aquatic □ Other to ii. If mix of uses, generally describe: 	ential (suburban) 🛛 🔽 Ru	ral (non-farm)	
 E.1. Land uses on and surrounding the project site a. Existing land uses. i. Check all uses that occur on, adjoining and near the p □ Urban □ Industrial □ Commercial ☑ Reside ☑ Forest □ Agriculture □ Aquatic □ Other (<i>ii.</i> If mix of uses, generally describe: b. Land uses and covertypes on the project site. 	ential (suburban) 🛛 🕅 Ru (specify):		
E.1. Land uses on and surrounding the project site a. Existing land uses. i. Check all uses that occur on, adjoining and near the p □ Urban □ Industrial □ Commercial ☑ Reside ☑ Forest □ Agriculture □ Aquatic □ Other to ii. If mix of uses, generally describe: □ b. Land uses and covertypes on the project site. Land use or	ential (suburban) 🛛 Ru (specify): Current	Acreage After	Change
E.1. Land uses on and surrounding the project site a. Existing land uses. i. Check all uses that occur on, adjoining and near the p Urban Industrial Commercial Ø Reside Ø Forest Agriculture Aquatic Other ii. If mix of uses, generally describe: b. Land uses and covertypes on the project site. Land use or Covertype	ential (suburban) 🛛 🕅 Ru (specify):		Change (Acres +/-)
E.1. Land uses on and surrounding the project site a. Existing land uses. i. Check all uses that occur on, adjoining and near the p □ Urban □ Industrial □ Commercial ☑ Reside ☑ Forest □ Agriculture □ Aquatic □ Other ii. If mix of uses, generally describe: □ b. Land uses and covertypes on the project site. □	ential (suburban)	Acreage After Project Completion	(Acres +/-)
 E.1. Land uses on and surrounding the project site a. Existing land uses. i. Check all uses that occur on, adjoining and near the p □ Urban □ Industrial □ Commercial ☑ Reside ☑ Forest □ Agriculture □ Aquatic □ Other to ii. If mix of uses, generally describe: b. Land uses and covertypes on the project site. Land use or Covertype Roads, buildings, and other paved or impervious surfaces 	ential (suburban)	Acreage After Project Completion 0.47	(Acres +/-) +0.47
E.1. Land uses on and surrounding the project site a. Existing land uses. i. Check all uses that occur on, adjoining and near the p □ Urban □ Industrial □ Commercial ☑ Reside ☑ Forest □ Agriculture □ Aquatic □ Other ii. If mix of uses, generally describe: □ b. Land uses and covertypes on the project site. Land use or Covertype • Roads, buildings, and other paved or impervious surfaces • Forested	ential (suburban)	Acreage After Project Completion	(Acres +/-)
 E.1. Land uses on and surrounding the project site a. Existing land uses. i. Check all uses that occur on, adjoining and near the p □ Urban □ Industrial □ Commercial ☑ Reside ☑ Forest □ Agriculture □ Aquatic □ Other (ii. If mix of uses, generally describe: b. Land uses and covertypes on the project site. Land use or Covertype Roads, buildings, and other paved or impervious surfaces Forested Meadows, grasslands or brushlands (non- 	ential (suburban)	Acreage After Project Completion 0.47	(Acres +/-) +0.47
 E.1. Land uses on and surrounding the project site a. Existing land uses. i. Check all uses that occur on, adjoining and near the p □ Urban □ Industrial □ Commercial ☑ Reside ☑ Forest □ Agriculture □ Aquatic □ Other till if mix of uses, generally describe: b. Land uses and covertypes on the project site. Land use or Covertype Roads, buildings, and other paved or impervious surfaces Forested Meadows, grasslands or brushlands (non-agricultural, including abandoned agricultural) 	ential (suburban) (specify):	Acreage After Project Completion 0.47 31.28 0	(Acres +/-) +0.47 -0.47 0
 E.1. Land uses on and surrounding the project site a. Existing land uses. i. Check all uses that occur on, adjoining and near the p □ Urban □ Industrial □ Commercial ☑ Reside ☑ Forest □ Agriculture □ Aquatic □ Other 0 ii. If mix of uses, generally describe: b. Land uses and covertypes on the project site. Land use or Covertype Roads, buildings, and other paved or impervious surfaces Forested Meadows, grasslands or brushlands (non-agricultural, including abandoned agricultural) Agricultural 	ential (suburban) (specify): Current Acreage 0 31.75	Acreage After Project Completion 0.47 31.28	(Acres +/-) +0.47 -0.47
 E.1. Land uses on and surrounding the project site a. Existing land uses. i. Check all uses that occur on, adjoining and near the p □ Urban □ Industrial □ Commercial ☑ Reside ☑ Forest □ Agriculture □ Aquatic □ Other till if mix of uses, generally describe: b. Land uses and covertypes on the project site. Land use or Covertype Roads, buildings, and other paved or impervious surfaces Forested Meadows, grasslands or brushlands (non-agricultural, including abandoned agricultural) 	ential (suburban) (specify): Current Acreage 0 31.75 0 0 0	Acreage After Project Completion 0.47 31.28 0 0	(Acres +/-) +0.47 -0.47 0 0
 E.1. Land uses on and surrounding the project site a. Existing land uses. i. Check all uses that occur on, adjoining and near the p □ Urban □ Industrial □ Commercial ☑ Reside ☑ Forest □ Agriculture □ Aquatic □ Other till if mix of uses, generally describe: b. Land uses and covertypes on the project site. Land use or Covertype Roads, buildings, and other paved or impervious surfaces Forested Meadows, grasslands or brushlands (non-agricultural, including abandoned agricultural) Agricultural (includes active orchards, field, greenhouse etc.) 	ential (suburban) (specify):	Acreage After Project Completion 0.47 31.28 0	(Acres +/-) +0.47 -0.47 0
 E.1. Land uses on and surrounding the project site a. Existing land uses. i. Check all uses that occur on, adjoining and near the p □ Urban □ Industrial □ Commercial ☑ Reside ☑ Forest □ Agriculture □ Aquatic □ Other (ii) If mix of uses, generally describe: b. Land uses and covertypes on the project site. Land use or Covertype Roads, buildings, and other paved or impervious surfaces Forested Meadows, grasslands or brushlands (non-agricultural, including abandoned agricultural) Agricultural (includes active orchards, field, greenhouse etc.) Surface water features 	ential (suburban) (specify): Current Acreage 0 31.75 0 0 0	Acreage After Project Completion 0.47 31.28 0 0	(Acres +/-) +0.47 -0.47 0 0
 E.1. Land uses on and surrounding the project site a. Existing land uses. i. Check all uses that occur on, adjoining and near the p □ Urban □ Industrial □ Commercial ☑ Reside ☑ Forest □ Agriculture □ Aquatic □ Other (ii. If mix of uses, generally describe: b. Land uses and covertypes on the project site. Land use or Covertype Roads, buildings, and other paved or impervious surfaces Forested Meadows, grasslands or brushlands (non-agricultural, including abandoned agricultural) Agricultural (includes active orchards, field, greenhouse etc.) Surface water features (lakes, ponds, streams, rivers, etc.) 	ential (suburban) (specify):	Acreage After Project Completion 0.47 31.28 0 0 0 0 0 10.23	(Acres +/-) +0.47 -0.47 0 0 0
 E.1. Land uses on and surrounding the project site a. Existing land uses. i. Check all uses that occur on, adjoining and near the p □ Urban □ Industrial □ Commercial ☑ Reside ☑ Forest □ Agriculture □ Aquatic □ Other 6 ii. If mix of uses, generally describe: b. Land uses and covertypes on the project site. Land use or Covertype Roads, buildings, and other paved or impervious surfaces E Forested Meadows, grasslands or brushlands (non-agricultural, including abandoned agricultural) Agricultural (includes active orchards, field, greenhouse etc.) Surface water features (lakes, ponds, streams, rivers, etc.) Wetlands (freshwater or tidal) 	ential (suburban) (specify):	Acreage After Project Completion 0.47 31.28 0 0 0 0	(Acres +/-) +0.47 -0.47 0 0 0 0 0

 c. Is the project site presently used by members of the community for public recreation? <i>i</i>. If Yes: explain:	□Yes INo
 d. Are there any facilities serving children, the elderly, people with disabilities (e.g., schools, hospitals, licensed day care centers, or group homes) within 1500 feet of the project site? If Yes, 	Yes X No
<i>i</i> . Identify Facilities:	
e. Does the project site contain an existing dam? If Yes:	Yes 7No
<i>i</i> . Dimensions of the dam and impoundment:	
• Dam height: feet	
Dam length: feet	
Surface area:	
Volume impounded: gallons OR acre-feet Jonn's quisting based electrification:	
<i>ii.</i> Dam's existing hazard classification: <i>iii.</i> Provide date and summarize results of last inspection:	
f. Has the project site ever been used as a municipal, commercial or industrial solid waste management facility, or does the project site adjoin property which is now, or was at one time, used as a solid waste management facil	∐Yes ∑ No ity?
If Yes: <i>i</i> . Has the facility been formally closed?	∐Yes∐ No
If yes, cite sources/documentation:	
<i>ii.</i> Describe the location of the project site relative to the boundaries of the solid waste management facility:	
iii. Describe any development constraints due to the prior solid waste activities:	
g. Have hazardous wastes been generated, treated and/or disposed of at the site, or does the project site adjoin property which is now or was at one time used to commercially treat, store and/or dispose of hazardous waste? If Yes:	Yes No
<i>i</i> . Describe waste(s) handled and waste management activities, including approximate time when activities occurre	d:
 h. Potential contamination history. Has there been a reported spill at the proposed project site, or have any remedial actions been conducted at or adjacent to the proposed site? If Yes: 	Yes VNO
<i>i</i> . Is any portion of the site listed on the NYSDEC Spills Incidents database or Environmental Site Remediation database? Check all that apply:	∐Yes∐No
└ Yes - Spills Incidents database Provide DEC ID number(s):	
 Yes - Spills Incidents database Yes - Environmental Site Remediation database Neither database Provide DEC ID number(s):	
L Yes – Environmental Site Remediation database Provide DEC ID number(s):	
Yes – Environmental Site Remediation database Provide DEC ID number(s): Neither database Neither database	
Yes – Environmental Site Remediation database Provide DEC ID number(s): Neither database ii. If site has been subject of RCRA corrective activities, describe control measures: iii. Is the project within 2000 feet of any site in the NYSDEC Environmental Site Remediation database?	
Yes – Environmental Site Remediation database Provide DEC ID number(s): Neither database ii. If site has been subject of RCRA corrective activities, describe control measures: iii. Is the project within 2000 feet of any site in the NYSDEC Environmental Site Remediation database? If yes, provide DEC ID number(s):	☐ Yes ØNo
Yes – Environmental Site Remediation database Provide DEC ID number(s): Neither database ii. If site has been subject of RCRA corrective activities, describe control measures: iii. Is the project within 2000 feet of any site in the NYSDEC Environmental Site Remediation database? iii. Is the project DEC ID number(s): iv. If yes to (i), (ii) or (iii) above, describe current status of site(s):	☐Yes <mark>/</mark> No

v. Is the project site subject to an institutional control	l limiting property uses?		∐ Yes Z INo
If yes, DEC site ID number:			
• Describe the type of institutional control (e.	g., deed restriction or easeme	ent):	
Describe any use limitations:	· · · · · · · · · · · · · · · · · · ·		
 Describe any engineering controls: Will the project affect the institutional or en 			
 Will the project affect the institutional or en 	gineering controls in place?		☐ Yes []No
• Explain:			
			· · · · · · · · · · · · · · · · · · ·
E.2. Natural Resources On or Near Project Site	· · · ·		
a. What is the average depth to bedrock on the project		OVER 5' feet	
b. Are there bedrock outcroppings on the project site? If Yes, what proportion of the site is comprised of bec	rock outcroppings?	%	∐Yes ∑ No
c. Predominant soil type(s) present on project site:	Ra	33.3	%
	ErA	33.3	
	MdB	33.3	%
I. What is the average depth to the water table on the	project site? Average:	2 feet	
. Drainage status of project site soils: Well Draine	d: % (of site	
	Well Drained: 20 % of	of site	
Z Poorly Drain	ned <u>80</u> % c	of site	
Approximate proportion of proposed action site wit	1 slopes: 🔽 0-10%:	50 % of site	
	10-15%:	50 % of site	
	15% or greater:	% of site	
y. Are there any unique geologic features on the proje If Yes, describe:			∐Yes√No
	· · · · ·		
. Surface water features. <i>i</i> . Does any portion of the project site contain wetland	ds or other waterbodies (incl	uding streams, rivers,	√ Yes∏No
ponds or lakes)? ii. Do any wetlands or other waterbodies adjoin the provident of the second second second second second second	oject site?		√ Yes No
f Yes to either <i>i</i> or <i>ii</i> , continue. If No, skip to E.2.i. <i>ii</i> . Are any of the wetlands or waterbodies within or a	distring the unstant site near	stated by one fodoral	V Yes No
state or local agency?	aujoining the project site regi	inated by any rederal,	
<i>iv.</i> For each identified regulated wetland and waterbo	ty on the project site, provid	e the following information:	
• Streams: Name 855.5-134			
		Classification	
Wetlands: Name Federal Waters, NYS	Wetland, Federal Waters	Approximate Size N	/S Wetland (in a
 Wetland No. (if regulated by DEC) NB-31 			
Are any of the above water bodies listed in the mos	t recent compilation of NYS	water quality-impaired	Yes ZNo
waterbodies? Yyes, name of impaired water body/bodies and basis :	fan linting og innester		
yes, name or impaired water body/bodies and basis	for fisting as impaired:	······································	
Is the project site in a designated Floodway?			Yes V No
Is the project site in the 100-year Floodplain?			 ✓YesNo
. Is the project site in the 500-year Floodplain?			Yes ∏ No
Is the project site located over, or immediately adjoin	ing a primary principal on	sole source aquifer?	Yes ZNO
f Yes:	mig, a primary, principal or	sole source aquiter (

m. Identify the predominant wildlife species that occupy or use the project site:	
m. Identify the predominant whome species that occupy of use the project site:	
n. Does the project site contain a designated significant natural community?	Yes No
If Yes:	
<i>i</i> . Describe the habitat/community (composition, function, and basis for designation):	
<i>ii.</i> Source(s) of description or evaluation:	
iii. Extent of community/habitat:	
Currently: 1460.0 acres	
Following completion of project as proposed: 1460.0 acres	
• Gain or loss (indicate + or -): 0.0 acres	
 o. Does project site contain any species of plant or animal that is listed by the federal government or NYS as endangered or threatened, or does it contain any areas identified as habitat for an endangered or threatened spec If Yes: i. Species and listing (endangered or threatened): 	
p. Does the project site contain any species of plant or animal that is listed by NYS as rare, or as a species of special concern?	∐Yes [∕] No
If Yes:	
i. Species and listing:	
q. Is the project site or adjoining area currently used for hunting, trapping, fishing or shell fishing? If yes, give a brief description of how the proposed action may affect that use:	∐Yes ∑ No
E.3. Designated Public Resources On or Near Project Site	
 a. Is the project site, or any portion of it, located in a designated agricultural district certified pursuant to Agriculture and Markets Law, Article 25-AA, Section 303 and 304? If Yes, provide county plus district name/number:	∐Yes []No
 b. Are agricultural lands consisting of highly productive soils present? <i>i.</i> If Yes: acreage(s) on project site? <i>ii.</i> Source(s) of soil rating(s): 	∐Yes ∏ No
 c. Does the project site contain all or part of, or is it substantially contiguous to, a registered National Natural Landmark? If Yes: i. Nature of the natural landmark: ii. Biological Community iii. Geological Feature iii. Provide brief description of landmark, including values behind designation and approximate size/extent: 	∐Yes []No
 d. Is the project site located in or does it adjoin a state listed Critical Environmental Area? If Yes: i. CEA name: 	☐ Yes [] No
ii. Basis for designation:	
iii. Designating agency and date:	

e. Does the project site contain, or is it substantially contiguous to, a building, archaeological site, or district which is listed on the National or State Register of Historic Places, or that has been determined by the Commiss Office of Parks, Recreation and Historic Preservation to be eligible for listing on the State Register of Historic P If Yes:	☐ Yes☑ No ioner of the NYS laces?
<i>i</i> . Nature of historic/archaeological resource: Archaeological Site Historic Building or District <i>ii</i> . Name:	
<i>iii.</i> Brief description of attributes on which listing is based:	
f. Is the project site, or any portion of it, located in or adjacent to an area designated as sensitive for archaeological sites on the NY State Historic Preservation Office (SHPO) archaeological site inventory?	∐Yes ZNo
 g. Have additional archaeological or historic site(s) or resources been identified on the project site? If Yes: i. Describe possible resource(s): ii. Basis for identification: 	☐Yes ⁄ No
 h. Is the project site within fives miles of any officially designated and publicly accessible federal, state, or local scenic or aesthetic resource? If Yes: i. Identify resource: ii. Nature of, or basis for, designation (e.g., established highway overlook, state or local park, state historic trail or etc.): 	☐Yes ZNo scenic byway,
iii. Distance between project and resource: miles.	
 i. Is the project site located within a designated river corridor under the Wild, Scenic and Recreational Rivers Program 6 NYCRR 666? If Yes: i. Identify the name of the river and its designation: 	Yes No
ii. Is the activity consistent with development restrictions contained in 6NYCRR Part 666?	□Yes□No

F. Additional Information

Attach any additional information which may be needed to clarify your project.

If you have identified any adverse impacts which could be associated with your proposal, please describe those impacts plus any measures which you propose to avoid or minimize them.

G. Verification

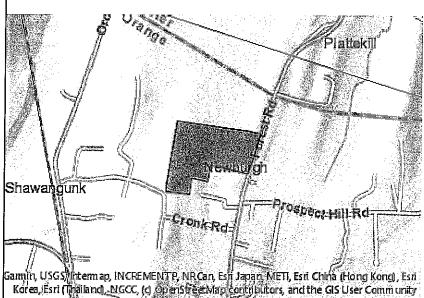
۲

I certify that the information provided is true to the best of my knowledge.

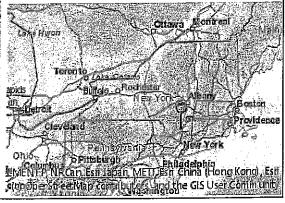
Applicant/Sponsor Name <u>CHARLES T BROWN</u> , PE	Date_3-4-2022
122	
Signature	Title PROJECT ENGINEER

PRINT FORM

Page 13 of 13

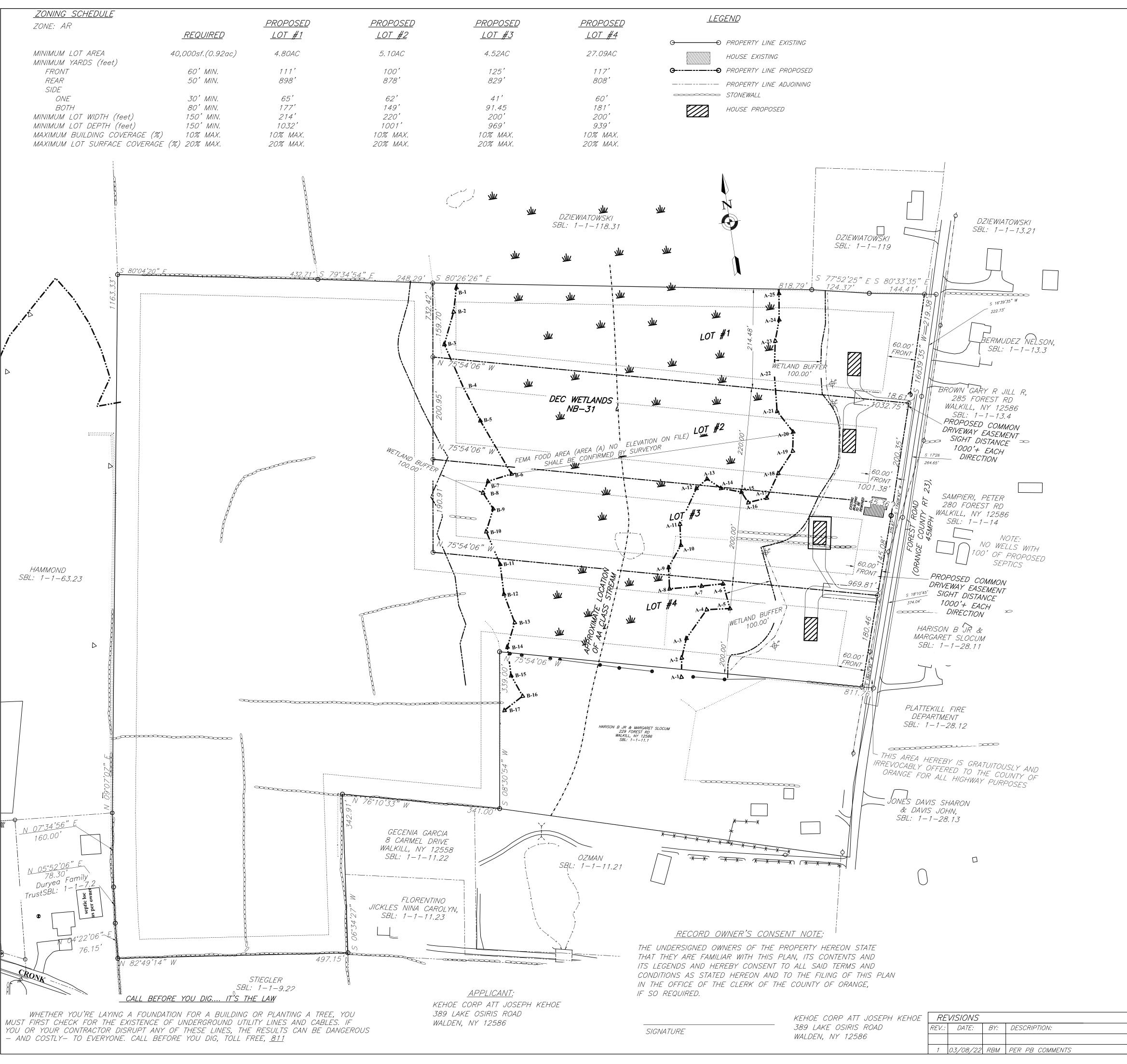


Disclaimer: The EAF Mapper is a screening tool intended to assist project sponsors and reviewing agencies in preparing an environmental assessment form (EAF). Not all questions asked in the EAF are answered by the EAF Mapper. Additional information on any EAF question can be obtained by consulting the EAF Workbooks. Although the EAF Mapper provides the most up-to-date digital data available to DEC, you may also need to contact local or other data sources in order to obtain data not provided by the Mapper. Digital data is not a substitute for agency determinations.

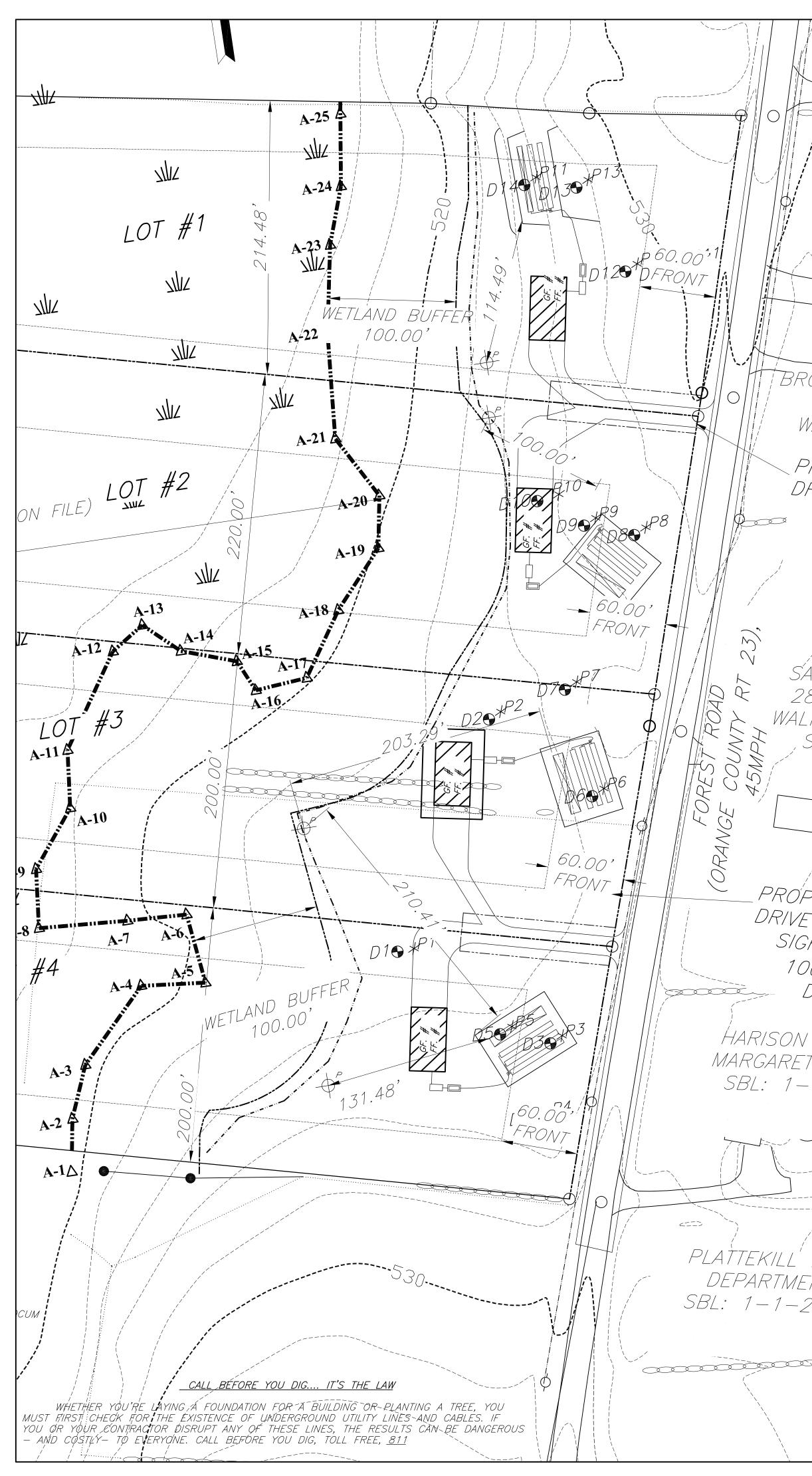


B.i.i [Coastal or Waterfront Area]	No
B.i.ii [Local Waterfront Revitalization Area]	Νο
C.2.b. [Special Planning District]	Digital mapping data are not available or are incomplete. Refer to EAF Workbook.
E.1.h [DEC Spills or Remediation Site - Potential Contamination History]	Digital mapping data are not available or are incomplete. Refer to EAF Workbook.
E.1.h.i [DEC Spills or Remediation Site - Listed]	Digital mapping data are not available or are incomplete. Refer to EAF Workbook.
E.1.h.i [DEC Spills or Remediation Site - Environmental Site Remediation Database]	Digital mapping data are not available or are incomplete. Refer to EAF Workbook.
E.1.h.iii [Within 2,000' of DEC Remediation Site]	No
E.2.g [Unique Geologic Features]	No
E.2.h.i [Surface Water Features]	Yes
E.2.h.ii [Surface Water Features]	Yes
E.2.h.iii [Surface Water Features]	Yes - Digital mapping information on local and federal wetlands and waterbodies is known to be incomplete. Refer to EAF Workbook.
E.2.h.iv [Surface Water Features - Stream Name]	855.5-134
E.2.h.iv [Surface Water Features - Stream Classification]	AA
E.2.h.iv [Surface Water Features - Wetlands Name]	Federal Waters, NYS Wetland
E.2.h.iv [Surface Water Features - Wetlands Size]	NYS Wetland (in acres):85.5
E.2.h.iv [Surface Water Features - DEC Wetlands Number]	NB-31
E.2.h.v [Impaired Water Bodies]	No

E.2.i. [Floodway]	No
E.2.j. [100 Year Floodplain]	Yes
E.2.k. [500 Year Floodplain]	No
E.2.I. [Aquifers]	No
E.2.n. [Natural Communities]	Yes
E.2.n.i [Natural Communities - Name]	Red Maple-Hardwood Swamp
E.2.n.i [Natural Communities - Acres]	1460.0
E.2.o. [Endangered or Threatened Species]	No
E.2.p. [Rare Plants or Animals]	No
E.3.a. [Agricultural District]	No
E.3.c. [National Natural Landmark]	No
E.3.d [Critical Environmental Area]	No
E.3.e. [National or State Register of Historic Places or State Eligible Sites]	Digital mapping data are not available or are incomplete. Refer to EAF Workbook.
E.3.f. [Archeological Sites]	No
E.3.i. [Designated River Corridor]	No



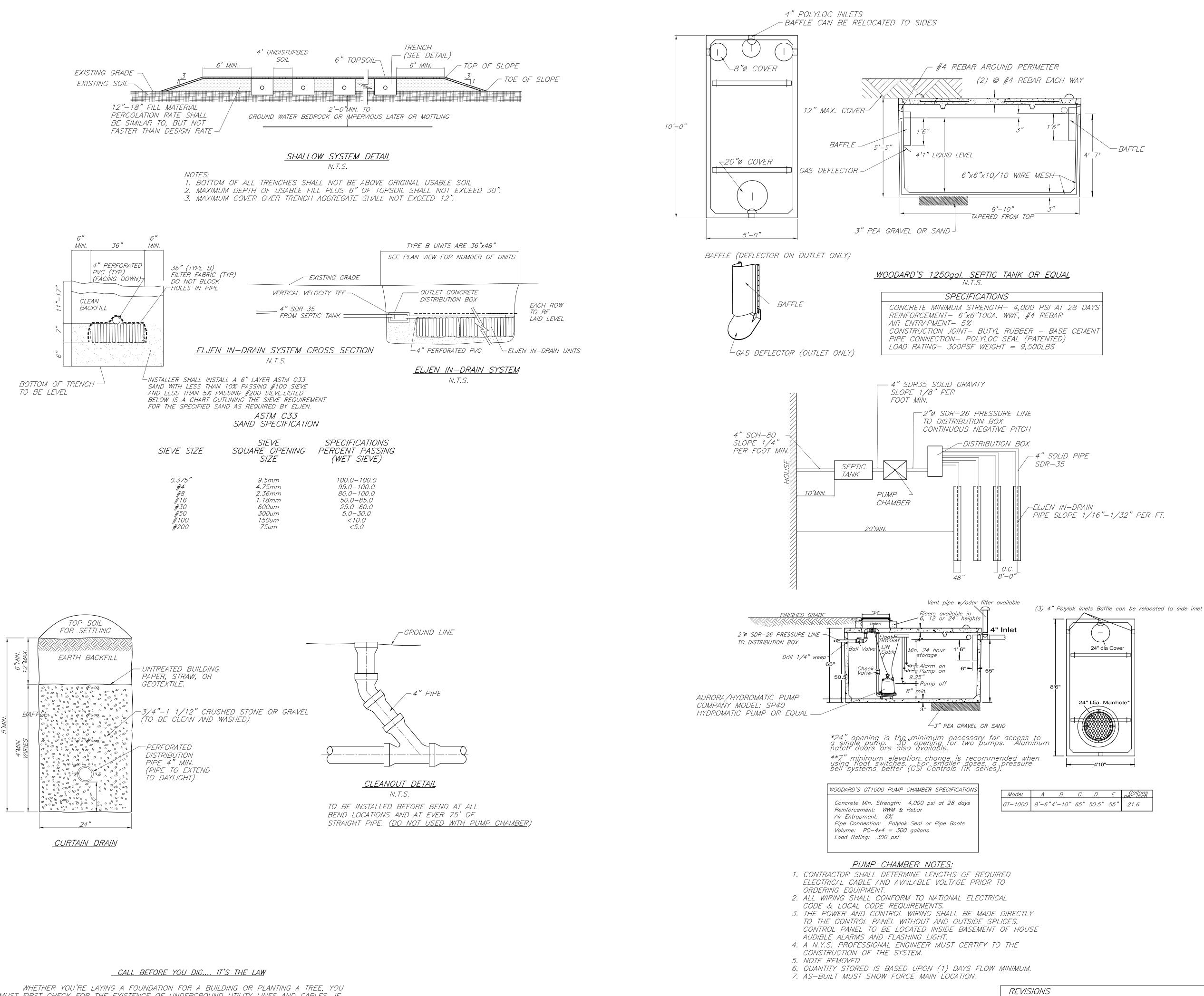
		LOCATION MAR	PROPECT HILL ROAD
	NYSDEC ERESHWATER	WETLAND BOUNDARY VALIDATION	
THE FRESHWATEN LIMITS OF FRES	R WETLAND BOUNDARY AS RI SHWATER WETLAND <u>NB–31</u>	EPRESENTED ON THESE PLANS ACCURATELY DEPICTS THE AS DELINEATED BY <u>MIKE NOWICK</u> I IN <u>2005</u> /EYOR/ENGINEER: <u>GARY R RICH LLS</u>	
DATE: WETLAND BO DEPARTMENT OF	UNDARY DELINEATIONS AS VA	SEAL: ALIDATED BY DEC THE NEW YORK STATE TON REMAIN VALID FOR 10 YEARS UNLESS EXISTING AND USE PRACTICES CHANGE (e.g. agricultural to	
residential). AFTL REVALIDATION MA ANY PROPOS ACTIVITY IN THE DEPICTED ON TH	ER 10 YEARS THE BOUNDAR AY INCLUDE A NEW DELINEAT GED CONSTRUCTION, GRADING, FRESHWATER WETLAND OR V HIS PLAN REQUIRES A PERMI	Y MUST BE REVALIDATED BY DEC STAFF. ION AND SURVEY OF THE WETLAND BOUNDARY. IN FILLING, EXCAVATING, CLEARING OR OTHER REGULATED WITHIN 100 FEET OF THE WETLAND BOUNDARY AS IT FROM THE NYS DEPARTMENT OF ENVIRONMENTAL	
WETLANDS ACT)	PRIOR TO COMMENCEMENT (
ANY PROPOSE REGULATED AC REQUIRES A F UNDER ARTICL	CTIVITY WITHIN THE STATE PERMIT FROM THE NYS L E 24 OF THE ENVIRONM	NG, FILLING, EXCAVATING, CLEARING OR OTHER FRESHWATER WETLAND OR ADJACENT 100 FEET DEPARTMENT OF ENVIRONMENTAL CONSERVATION 1ENTAL CONSERVATION LAW (FRESHWATER	
WETLANDS ACT	T) PRIOR TO THE COMME	ENCEMENT OF WORK".	
		<u>'S CERTIFICATION:</u> HE PARTIES OF INTEREST	
	LISTED BELOW THAT THIS	S MAP SHOWS THE RESULTS COMPLETED IN THE FIELD ON	
		<u>GARY R RICH LLS</u> SIGNATURE	
	THIS SHEET	IS INVALID AND VOID UNLESS ACCOMPANIED BY REMAINING SH	HEETS IN SET.
URVEYOR	ENGINEER	TALCOTT ENGINEERING DES 1 GARDNERTOWN ROAD NEWBURGH, NY 12550 (845)-569-8400 (FAX)(845)-569-4583	SIGN PLLC
		TALCOTTDESIGN 12@GMAIL.COM PROPOSED SUBDIVISION ENTI "FOREST PARK SUBDIV	
		231 FOREST ROAD (CO 23), SBL TOWN OF NEWBURGH, ORANGE CO DATE SCALE JOB NUMBER	1-1-12



	<u>LOT #4</u>	<u>PERCOLATION</u>
BERMUDEZ NEL'SON, SBL: 1-1-13.3	<u>LOT #1</u>	* P11 12" DEEP 08/17/2021 RUN 1 2 3 4 5 6 7 11:42 16:20 17:28 18:35 19:43 20:52 21:56 STABILIZED PERCOLATION RATE: 22 MINUTES /INCH * P12 12" DEEP 08/17/2021 RUN 1 2 3 4 5 6 7 8 2:27 4:55 5:47 6:20 6:51 8:14 10:10 8:14 1 STABILIZED PERCOLATION RATE: 12 DEEP 08/16/2021 RUN 1 2 3 4 5 6 7 9:37 10:55 11:13 12:27 13:41 14:57 15:24 STABILIZED PERCOLATION RATE: 16 MINUTES /INCH * P14 12" DEEP 08/16/2021 RUN 1 2 3 4 5 6 7 0:57 1:53 2:09 2:45 2:52 3:01 3:12 STABILIZED PERCOLATION RATE: 4
ROWN GARY R JILL R, 285 FOREST RD WALKILL, NY 12586 SBL: 1-1-13.4 PROPOSED COMMON DRIVEWAY EASEMENT SIGHT DISTANCE 1000'+ EACH DIRECTION	<u>LOT #2</u>	* P8 12" DEEP 08/16/2021 RUN 1 2 3 4 5 6 7 4:46 6:12 6:29 7:39 8:43 8:49 9:04 STABILIZED PERCOLATION RATE: 10 MINUTES /INCH * P9 12" DEEP 08/16/2021 RUN 1 2 3 4 5 6 22:29 23:59 38:10 39:31 40:37 41:48 STABILIZED PERCOLATION RATE: 42 MINUTES /INCH * P10 12" DEEP 08/16/2021 RUN 1 2 3 4 5 6 22:29 23:59 38:10 39:31 40:37 41:48 STABILIZED PERCOLATION RATE: 42 MINUTES /INCH * P10 12" DEEP 08/16/2021 RUN 1 2 3 4 5 6 7 8 13:03 26:28 27:50 29:10 30:21 31:35 32:48 23:10 STABILIZED PERCOLATION RATE: 23 MINUTES /INCH
SAMPIERI, PETER 280 FOREST RD ALKILL, NY 12586 ,SBL: 1-1-14 NOTE: NO WELLS WITH	<u>LOT #</u> 3	* P2 12" DEEP 08/13/2021 RUN 1 2 3 4 5 6 3:01 4:05 5:08 6:15 7:21 8:30 STABILIZED PERCOLATION RATE: 9 MINUTES /INCH * P6 12" DEEP 08/17/2021 RUN 1 2 3 4 5 6 7 20:50 21:38 27:14 28:17 29:36 30:41 31:52 STABILIZED PERCOLATION RATE: 31 MINUTES /INCH * P7 12" DEEP 08/16/2021 RUN 1 2 3 4 5 6 1:15 1:20 1:46 2:01 2:14 2:34 STABILIZED PERCOLATION RATE: 3 MINUTES /INCH
N B JR & ET SLOCUM -1-28.11	<u>LOT #4</u>	* P1 12" DEEP 08/13/2021 RUN 1 2 3 4 5 6 7 8 10:25 11:36 17:31 18:39 19:42 20:45 21:51 22:55 STABILIZED PERCOLATION RATE: 23 MINUTES /INCH * P3 12" DEEP 08/13/2021 RUN 1 2 3 4 5 6 7 RUN 1 2 3 4 5 6 7 RUN 1 2 3 4 5 6 7 4:04 4:20 5:07 6:10 7:11 7:15 7:45 STABILIZED PERCOLATION RATE: 8 MINUTES /INCH * P4 12" DEEP 08/13/2021 RUN 1 2 3 4 5 6 7 11:30 12:43 24:15 25:31 26:40 27:48 28:53 STABILIZED PERCOLATION RATE: 29 MINUTES /INCH * P5 12" DEEP 08/13/2021 RUN 1
FIRE IENT -28.12 DISTRIBUTION BOX PROPOSED SEPTIC RESERVE AREA		PROPERTY LINE EXISTING HOUSE EXISTING PROPERTY LINE PROPOSED PROPERTY LINE ADJOINING STONEWALL HOUSE PROPOSED ———————————————————————————————————
		EXISTING 2 FOOT CONTOURREV.:DATE:BY:DESCRIPTION:EXISTING 10 FOOT CONTOUR

	<u>DEEP TEST DATA</u> :	<u>SEPTIC DESIGN CRITERIA</u> :
8 9 10 8:14 10:19 11:41	 D11 72" DEEP 08/10/2021 0-6" TOPSOIL 6"-72" SILTY CLAY LOAM MOTTLING @42", NO WATER, NO ROCK D12 66" DEEP 08/10/2021 0-6" TOPSOIL 6"-66" SILTY CLAY LOAM MOTTLING @48", NO WATER, NO ROCK D13 56" DEEP 08/10/2021 0-6" TOPSOIL 6"-56" SILT LOAM MOTTLING @16"/28", NO WATER, NO ROCK D14 52" DEEP 08/10/2021 0-6" TOPSOIL 6"-32" SILT LOAM MOTTLING @38", NO WATER, NO ROCK 	1. NO. OF BEDROOMS- 3 2. SEPTIC TANK DESIGN-1,250 GAL 3. STABILIZED PERCOLATION RATE- 16-20 MIN 4. FLOW RATE (GALS /DAY)- 440 5. DESIGN LENGTHS: 2 ROWS OF 13 ELJEN UNITS(52'ROWs) = 104' total(79' REQUIRED) * 6. SHALLOW FILL SYSTEM 7. PUMP CHAMBER REQUIRED 8. CURTAIN DRAIN REQUIRED
8 23:10	 D8 50" DEEP 08/10/2021 0-6" TOPSOIL 6"-22" SILT LOAM W/ STONE 22"-50" CLAY LOAM MOTTLING @38", NO WATER, NO ROCK D9 64" DEEP 08/10/2021 0-6" TOPSOIL 6"-64" CLAY LOAM HARD PAN @20"/36", NO WATER, NO ROCK D10 78" DEEP 08/10/2021 0-6" TOPSOIL 6"-78" CLAY LOAM MOTTLING @24"/36", NO WATER, NO ROCK 	1. NO. OF BEDROOMS- 3 2. SEPTIC TANK DESIGN-1,250 GAL 3. STABILIZED PERCOLATION RATE- 31-45 MIN 4. FLOW RATE (GALS /DAY)- 440 5. DESIGN LENGTHS: 3 ROWS OF 11 ELJEN UNITS(44'ROWs) = 132' total(110' REQUIRED) * 6. SHALLOW FILL SYSTEM 7. PUMP CHAMBER REQUIRED 8. CURTAIN DRAIN REQUIRED
	 D2 52" DEEP 08/10/2021 0-6" TOPSOIL 6"-52" CLAY LOAM MOTTLING @18", NO WATER, NO ROCK D6 60" DEEP 08/10/2021 0-6" TOPSOIL 6"-60" CLAY LOAM HARD PAN @ 16"/26", NO WATER, NO ROCK D7 62" DEEP 08/10/2021 0-6" TOPSOIL 6"-62" CLAY LOAM MOTTLING @14"/28", NO WATER, NO ROCK 	1. NO. OF BEDROOMS- 3 2. SEPTIC TANK DESIGN-1,250 GAL 3. STABILIZED PERCOLATION RATE- 31-45 MIN 4. FLOW RATE (GALS /DAY)- 440 5. DESIGN LENGTHS: 3 ROWS OF 12 ELJEN UNITS(48'ROWs) = 144' total(110' REQUIRED) * 6. SHALLOW FILL SYSTEM 7. PUMP CHAMBER REQUIRED 8. CURTAIN DRAIN REQUIRED
8 22:55	 D1 60" DEEP 08/10/2021 0-8" TOPSOIL 8"-60" CLAY LOAM MOTTLING @15"/30", NO WATER, NO ROCK D3 54" DEEP 08/10/2021 0-8" TOPSOIL 8"-54" CLAY LOAM MOTTLING @15"/30", NO WATER, NO ROCK D4 50" DEEP 08/10/2021 0-6" TOPSOIL 6"-50" CLAY LOAM MOTTLING @13"/28", NO WATER, NO ROCK D5 60" DEEP 08/10/2021 0-6" TOPSOIL 6"-60" CLAY LOAM MOTTLING @13"/28", NO WATER, NO ROCK 	1. NO. OF BEDROOMS- 3 2. SEPTIC TANK DESIGN-1,250 GAL 3. STABILIZED PERCOLATION RATE- 31-45 MIN 4. FLOW RATE (GALS /DAY)- 440 5. DESIGN LENGTHS: 3 ROWS OF 12 ELJEN UNITS(48'ROWs) = 144' total(110' REQUIRED) * 6. SHALLOW FILL SYSTEM 7. PUMP CHAMBER REQUIRED 8. CURTAIN DRAIN REQUIRED

ENGINEER	TALCOTT ENGINEERING DESIGN PLLC				
	NE (F,	GARDNERTOWN ROAD WBURGH, NY 12550 (845)—569—8400 AX)(845)—569—4583 NTTDESIGN12@GMAIL.COM			
	<i>"FOREST P</i>	subdivision entit PARK SUBDIVI	SION"		
	231 FOREST ROAD (CO 23), SBL 1-1-12				
	TOWN OF NEWBURGH, ORANGE COUNTY, NY				
 CHARLES T. BROWN,P.E.	DATE SCALE 02/03/2022 1"=50'	JOB NUMBER 20310–KOE	sheet number 2 OF 4		



MUST FIRST CHECK FOR THE EXISTENCE OF UNDERGROUND UTILITY LINES AND CABLES. IF YOU OR YOUR CONTRACTOR DISRUPT ANY OF THESE LINES, THE RESULTS CAN BE DANGEROUS - AND COSTLY— TO EVERYONE. CALL BEFORE YOU DIG, TOLL FREE, 811

RE	VISIONS			
REV.:	DATE:	BY:	DESCRIPTION:	
				_

SEPTIC SYSTEM GENERAL NOTES:

- 1. ALL PORTIONS OF THE SEPTIC FIELD WILL BE A MINIMUM DISTANCE OF
- 200 FEET UP SLOPE AND 100 FEET DOWN SLOPE FROM ANY WELL. 2. SEPTIC TANK TO BE LOCATED A MINIMUM DISTANCE OF 10 FEET FROM
- ANY BUILDING OR PROPERTY LINE AND 50' FROM WELL. CELLAR DRAINS, ROOF DRAINS OR FOOTING DRAINS SHALL NOT BE
- DISCHARGED IN OR INTO THE VICINITY OF ABSORPTION FIELD.
- 4. NO SWIMMING POOLS, DRIVEWAYS, OR STRUCTURES THAT MAY COMPACT THE SOIL SHALL BE CONSTRUCTED OVER ANY PORTION OF THE ABSORPTION FIELD. 5. NO TRENCHES TO BE INSTALLED IN WET SOIL.
- 6. RAKE SIDES AND BOTTOM OF TRENCH PRIOR TO PLACING GRAVEL IN
- ABSORPTION TRENCH. 7. GROUT ALL PIPE PENETRATIONS TO CONC. SEPTIC TANK & DISTRIBUTION BOX.
- 8. DISTRIBUTION LINES ARE TO BE CAPPED.
- 9. THE PERIMETER OF THE ABSORPTION FIELD SHOULD BE GRADED TO DIVERT SURFACE WATER.
- 10. ALL NEWLY DISTURBED AREAS SHALL BE IMMEDIATELY STABILIZED UPON
- CONSTRUCTION COMPLETION USING GRASS SEED & MULCH. 11. NO SEWAGE SYSTEM SHALL BE PLACED WITHIN 100' OF ANY WATER COURSE OR 35' DRAINAGE DITCH.
- 12. ALL LAUNDRY AND KITCHEN WASTES SHALL BE DISCHARGED INTO SEWAGE SYSTEM. 13. BENDS SHALL BE USED WHEN ENTRANCE OR EXIT FROM SEPTIC TANK IS
- NOT APPROXIMATELY STRAIGHT. IF BENDS ARE USED AT POINTS OTHER THAN ENTRANCE OR EXIT POINTS, THEN A CLEANOUT IS REQUIRED. 14. THE DESIGN AND LOCATION OF THE SANITARY FACILITIES SHALL NOT BE
- CHANGED WITHOUT RESUBMISSION FOR APPROVAL 15. HEAVY EQUIPMENT SHALL BE KEPT OFF THE AREA OF THE ABSORPTION FIELDS EXCEPT DURING THE ACTUAL CONSTRUCTION. THERE SHALL BE NO UNNECESSARY MOVEMENT OF CONSTRUCTION EQUIPMENT IN THE
- ABSORPTION FIELD AREA BEFORE, DURING, OR AFTER CONSTRUCTION. 16. THIS SYSTEM WAS NOT DESIGNED TO ACCOMMODATE GARBAGE GRINDERS, JACUZZI TYPE SPA TUBS OVER 100 GALLONS, OR WATER CONDITIONERS. AS SUCH, THESE ITEMS SHALL NOT BE INSTALLED UNLESS THE SYSTEM IS REDESIGNED TO ACCOUNT FOR THESE.
- 17. THERE MUST BE AN UNINTERRUPTED POSITIVE SLOPE FROM THE SEPTIC TANK (OR ANY PUMPING OR DOSING CHAMBER) TO THE HOUSE, ALLOWING SEPTIC GASES TO DISCHARGE THROUGH THE STACK VENT.
- 18. THE PURCHASER OF THIS LOT SHALL BE PROVIDED WITH A COPY OF THE APPROVED PLANS AND AN ACCURATE AS-BUILT DRAWING OF ANY EXISTING SANITARY FACILITIES.
- 19. THE DESIGN ENGINEER WILL BE REQUIRED TO CERTIFY THE COMPLETED DISPOSAL FACILITY. 20. AN ASBUILT SURVEY AND CERTIFICATION SHALL BE PROVIDED TO THE TOWN OF NEWBURGH CODE ENFORCEMENT DEPARTMENT PRIOR TO ISSUANCE
- OF A CERTIFICATION OF OCCUPANCY.

<u>STANDARD_NOTES:</u>

THE DESIGN, CONSTRUCTION AND INSTALLATION SHALL BE IN ACCORDANCE WITH THIS PLAN AND GENERALLY ACCEPTED STANDARDS IN EFFECT AT THE TIME OF CONSTRUCTION WHICH INCLUDE:

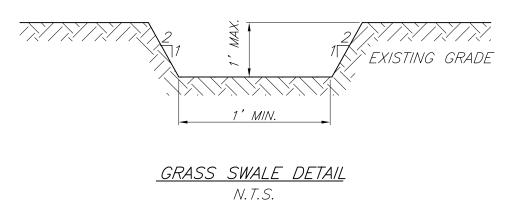
"APPENDIX 75-A, WASTE TREATMENT - INDIVIDUAL HOUSEHOLD SYSTEMS, NEW YORK STATE SANITARY CODE. "WASTE TREATMENT HANDBOOK, INDIVIDUAL HOUSEHOLD SYSTEMS, NEW YORK STATE DEPARTMENT OF HEALTH.'

"RURAL WATER SUPPLY, NEW YORK STATE DEPARTMENT OF HEALTH." "PLANNING THE SUBDIVISION AS PART OF THE TOTAL ENVIRONMENT, NEW YORK STATE DEPARTMENT OF HEALTH."

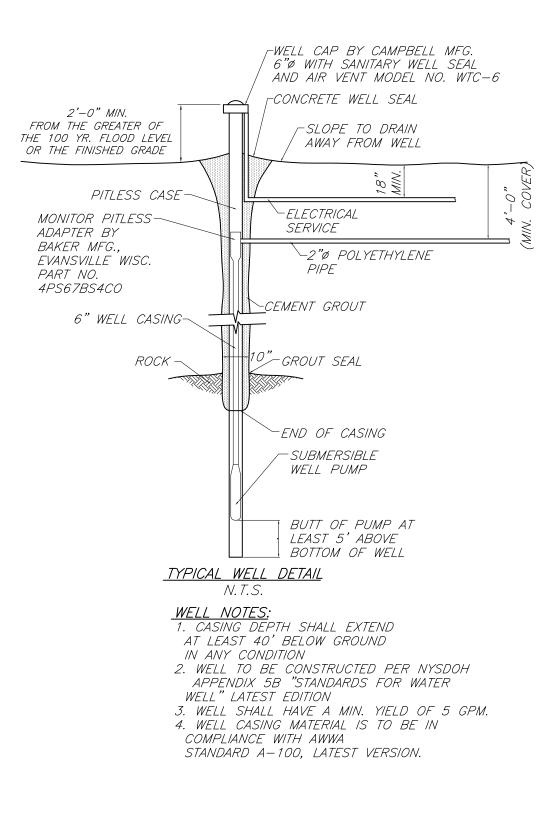
"THIS PLAN IS APPROVED AS MEETING THE APPROPRIATE AND APPLIED TECHNICAL STANDARDS. GUIDELINES. POLICIES AND PROCEDURES FOR ARRANGEMENT OF SEWAGE DISPOSAL AND TREATMENT AND WATER SUPPLY FACILITIES.

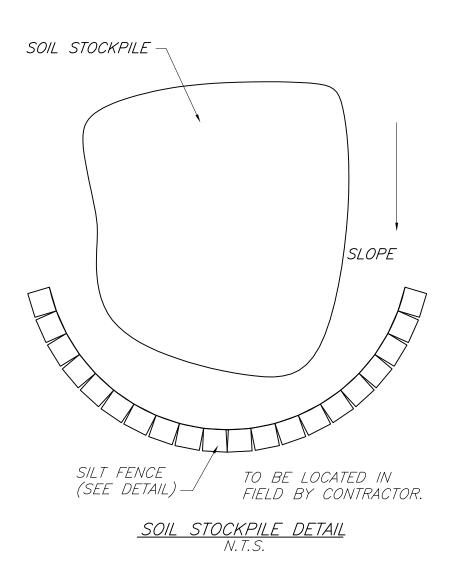
ALL WELLS AND S.D.S. EXISTING OR APPROVED WITHIN 200' OF THE PROPOSED WELLS AND S.D.S. ARE SHOWN ON THIS PLAN ALONG WITH ANY OTHER ENVIRONMENTAL HAZARDS IN THE AREA THAT MAY AFFECT THE DESIGN AND FUNCTIONAL ABILITY OF THE S.D.S. AND WELL. IT SHALL BE DEMONSTRATED BY THE CONTRACTOR TO THE CERTIFYING ENGINEER THAT THE SEPTIC TANK IS SEALED, WATER TIGHT AND ACCEPTABLE FOR USE. THIS SHALL REQUIRE, AS A MINIMUM, THE FILLING OF THE TANK WITH WATER TO OBSERVE IF IT IS IN FACT SEALED. WATERTIGHT AND ACCEPTABLE FOR USE. ALL PROPOSED WELLS AND SERVICE LINES ON THIS PLAN ARE ACCESSIBLE FOR INSTALLATION AND PLACEMENT.

TRENCH BOTTOMS TO BE SET LEVEL AND PARALLEL TO EXISTING CONTOURS. MAXIMUM DEPTH OF USABLE FILL PLUS 6" OF TOPSOIL SHALL NOT EXCEED 30".



ENGINEER	TALCO	OTT ENGI	VEERING DES	TIGN PLLC
		NE (FA	GARDNERTOWN ROAD WBURGH, NY 12550 (845)—569—8400 AX)(845)—569—4583 ITTDESIGN12@GMAIL.COM	
-		FOREST P	SUBDIVISION ENTIT ARK SUBDIVI DAD (CO 23), SBL	SION"
 -			RGH, ORANGE COU	
CHARLES T. BROWN,P.E.	DATE —	scale AS NOTED	JOB NUMBER 20310–KOE	sheet number 3 OF 4





CALL BEFORE YOU DIG.... IT'S THE LAW

WHETHER YOU'RE LAYING A FOUNDATION FOR A BUILDING OR PLANTING A TREE, YOU MUST FIRST CHECK FOR THE EXISTENCE OF UNDERGROUND UTILITY LINES AND CABLES. IF YOU OR YOUR CONTRACTOR DISRUPT ANY OF THESE LINES, THE RESULTS CAN BE DANGEROUS – AND COSTLY– TO EVERYONE. CALL BEFORE YOU DIG, TOLL FREE, <u>811</u> VEGETATION REQUIREMENTS

1.) SITE PREPARATION A. INSTALL NEEDED WATER AND EROSION CONTROL MEASURES AND BRING AREA TO BE SEEDED TO DESIRED GRADES USING A MINIMUM OF 4 IN. TOPSOIL. B. PREPARE SEEDRED BY LOOSENING SOIL TO A DEPTH OF 4-6 INCHES

B. PREPARE SEEDBED BY LOOSENING SOIL TO A DEPTH OF 4-6 INCHES. C. LIME TO A PH OF 6.5

E. FERTILIZE AS PER SOIL TEST OR, IF FERTILIZER MUST BE APPLIED BEFORE SOIL TEST RESULTS ARE RECEIVED, APPLY 850 POUNDS OF 5–10–10 OR EQUIVALENT PER ACRE (20 LBS/1,000 SQ. FT.)

F. INCORPORATE LIME AND FERTILIZER IN TOP 2-4 INCHES OF TOPSOIL. G. SMOOTH. REMOVE ALL STONES OVER 1 INCH IN DIAMETER, STICKS, AND FOREIGN MATTER FROM THE SURFACE. FIRM THE SEEDBED.

2.) PLANTING—SUNNY LOCATION.

FOLLOWING MIX AND RATES

USE A CULTIPACKER TYPE SEEDER IF POSSIBLE. SEED TO A DEPTH OF 1/8 TO 1/4 INCH. IF SEED IS TO BE BROADCAST, CULTIPACK OR ROLL AFTER SEEDING. IF HYDROSEEDED, LIME AND FERTILIZER MAY BE APPLIED THROUGH THE SEEDER AND ROLLING IS NOT PRACTICAL. SEED USING THE

<u>GRASS SEEDING CHART</u>

	SPECIES (% BY WEIGHT)	LBS./1,000SQ.FT	LBS./ACRE
-	65% KENTUCKY BLUEGRASS BLEND	2.0-2.6	85-114
	20% PERENNIAL RYEGRASS	0.6-0.8	26-35
	15% FINE FENSCUE	0.4-0.6	19-26
	TOTAL	3.0-4.0	1 <i>30—175</i>
	OR		
	100% TALL FENSCUE, TURF—TYPE, FINE LEAF	3.4-4.6	150-200
	,		

3.) WHEN USING THE CULTIPACKER OR BROADCAST SEED METHOD, MULCH USING SMALL GRAIN STRAW, APPLIED AT A RATE OF 2 TONS PER ACRE; AND ANCHOR WITH A NETTING OR TACKIFIER. HYDROSEED APPLICATIONS SHOULD INCLUDE MULCH, FERTILIZER AND SEED.

COMMON WHITE CLOVER CAN BE ADDED TO MIXTURES AT THE RATE OF 1-2 LBS/ACRE TO HELP MAINTAIN GREEN COLOR DURING THE DRY SUMMER PERIOD, HOWEVER, THEY WILL NOT WITHSTAND HEAVY TRAFFIC. FERTILIZING—FIRST YEAR, (SPRING SEEDLINGS) THREE TO FOUR WEEKS AFTER GERMINATION APPLY 1 POUND NITROGEN/1,000 SQUARE FEET USING A COMPLETE FERTILIZER WITH A 2-1-1 OR 4-1-3 RATIO OR AS RECOMMENDED BY SOIL TEST RESULTS. FOR SUMMER AND EARLY FALL SEEDINGS, APPLY AS ABOVE UNLESS AIR TEMPERATURES ARE ABOVE 85°F FOR EXTENDED PERIOD. WAIT UNTIL HEAT WAVE IS OVER TO FERTILIZE. FOR LATE FALL/ WINTER SEEDINGS, FERTILIZE IN SPRING. RESTRICT USE—NEW SEEDLINGS SHOULD BE PROTECTED FROM USE FOR ONE FULL YEAR TO ALLOW DEVELOPMENT OF A DENSE SOD WITH GOOD ROOT STRUCTURE

<u>CONSTRUCTION SCHEDULE FOR EACH LOT</u>

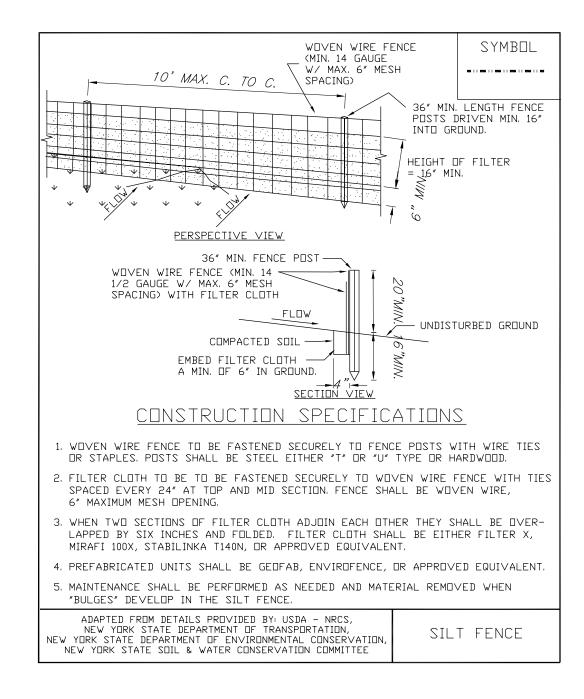
- 1. OBTAIN PLAN APPROVAL AND OTHER APPLICABLE PERMITS. 2. FLAG THE WORK LIMITS
- 3. HOLD PRE-CONSTRUCTION CONFERENCE AT LEAST ONE WEEK PRIOR TO STARTING CONSTRUCTION.
- 4. INSTALL TEMPORARY GRAVEL CONSTRUCTION ENTRANCE/EXIT.
- 5. INSTALL SILT FENCE
- 6. COMPLETE SITE CLEARING
- 7. ROUGH GRADE SITE, STOCKPILE TOPSOIL, INSTALL DRIVEWAY CULVERT
- 8. EXCAVATE FOR FOUNDATION
- 9. BUILD FOUNDATION
- 10. FRAME HOUSE
- 11. BACKFILL FOUNDATION

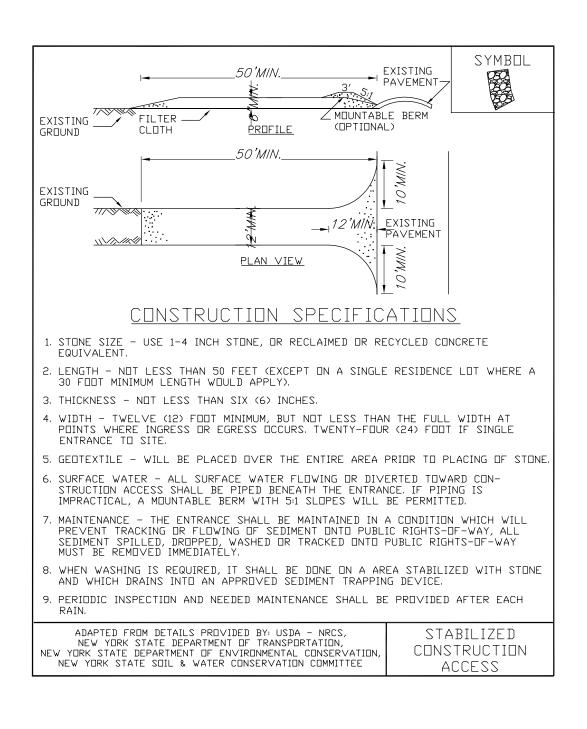
12. FINISH THE SLOPES AROUND BUILDINGS AS SOON AS ROUGH GRADING IS COMPLETE. LEAVE THE SURFACE SLIGHTLY

- ROUGHENED AND VEGETATE AND MULCH IMMEDIATELY.
- 13. COMPLETE FINAL GRADING FOR DRIVEWAY AND BUILDING. 14. AFTER THE SITE IS STABILIZED, REMOVE ALL TEMPORARY MEASURES AND INSTALL PERMANENT VEGETATION ON THE DISTURBED

AREAS. 15. ESTIMATED TIME BEFORE FINAL STABILIZATION--9 MONTHS.

RE	VISIONS			
REV.:	DATE:	BY:	DESCRIPTION	





ENGL	NEER	TALCOTT ENGINEERING DESIGN PLLC 1 GARDNERTOWN ROAD NEWBURGH, NY 12550 (845)-569-8400 (FAX)(845)-569-4583 TALCOTTDESIGN12@GMAIL.COM PROPOSED SUBDIVISION ENTITLED "FOREST PARK SUBDIVISION" 231 FOREST ROAD (C0 23), SBL 1-1-12 TOWN OF NEWBURGH, ORANGE COUNTY, NY				
CHARLES T.	BROWN,P.E.	DATE —	scale AS NOTED	job number 20310–KOE	sheet number 4 OF 4	