

MARK J. EDSALL, P.E., P.P. (NY, NJ & PA)
MICHAEL W. WEEKS, P.E. (NY, NJ & PA)
MICHAEL J. LAMOREAUX, P.E. (NY, NJ, PA, VT, VA & CT)
PATRICK J. HINES
LYLE R. SHUTE, P.E. LEED-AP (NY, NJ, PA)

Main Office 33 Airport Center Drive Suite 202 New Windsor, New York 12553

(845) 567-3100 fax: (845) 567-3232

e-mail: mheny@mhepc.com

Principal Emeritus: RICHARD D. McGOEY, P.E. (NY & PA) WILLIAM J. HAUSER, P.E. (NY, NJ & PA)

# TOWN OF NEWBURGH PLANNING BOARD TECHNICAL REVIEW COMMENTS

PROJECT: 317 NORTH PLANK ROAD SITE PLAN

PROJECT NO.: 18-23

PROJECT LOCATION: SECTION 35, BLOCK 3, LOT 6 & 7

REVIEW DATE: 14 DECEMBER 2018
MEETING DATE: 20 DECEMBER 2018
PROJECT REPRESENTATIVE: HUDSON LAND DESIGN

- 1. The subject project is identified as being served by an on site well. This lot is located in the Town of Newburgh's water district and should be required to connect to the Town's potable water system.
- 2. Section 195-18(4)(b) identifies that "Front Yards abutting all County and State highways shall be at least 60 feet in depth, except where majority of the existing buildings on either side of the road within 300 feet from the intersection of the nearest property line/street line are of a lesser average depth. In such a case, the front yard depth shall be 50 feet where the average of all lot depths within 300 feet, whichever is greater." Zoning variance would be requested from a minimum 50 feet and potentially 60 feet front yard setback.
- 3. The proposed conversion of the existing structure to an office building identifies several bulk requirements which will require ZBA approval:
  - A. Front yard identified as 40 ft. minimum where 10.1 ft. is provided.
  - B. Side yard identified as 15 ft. minimum where 10.1 ft. is provided.
- 4. Driveway access in compliance with NYSDOT requirements must be provided. NYSDOT review and approval of the driveway access and any utilities is required.
- 5. Deep test pits identify mottling at less than 48 inches in the soil profile. Mottling at these depths does not provide adequate soil depth for a conventional subsurface sanitary sewer disposal system. Additional soil testing should be performed in the area of the proposed sanitary sewer disposal system.
- 6. The septic design notes identify a 1,000 gallon septic tank while the detail sheet identify a 1,500 gallon septic tank.
  - Regional Office 111 Wheatfield Drive Suite 1 Milford, Pennsylvania 18337 570-296-2765 •



- 7. The Applicant's representative are requested to identify how access to the existing garage will take place from NYS Route 32. NYSDOT will most likely require existing access points to be closed off in favor of one commercial access.
- 8. NYSDOT minor highway access details should be added to the plans in compliance with DOT standard sheets.
- 9. Parking lot stripping must be in conformance with Town of Newburgh double stripping standards. Details should be modified.
- 10. Zoning Bulk compliance should be labeled on the Plan Sheets.
- 11. Curbing should be clearly identified on the plans. Planning Board's policies to have commercial parking lots defined with curbs.

Respectfully submitted,

McGoey, Hauser and Edsall Consulting Engineers, D.P.C.

Patrick J. Hines Principal PJH/kbw



Civil & Environmental Engineering Consultants 174 Main Street, Beacon, New York 12508 13 Chambers Street, Newburgh, New York 12550 Phone: 845-440-6926 Fax: 845-440-6637

www.HudsonLandDesign.com

December 10, 2018

Mr. John P. Ewasutyn, Chairman Town of Newburgh Planning Board 308 Gardnertown Road Newburgh, NY 12550

Re:

Site Plan Application
317 North Plank Road
Tax Parcels 35-3-7; 35-3-6
Town of Newburgh, New York
Newburgh Planning Board Job #: 2018-023

Dear Mr. Ewasutyn:

On behalf of the Applicant, Hudson Land Design (HLD) is pleased to present the above referenced project your board's consideration of Site Plan Approval. The 0.86 acre project area consists of two parcels, identified hereinafter as "317 North Plank Road" is located on the southwest side of New York State Route 32, and is within the Town of Newburgh's B-Business Park zoning district.

Parcel 35-3-6 contains a residential dwelling that most currently was used as a non-conforming yard equipment sales and service, and contains a two-car detached garage in the rear of the property. Parcel 35-3-7 is currently vacant. The proposal calls for redevelopment of the non-conforming residential dwelling into an office building. Providing adequate parking in conformance with the Town of Newburgh's standards will necessitate consolidating the two parcels into one.

Both parcels are located within the Town of Newburgh's water district; however, parcel 35-3-6 is currently served by a private well and sewage disposal system (SDS) and will continue to utilize the private well for water supply. The existing SDS has been evaluated and determined to be inadequate for the proposed use. Therefore, the SDS will be upgraded to provide adequate capacity for the proposed office. A new asphalt paved parking area will be provided on the east side of the building with new site lighting and ADA compliant access to the office building.

The following items are attached for our initial submission:

- Nineteen (19) copies of the Site Plan Application and all of its attachments;
- Four (4) checks for application and review fees including SEQRA EAF, Commercial Site Plan Application Fee; Lot Line Change and Public Hearing;
- Nineteen (19) copies of a Project Narrative, Short Form EAF, and water & sewer report, and
- Nineteen (19) copies of the Site Plan set.

Please note that four (4) copies of the above materials (excluding the fee checks) are being mailed directly to the following:

- Mike Donnelly, Esq. Planning Board Attorney;
- Patrick Hines Planning Board Engineering Consultant;
- Kenneth W. Wersted Planning Board Traffic Consultant, and
- Karen Arent Planning Board Landscape Consultant.

Please place this item on your next available planning board agenda. Should you have any questions, please feel free to contact me.

Sincerely,

Adam Gasparre Staff Engineer

## TOWN OF NEWBURGH PLANNING BOARD

APPLICATION PACKAGE

for

SUBDIVISIONS,

SITE PLANS,

LOT LINE CHANGES

And

SPECIAL EXCEPTION USE PERMITS

**Procedures and Requirements** 

**July 2013** 

TOWN OF NEWBURGH PLANNING BOARD
308 GARDNERTOWN ROAD
NEWBURGH, NEW YORK 12550
(845) 564-7804
fax: (845) 564-7802
planningboard@hvc.rr.com

#### TO WHOM IT MAY CONCERN:

This package of information and forms is provided at assist the applicant in the preparation of a submission of a site plan, subdivision, lot line change or special exception use permit to the Town of Newburgh Planning Board. In most cases the application will be prepared initially by a licensed professional engineer, architect, surveyor or land planner. Since in almost every case such professional will be required for the process, they should be retained as early as possible.

Procedurally, the applicant should contact the Planning Board to discuss the potential project and obtain the necessary forms and regulations.

The Zoning and Subdivision Regulations of the Town of Newburgh require that the applicant must present plans to the Secretary of the Planning Board. When your application is complete, it will be placed on the next AVAILABLE agenda. Submittals must be handed in to the Planning Board Secretary at least 10 days prior to the next meeting, but the date of the appearance at a meeting will be determined by the next available time slot, not necessarily the next meeting. You will be notified of the date, time and place of your meeting.

A minimum of FOURTEEN (14) sets of FOLDED PLANS for a major or minor subdivision or a site plan must be submitted with a COMPLETED application, and FIFTEEN (15) sets of plans must be submitted if plans need to be submitted to the Town of Newburgh Traffic Consultant. This completed application must include a LONG FORM OR FULL EAF for every project except lot line changes, 2 lot subdivisions under 3 acres or site plans impacting less than one acre, along with a NARRATIVE of the proposed project. The narrative should include the action being taken, the size of the parcel, what zone the parcel is in, the water and sewer information, any Zoning Board of Appeals relief needed, and whether the parcel is on a private or town road. Complex or unusual projects should be discussed in greater detail.

Following the first meeting before the Planning Board the applicant is required to send an Adjoiner Notice to property owners within 500 feet of the parcels in question (please see final page of the package for full instructions).

Upon initial review of a Short Form, the Planning Board may require specific additional environmental information or the preparation of a Long Form. Long Form part I should be completed by the applicant. The Board will review and may modify Part 2 prior to making a decision on the SEQRA aspect of the project.

All fees for consulting and professional services that the Planning Board incurs during the review of the applications will be the responsibility of the applicant. An advance deposit for these fees will be required and will be placed in an escrow account with the Town. If the escrow account falls below the 40% of the initial deposit, the applicant will be required to immediately make an additional deposit to the escrow account prior to any further review of the project application by the Planning Board.

Very truly yours,

JOHN P. EWASUTYN, Chairman Town of Newburgh Planning Board

#### TOWN OF NEWBURGH APPLICATION FOR SUBDIVISION/SITE PLAN REVIEW

RETURN TO: Town of Newburgh Planning Board 308 Gardnertown Road Newburgh, New York 12550

Name Address  Representative Phone Fax Email  4. Subdivision/Site Plan prepared by: Name Hudson Land Design, P.C. Address 174 Main Street Beacon. NY 12508  Phone/Fax 845-440-6926  5. Location of lands to be reviewed:	2.		s to be reviewed:
Phone 914-388-2193  3. Applicant Information (If different than owner):  Name Address  Representative Phone Fax Email  4. Subdivision/Site Plan prepared by: Name Hudson Land Design, P.C. Address  174 Main Street Beacon, NY 12508  Phone/Fax 845-440-6926  5. Location of lands to be reviewed:			
Phone 914-388-2193  3. Applicant Information (If different than owner):  Name Address  Representative Phone Fax Email  4. Subdivision/Site Plan prepared by: Name Hudson Land Design, P.C. Address 174 Main Street Beacon. NY 12508  Phone/Fax 845-440-6926  5. Location of lands to be reviewed:		Address	
3. Applicant Information (If different than owner):  Name Address  Representative Phone Fax Email  4. Subdivision/Site Plan prepared by: Name Hudson Land Design, P.C. Address 174 Main Street Beacon, NY 12508  Phone/Fax 845-440-6926  5. Location of lands to be reviewed:		953	
Name Address  Representative Phone Fax Email  4. Subdivision/Site Plan prepared by: Name Hudson Land Design, P.C. Address 174 Main Street Beacon. NY 12508  Phone/Fax 845-440-6926  5. Location of lands to be reviewed:		Phone	914-388-2193
Representative Phone Fax Email  4. Subdivision/Site Plan prepared by: Name Hudson Land Design, P.C. Address 174 Main Street Beacon, NY 12508  Phone/Fax 845-440-6926  5. Location of lands to be reviewed:	3.	Name	
Representative Phone Fax Email  4. Subdivision/Site Plan prepared by: Name Hudson Land Design, P.C. Address 174 Main Street Beacon, NY 12508  Phone/Fax 845-440-6926  5. Location of lands to be reviewed:		Address	·
Representative Phone Fax Email  4. Subdivision/Site Plan prepared by: Name Hudson Land Design, P.C. Address 174 Main Street Beacon, NY 12508  Phone/Fax 845-440-6926  5. Location of lands to be reviewed:			
Phone Fax Email  4. Subdivision/Site Plan prepared by: Name Hudson Land Design, P.C. Address 174 Main Street Beacon, NY 12508  Phone/Fax 845-440-6926  5. Location of lands to be reviewed:		Representativ	
Fax Email  4. Subdivision/Site Plan prepared by: Name Hudson Land Design, P.C. Address 174 Main Street Beacon, NY 12508  Phone/Fax 845-440-6926  5. Location of lands to be reviewed:			
4. Subdivision/Site Plan prepared by:  Name Hudson Land Design, P.C. Address 174 Main Street Beacon, NY 12508  Phone/Fax 845-440-6926  5. Location of lands to be reviewed:		Fax	
Name Hudson Land Design, P.C. Address 174 Main Street Beacon, NY 12508  Phone/Fax 845-440-6926  5. Location of lands to be reviewed:		Email	**************************************
Phone/Fax 845-440-6926  5. Location of lands to be reviewed:	4.	Name	Hudson Land Design, P.C.
Phone/Fax 845-440-6926  5. Location of lands to be reviewed:		Address	174 Main Street
Phone/Fax 845-440-6926  5. Location of lands to be reviewed:		• •	Beacon, NY 12508
		Phone/Fax	
OT HOUTH BLIK NOSO, NEWBURGH, NY 12000	5.	Location of land	ls to be reviewed: rth Plank Road, Newburgh, NY 12550
6. Zone B Fire District Town of Newburgh		Zone B	Fire District Town of Newburgh

	Number of existing	ng lots	2	Numbe	r of pr	oposed lo	ts	1
	Lot line change	Lot C	onsolidation	n will be reque	sted			
	Site plan review	Site	Plan Appro	val				
	Clearing and gra							
	Other		N/A					
	E PROJECT  Easements or other	restrictio	ans an nr	onertv:				
	Easements or other (Describe general		_				·	
9.	Easements or other	reby req	uests app	None proval by the	ne Plan pearan	ce on an a	ard of	the abo

<u>NOTE:</u> If property abuts and has its access to a County or State Highway or road, the following information must be placed on the subdivision map or site plan: entrance location, entrance profile, sizing of pipe (minimum length of pipe to be 24 feet).

The applicant will also be required to submit an additional set of plans, narrative letter and EAF if referral to the Orange County Planning Department is required under General Municipal Law Section 239.

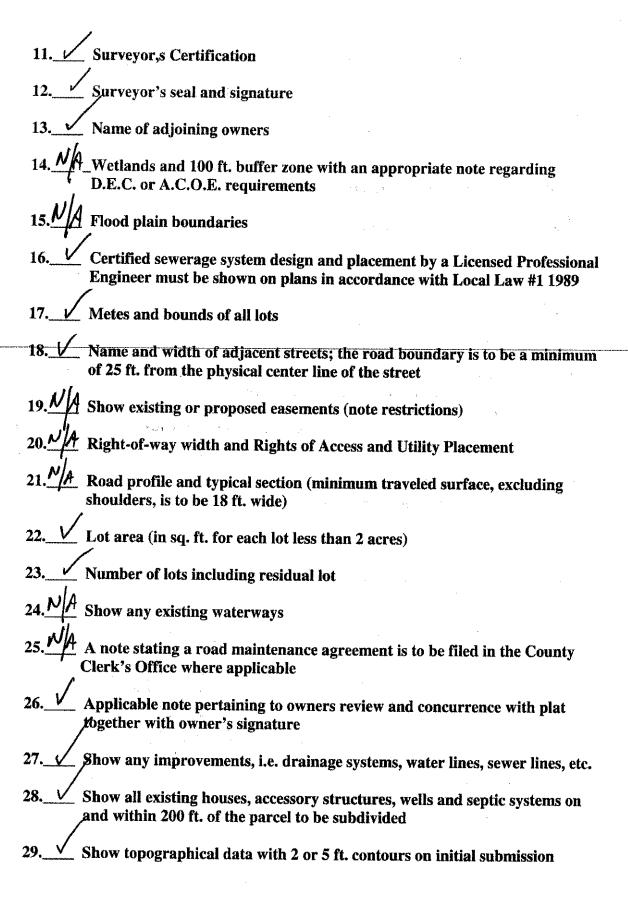
### TOWN OF NEWBURGH PLANNING BOARD

317 North Plank Road

#### PROJECT NAME

### CHECKLIST FOR MAJOR/MINOR SUBDIVISION AND/OR SITE PLAN

I. The following items shall be submitted with a COMPLETED Planning B Application Form.	oard
1. Environmental Assessment Form As Required	·.
2. Proxy Statement	,
3. Application Fees	
4. Completed Checklist (Automatic rejection of application without che	eklist)
II. The following checklist items shall be incorporated on the Subdivision Placed on the Planning Board Agent Non-submittal of the checklist will result in application rejection.	lat or ida.
2. 1011 DEPORTED OF THE CHECKIST WIN TESUIT IN APPRICATION TEJECTION.	
1. V Name and address of applicant	
2. Name and address of owner (if different from applicant)	- 1, - 3 <sub>2</sub>
3. Subdivision or Site Plan and Location	
4. Tax Map Data (Section-Block-Lot)	
5. Location map at a scale of 1" = 2,000 ft. or less on a tax map or USC base only with property outlined	GS map
6. Zoning table showing what is required in the particular zone and what applicant is proposing. A table is to be provided for each proposed le	at ot
7. Show zoning boundary if any portion of proposed site is within or ad to a different zone	jacent
8 Date of plan preparation and/or plan revisions	
9. Scale the plan is drawn to (Max 1" = 100')	
10. North Arrow pointing generally up	



30 Indicate any refere	ence to a previous subdivision, i.e. filed map number,
date and previous	lot number
31. If a private road, To the plan that no tow specs) is to be furnis	own Board approval of name is required, and notes on on services will be provided and a street sign (per town shed and installed
32. Number of acres to	be cleared or timber harvested
33. Me Estimated or know from the site	n cubic yards of material to be excavated and removed
34. NA Estimated or know	n cubic yards of fill required
35. V The amount of grad to readiness	ding expected or known to be required to bring the site
36. Type and amount of strip of wetlands or in sq. ft. or cubic yar	f site preparation which falls within the 100 ft. buffer within the Critical Environmental Area. Please explain rds.
37. Any amount of site process on the site. Pl	preparation within a 100 year floodplain or any water lease explain in sq. ft. or cubic yards.
1	
38. List of property own attached statement).	ers within 500 feet of all parcels to be developed (see
The plan for the proposed st	abdivision or site has been prepared in accordance with
this checklist.	
19	By:
	Date: 10/31/18
This list is designed to be a m	wide ONE V. The Town of National Disease of

This list is designed to be a guide ONLY. The Town of Newburgh Planning Board may require additional notes or revisions prior to granting approval.

Prepared (insert date):

#### STATEMENT TO APPLICANTS

#### RE: TOWN OF NEWBURGH CLEARING AND GRADING LAW

The Town of Newburgh Clearing and Grading Control Law requires a separate permit for most site preparation activities, including clearing, grading, tree cutting, excavating and filling. Site preparation activities performed following site plan or subdivision approval by the Planning Board may by exempt from the permit application, public hearing, fee and bonding requirements of the law provided the subdivision or site plan application has been reviewed for conformance with the clearing and grading law and the approval conditioned on compliance with the standards set forth in the law. Completion of the attached form will enable the Planning Board to review your application for conformance with the law's requirements. In the event it is not completed you many be required to apply for a separated permit for your site preparation activities. A sediment and erosion control plan and a plan showing the areas to be cleared, filled, graded or subjected to tree cutting, the types of vegetation affected and the proposed disposition of the destroyed vegetation must accompany the form. A SEQRA long form or full EAF should be utilized to discuss any environmental impacts and must accompany the application.

## TOWN OF NEWBURGH APPLICATION FOR CLEARING AND GRADING

Name of applicant:			
Name of owner on premises:			
Address of owner:			
Telephone number of owner:			
Telephone number of applicant:			
State whether applicant is owner, lessee,	agent, architect	, engineer	or contractor:
Location of land on which proposed wor	•		•
		· · · · · · · · · · · · · · · · · · ·	· · · · · · · · · · · · · · · · · · ·
Section: Block:	•		
Zoning District of Property:	•		•
Area of lot to be cleared or graded:		*	
Proposed completion of date:			
Name of contractor/agent, if different the			
Address:			
Telephone number:			
Date of Planning Board Approval:			
I hereby agree to hold the Town of Newb	*		
from the proposed activity.			
Signature of owner:		Date:	
Signature of applicant (if different than o			
TOWN ACTION:			
Examined:	20		
Approved:			•
Disapproved:	20		

#### FEE LAW SUMMARY

#### PENDING APPLICATIONS

All applicants with matters pending before the Planning Board as of the effective date of this local law shall be required to post as escrow in the manner and upon the terms and conditions set forth below:

- (a) The Planning Board, in consultation with the applicant, shall compute the amount of the escrow to be posted with the Town. Such amount shall be reasonably related to the costs attendant to the Town's review of the application as of the effective date of this local law. Under no circumstances shall the escrow include amounts attributable to any costs incurred by the Town prior to the effective date of this local law.
- (b) Once computed and established by Resolution of the Planning Board, the applicant shall, within fifteen (15) days of said resolution, post escrow fees with the Secretary of the Planning Board. Failure to deliver the said escrow fees may result in delay of the further processing of the application.

#### **SEVERABILITY**

In the event a court of law determined that any provision of this chapter is unenforceable, then only that provision shall be affected and all other provisions shall be fully enforceable.

#### **EFFECTIVE DATE:**

This local law shall take effect immediately upon filing in the Office of the Secretary of State.

#### FEE ACKNOWLEDGEMENT

The town of Newburgh Municipal Code sets forth the schedule of fees for applications to the Planning Board. The signing of this application indicates your acknowledgement of responsibility for payment of these fees to the Planning Board for review of this application, including, but not limited to escrow fees for professional services (planner/consultant, engineering, legal), public hearing and site inspection. Applicant's submissions and resubmissions are not complete and will not be considered by the planning board or placed upon its agenda unless all outstanding fees have been paid. Fees incurred after the stamping of plans will remain the responsibility of the applicant prior to approval of a building permit or certificate of occupancy. Fee schedules are available from the Planning Board Secretary and are on the Town's website.

Shawn Jackson	
APPLICANT'S NAME (printed)	······································
APPLICANTS GIGNATURE	

10/31/2018

DATE

Note: if the property abuts and has access to a County or State Highway or road, the following information must be place on the subdivision map: entrance location, entrance profile, sizing of drainage pipe (minimum length of pipe to be twenty-four (24) feet).

#### **PROXY**

(OWNER) Shawn Jackson, DE	EPOSES AND SAYS THAT HE/SHE
RESIDES AT 205 Conflicticle	Hill Rd. Newburgh NY 12580
RESIDES AT 205 Confliction IN THE COUNTY OF Orange	
AND STATE OF New York	
AND THAT HE/SHE IS THE OWNER IN	FEE OF
Parcel IDs: 35-6-6 and 35-6-7	
WHICH IS THE PREMISES DESCRIBED	IN THE FOREGOING
APPLICATION AS DESCRIBED THERE	IN TO THE TOWN OF NEWBURGH
PLANNING BOARD AND Michael A. Bodendor	f P.E. and Adam Gasparre IS AUTHORIZED
TO REPRESENT THEM AT MEETINGS	OF SAID BOARD.
DATED: 10/31/2018	OWNERS SIGNATURE
	Shawn Jackson
	OWNERS NAME (printed)
NAMES OF ADDITIONAL REPRESENTATIVES	WITNESS' SIGNATURE
×	WITNESS' NAME (printed)

## PLANNING BOARD DISCLAIMER STATEMENT TO APPLICANTS

The applicant is advised that the Town of Newburgh Municipal Code, which contains the Town's Zoning Law, is subject to amendment. Submission of an application to this Board does not grant the applicant any right to continued review under the Code's current standards and requirements. It is possible that the applicant will be required to meet changed standards or new Code requirements made while the application is pending.

An approval by this Board does not constitute permission, nor grant any right to connect to or use municipal services such as sewer, water or roads. It is the applicant's responsibility to apply for and obtain the Town of Newburgh and other agency approvals not within this Board's authority to grant.

The applicant hereby acknowledges, consents, and agrees to the above.

10 31 2018 DATED SHAWN SACKSON

APPLICANT'S NAME (printed)

APPLICANT'S SIGNATURE

## DISCLOSURE ADDENDUM STATEMENT TO APPLICATION, PETITION AND REQUEST

Mindful of the provisions of Section 809 of the General Municipal Law of the State of New York, and of the Penal provisions thereof as well, the undersigned applicant states that no State Officer, Officer or Employee of the Town of Newburgh, or Orange County, has any interest, financial or otherwise, in this application or with, or in the applicant as defined in said Statute, except the following person or persons who is or are represented to have only the following type of interest, in the nature and to the extent hereinafter indicated:

X	_ NONE
	NAME, ADDRESS, RELATIONSHIP OR INTEREST (financial or otherwise)
application an	isclosure addendum statement is annexed to and made a part of the petition, d request made by the undersigned applicant to the following Board or Town of Newburgh.
X	TOWN BOARD PLANNING BOARD ZONING BOARD OF APPEALS ZONING ENFORCEMENT OFFICER BUILDING INSPECTOR OTHER
10 31 /2 DATI	
	CORPORATE OR PARTNERSHIP APPLICANT
	BY:(Pres.) (Partner) (Vice-Pres.) (Sec.) (Treas.)

#### AGRICULTURAL NOTE

(Required to be placed on all plans where property lies within 500 feet of land in active agricultural production or operation)

Property adjacent to lots (1) is in active agricultural operation and production and residents must be aware that such property is protected by New York State "Right to Farm Laws" as regulated by the Department of Agriculture and Markets. From time to time during and prior to the normal growing season land and crops may be sprayed from the ground or by air, manure may be applied, and periodic noise may occur from machinery operation at various times throughout the day. Residents should be aware of this action by the adjacent property owners.

(1) Specific lots adjacent to the active farming area which are impacted shall be inserted in this space.

#### AGRICULTURAL DATA STATEMENT

(Required pursuant to Agricultural and Markets Law §305-a for applications for site plan approvals, use variances and subdivision approvals that will occur on property within a County Agricultural District containing an active farm operation or on property with boundaries within five hundred feet of an active farm operation located in a County Agricultural District)

Name and address of the a	pplicant:
	d project:
	roject:
Name(s) and address(es) of	fany owner(s) of land within a County Agricultural
District containing active fa	arming operations and located within five hundred feet of
the boundary of the projec	t property:
<del>"</del> .	owing the site of the proposed project relative to the rm operations must be attached to this form.
APPLICANT'S SIGNAT	TURE
DATE	

#### **ARCHITECTURAL REVIEW**

The Town of Newburgh Planning Board had been authorized to act as the Architectural Review Board for all: site plans, projects involving ten or more dwelling units, and any construction that would affect the character of a neighborhood under Section §185-59 of the Town Code (Zoning Law).

In order to perform this task, at some point prior to final approval, the applicant shall provide the Planning Board with elevations of buildings for all sides and a written (separately or on drawings) description of the materials, colors and textures to be used in construction. Plans shall also include topographical information and any screening of portions of the buildings, either existing or proposed.

Samples of the material and colors to be used shall either be submitted to the Planning Board or brought to the meeting at which architectural review will be discussed.

## ARCHITECTURAL REVIEW FORM TOWN OF NEWBURGH PLANNING BOARD

DATE	
NAME	OF PROJECT:
The ap	plicant is to submit in writing the following items prior to signing of the si
EXTE	RIOR FINISH (skin of the building):
	Type (steel, wood, block, split block, etc.)
COLO	R OF THE EXTERIOR OF BUILDING:
ACCE	NT TRIM:
	Location:
	Color:
	Type (material):
PARAF	PET (all roof top mechanicals are to be screened on all four sides):
ROOF:	
	Type (gabled, flat, etc.):
	Material (shingles, metal, tar & sand, etc.):
	Color:

	Color (also trim	if different)	) <b>:</b>				
	Туре:	·		··			
						*	
DOORS	•						N.
	Color:						· · · · · · · · · · · · · · · · · · ·
	Type (if differen	t than stand	lard door ei	ntrée):		14. 1 No. 27. 2	Biff y a street
SIGN:					•		*** 480
	Color:		CC.				·····
	Material:		<u> </u>				
	Square footage o	f signage of	site:				
					•		
<u> </u>							
Please p	rint name and title	e (owner, ag	ent, builder	r, superint	enden	of job, et	tc.)
						. **	
······································			*	•			
	e					engalike di	

#### LIST OF ADJACENT PROPERTY OWNERS

Within ten business days following the applicant's first appearance before the Planning Board, the applicant shall forward a letter prepared by the Planning Board or an authorized agent of the Planning Board to all property owners within 500 feet of the land involved in the application, as the names of such owners appear on the last completed assessment roll of the Town, notifying the property owners of the receipt of the plat and application, by first class mail. The list of property owners shall be provided to the applicant from the Planning Board, through the Town Assessor's office. The applicant shall thereafter submit a duly executed, notarized affidavit of mailing to the Planning Board. Further appearances before the Planning Board shall be prohibited until an affidavit meeting the requirements has been delivered. In the event a modification to an application proposes an increase in the number of lots or the relocation of a proposed road or drainage basin to a location adjacent to an adjoining property, then a supplementary letter shall be required to be forwarded in the same manner advising of the modification.

# NORTH PLANK HOLDINGS, LLC ENVIRONMENTAL ASSESSMENT FORM

#### **APPLICATION FOR SITE PLAN APPROVAL**

**FOR 317 NORTH PLANK ROAD** 

For Property Located at:

317 North Plank Road (NYS Rt. 32)

Newburgh, NY

#### **SUBMITTED TO:**

TOWN OF NEWBURGH PLANNING BOARD NEWBURGH PLANNING BOARD JOB #: 2018-023

December 10, 2018

#### **CONTRIBUTORS**

Applicant:

North Plank Holdings, LLC

PO Box 321

Marlboro, NY 12542

Civil Engineer:

**Hudson Land Design** 

174 Main Street

Beacon, NY 12508

Surveyor:

**TEC Land Surveying PC** 

15 Tioronda Ave. Beacon, NY 12508

#### **TABLE OF CONTENTS**

- 1. Development Plan Overview and Description
- 2. Short Environmental Assessment Form; Part 1
- 3. Water and Sewer Report

## **Development Plan Overview and Description**

# Site Plan Approval Application by North Plank Holdings, LLC, for Property Located on the Southwest Side of North Plank Road in the Town of Newburgh, Orange County, NY

#### **Project Description**

This 0.86 acre project area consists of two parcels, identified herein as "317 North Plank Road" is located on the southwest side of New York State Route 32, is in the Town of Newburgh, NY and is further identified as tax parcels: 35-3-6 and 35-3-7.

Parcel 35-3-6 contains a residential dwelling that most currently was used as a non-conforming yard equipment sales and service, and a two-car detached garage in the rear of the property. Parcel 35-3-7 is currently vacant. The proposal calls for re-development of the non-conforming residential dwelling into an office building. Providing adequate parking in conformance with the Town of Newburgh's standards will necessitate consolidating the two parcels into one.

Both parcels are located within the Town of Newburgh's water district; however, parcel 35-3-6 is currently served by a private well and sewage disposal system (SDS) and will continue to utilize the private well for water supply. The existing SDS has been evaluated and determined to be inadequate for the proposed use. Therefore, the SDS will be upgraded to provide adequate capacity for the proposed office. A new asphalt paved parking area will be provided on the east side of the building with new site lighting and ADA compliant access to the office building.

#### Zoning

Both parcels are located within the B Business Park zoning district. Consequently, the development proposed and described herein is permitted as-of-right, subject to site plan approval from the Town of Newburgh planning board.

#### **Storm Water**

As site disturbance will not exceed 1-acre when the parcels are built out, a full Stormwater Pollution Prevention Plan (SWPPP) is not required to be prepared per state or Town requirements. There is a large paved area along the frontage of both parcels. Therefore, the increase in impervious as a result of the re-development is minor. The parking area has been graded such that the stormwater runoff generated from the parking area will flow in a sheet flow condition into a proposed gravel diaphragm which is designed to catch sediment before sheet flowing through the rear yard. An erosion and sediment control plan will be developed for the site.

#### **Water Supply**

At full build-out, the project is expected to require 96 gallons of water per day for normal office use. It is proposed to continue to utilize the existing well for water supply as the flow for office use is relatively low.

#### Sewage Disposal System (SDS)

At full build-out, the project is expected to generate 96 gallons of wastewater per day. The project is not located within an established sewer district; therefore, a conventional sewage disposal system has been designed for 12 employees @ 12gpd/employee. Soil tests were conducted in the vicinity of the proposed sewage disposal system which were favorable for a conventional SDS. The SDS will consist of a 1,000-gallon pre-cast concrete septic tank, followed by a 5-outlet pre-cast concrete distribution box and finally 2-4" perforated PVC laterals at 50 feet each for a total of 100 linear feet.

The following table provides estimated water usage/wastewater generation at full buildout of the project, according to the NYSDEC *Design Standards for Wastewater Treatment Works*, 2014.

Use	Flow Rate	Daily Water Usage/Wastewater Generation
8 employees	15 gpd per employee	*96 gpd
TOTAL		96 gpd

<sup>\*</sup>The use of water saving fixtures allows for a 20% reduction in flows from 120 to 96 gallons per day.

#### Parking and Access

The Town of Newburgh requires 1 parking space per 200 sqft of office space per code §185-13C (b), and sufficient parking for all truck, truck trailers and truck tractors being stored or serviced. The 1,570 sqft office space will require 8 parking spaces under this scenario. Attachment 2, Code 716 of zoning code §185, requires 7 parking spaces. The proposed project is expected to result in 8 employees; therefore, the site plan provides a total of 9 permanent passenger vehicle parking spaces – two existing spaces in front of the existing garage, and 7 new spaces on the east side of the building.

The site gains access from NYS Route 32 which is under the jurisdiction of the NYSDOT. Therefore, the proposed action will require a NYSDOT minor commercial entrance. The entire frontage of the site is existing asphalt; therefore, it is proposed to provide paint striping of the limits of the entrance to delineate it in order to channelize vehicles into the proposed parking area.

#### **Anticipated Trip Generation**

Average domestic vehicular trips for 8 office employees amounts to 53 trips per day on weekdays and 31 trips on weekends per Code 710 within ITE. This increased trip generation is not expected to have a negative impact on Route 32 or other roads in the area.

#### **Lot Consolidation**

The two lots will be consolidated into one lot for the proposed action. The resultant single lot area will be +/- 0.89 ac..

#### **Summary**

The development proposed under this application, as further described herein and in the attached Environmental Assessment Forms and associated reports, would allow for the development of the site to accommodate renovation of a 1,570 sqft building along with paved parking areas. The proposed use fits in with the Business Zoning District designation of the parcel with its close proximity to State Routes 32 and 300.

#### Short Environmental Assessment Form Part 1 - Project Information

#### **Instructions for Completing**

Part 1 - Project Information. The applicant or project sponsor is responsible for the completion of Part 1. Responses become part of the application for approval or funding, are subject to public review, and may be subject to further verification. Complete Part 1 based on information currently available. If additional research or investigation would be needed to fully respond to any item, please answer as thoroughly as possible based on current information.

Complete all items in Part 1. You may also provide any additional information which you believe will be needed by or useful to the lead agency; attach additional pages as necessary to supplement any item.

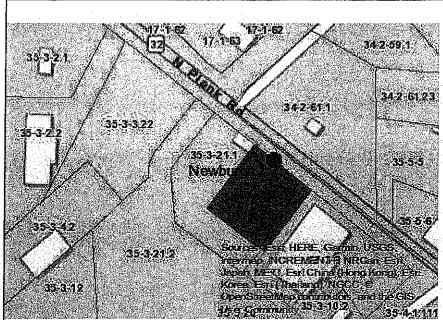
Part 1 - Project and Sponsor Information		· materialisms			
North Plank Holdings LLC					
Name of Action or Project:					
317 North Plank Road					
Project Location (describe, and attach a location map):	· · · · · · · · · · · · · · · · · · · ·	HERBOURNIE - III.			
317 North Plank Road, Newburgh, NY 12550					
Brief Description of Proposed Action:		поличителни поличини			
Renovation of existing residential building into an office building to serve a construction System will be required to accommodate the change of use. Lot consolidation will be prothe applicant to accommodate a compliant parking area for the office building.	company oposed f	y. Redesign of the existin or the two parcels (35-3-6	g Sew 6 and 3	age Dis <b>r</b> 35-3-7)o	oosal wned by
Name of Applicant or Sponsor:	Telepl	hone: 914-388-2193			
North Plank Holdings LLC (Shawn Jackson - President)	E-Mail: woodys_construction@hotmail.com				
Address:		"Todaya_oman donorn	<u> </u>	iaii,00111	
PO Box 321					
City/PO:		State:	Zip	Code:	
Mariboro		New York	1254	12	
1. Does the proposed action only involve the legislative adoption of a plan, leadministrative rule, or regulation?  If Yes, attach a narrative description of the intent of the proposed action and may be affected in the municipality and proceed to Part 2. If no, continue to	the env	ironmental resources t	that	NO V	YES
2. Does the proposed action require a permit, approval or funding from any	other go	overnmental Agency?		NO	YES
If Yes, list agency(s) name and permit or approval:  T/o Newburgh Planning Board - Lot Consolidation and Site Plan Approval		j	***************************************	<b>✓</b>	
3.a. Total acreage of the site of the proposed action?  b. Total acreage to be physically disturbed?  c. Total acreage (project site and any contiguous properties) owned or controlled by the applicant or project sponsor?	0.2	acres acres			
4. Check all land uses that occur on, adjoining and near the proposed action.  ☐ Urban ☐ Rural (non-agriculture) ☐ Industrial ☑ Commo ☐ Forest ☐ Agriculture ☐ Aquatic ☐ Other (some of the proposed action).	ercial	☑Residential (suburl	ban)		-

C To the averaged action	NO	YES	N/A
5. Is the proposed action, a. A permitted use under the zoning regulations?			IVA
			<del>                                     </del>
b. Consistent with the adopted comprehensive plan?			
6. Is the proposed action consistent with the predominant character of the existing built or natural		NO	YES
landscape?		<u>  [</u>	V
7. Is the site of the proposed action located in, or does it adjoin, a state listed Critical Environmental Ar	ea?	NO	YES
If Yes, identify:			
8. a. Will the proposed action result in a substantial increase in traffic above present levels?		NO	YES
a. Will the proposed action result in a substantial increase in tractic above present levels:			
b. Are public transportation service(s) available at or near the site of the proposed action?			
			V
c. Are any pedestrian accommodations or bicycle routes available on or near site of the proposed act	ion?		V
9. Does the proposed action meet or exceed the state energy code requirements?		NO	YES
If the proposed action will exceed requirements, describe design features and technologies:  The proposed project will meet state energy codes.			V
The proposed project will meet state energy codes.			
10. Will the proposed action connect to an existing public/private water supply?		NO	YES
TO 37 7 7 7 4 40 10 11 11			
If No, describe method for providing potable water:  The project will continue to use an existing well on the property.			Ш
		-	****
11. Will the proposed action connect to existing wastewater utilities?		NO	YES
If No, describe method for providing wastewater treatment:			
Private sewage disposal system			
12. a. Does the site contain a structure that is listed on either the State or National Register of Historic		NO	YES
Places?			
b. Is the proposed action located in an archeological sensitive area?		1	
13. a. Does any portion of the site of the proposed action, or lands adjoining the proposed action, contain	1	NO	YES
wetlands or other waterbodies regulated by a federal, state or local agency?			<b>V</b>
See attached NWI map. The closest wetland is +/- 370 LF from southern site boundary.  b. Would the proposed action physically alter, or encroach into, any existing wetland or waterbody?			
If Yes, identify the wetland or waterbody and extent of alterations in square feet or acres:			241678532-75
		18 47 A	
14. Identify the typical habitat types that occur on, or are likely to be found on the project site. Check a		apply:	
☐ Shoreline ☐ Forest ☐ Agricultural/grasslands ☐ Early mid-succession	onal	-	
☐ Wetland ☐ Urban ☑ Suburban		1	77770
15. Does the site of the proposed action contain any species of animal, or associated habitats, listed		NO	YES
by the State or Federal government as threatened or endangered?			
16. Is the project site located in the 100 year flood plain?		NO	YES
17. Will the proposed action create storm water discharge, either from point or non-point sources?	•	NO	YES
If Yes,  a. Will storm water discharges flow to adjacent properties? (1)  NO VES			$  \mathbf{V}  $
		255/25780	
b. Will storm water discharges be directed to established conveyance systems (runoff and storm drain If Yes, briefly describe:	s)?		
If Yes, briefly describe: YES			
		<ul><li>事業的等等等。</li></ul>	A(N)第1万寸

<sup>(1)</sup> Stormwater from the site currently flows to the south onto adjacent properties. The runoff from the proposed redevelopment will continue to flow to the south.

Page 2 of 3

18. Does the proposed action include construction or other activities that result in the impoundment of water or other liquids (e.g. retention pond, waste lagoon, dam)?	NO	YES
If Yes, explain purpose and size:		
19. Has the site of the proposed action or an adjoining property been the location of an active or closed solid waste management facility?	NO	YES
If Yes, describe:	V	
20. Has the site of the proposed action or an adjoining property been the subject of remediation (ongoing or completed) for hazardous waste?	NO	YES
If Yes, describe:	V	
I AFFIRM THAT THE INFORMATION PROVIDED ABOVE IS TRUE AND ACCURATE TO THE I KNOWLEDGE	BEST O	F MY
Applicant/sponsor pame: Shawn Jackson  Date: 10   31   2018		······



**Disclaimer:** The EAF Mapper is a screening tool intended to assist project sponsors and reviewing agencies in preparing an environmental assessment form (EAF). Not all questions asked in the EAF are answered by the EAF Mapper. Additional information on any EAF question can be obtained by consulting the EAF Workbooks. Although the EAF Mapper provides the most up-to-date digital data available to DEC, you may also need to contact local or other data sources in order to obtain data not provided by the Mapper. Digital data is not a substitute for agency determinations.



Part 1 / Question 7 [Critical Environmental Area]	No
Part 1 / Question 12a [National Register of Historic Places]	No
Part 1 / Question 12b [Archeological Sites]	No
Part 1 / Question 13a [Wetlands or Other	Yes - Digital mapping information on local and federal wetlands and
Regulated Waterbodies]	waterbodies is known to be incomplete. Refer to EAF Workbook.
Regulated Waterbodies] Part 1 / Question 15 [Threatened or Endangered Animal]	waterbodies is known to be incomplete. Refer to EAF Workbook.  No
Part 1 / Question 15 [Threatened or	

October 24, 2018

Wetlands

Estuarine and Marine Deepwater

Estuarine and Marine Wetland

Freshwater Emergent Wetland

Freshwater Forested/Shrub Wetland

Freshwater Pond

Lake

Service is not responsible for the accuracy or currentness of the base data shown on this map. All wetlands related data should be used in accordance with the layer metadata found on the Wetlands Mapper web site.

This map is for general reference only. The US Fish and Wildlife

Other


Riverine

National Wetlands Inventory (NWI) This page was produced by the NWI mapper

# Engineer's Report Proposed SDS for 317 North Plank Road, Newburgh, NY

Prepared for: Shawn Jackson PO BOX 321 Marlboro, NY 12542

October 30, 2018





Prepared by:

Hudson Land Design Professional Engineering, P.C. 174 Main Street Beacon, NY 12508 PH: 845-440-6926 F: 845-440-6637

#### TABLE OF CONTENTS

1.0	PROJECT LOCATIO	N	2
2.0	PROJECT DESCRIPT	ΓΙΟΝ	2
3.0	WASTEWATER SYS	TEM	3
3.1	Estimated Wastewat	ter Quantities	3
3.2	Septic Tank		3
3.3	Soil Testing	· ·	3
3.4	Disposal Field		3
3.4	Distribution Box		4
4.0	WATER SUPPLY		4
5.0	TESTING		4

#### **APPENDICES**

Appendix A: Soil Test Information

#### 1.0 PROJECT LOCATION

The project is located at 317 North Plank Road (NYS Route 32) in the Town of Newburgh, Orange County, New York. The project site consists of two parcels and contains a two-story single-family residence with a detached two car garage in the rear. The site is identified as Tax Parcels # 35-3-6 and #35-3-7 on the Town of Newburgh Tax Maps.

#### 2.0 PROJECT DESCRIPTION

This application is for a replacement subsurface sewage disposal system (SDS) that is sized large enough to accommodate the renovation of the existing two-story residence into a proposed office space for a construction company. The two parcels (35-3-6 and 35-3-7) are proposed to be consolidated to allow for a compliant parking lot for the proposed office. The residential dwelling is currently on a private well. The parcel is located within an established water district; therefore, the residential building will be hooked up to the Town's water main beneath north plank road. The existing sewage disposal system (SDS) for the existing building is outdated and requires redesign to meet current standards.

#### 2.1 Existing Conditions

Two lots are included in this application and are adjacent to one another. One lot contains the single-family residence with detached garage, and the second lot is currently vacant. The residential dwelling receives water from a well and is on a sewage disposal system consisting of a 1,000-gallon concrete septic tank followed by a 6' diameter X 6' deep drywell. The existing SDS does not meet current standards for the anticipated flows; therefore, the system will be replaced with a new system designed to current standards.

The existing and replacement SDS are located 100 feet away from existing well; therefore, to meet current standards, water supply for the building will not require connection to the Town's municipal water supply.

#### 2.2 Proposed Conditions

Water Supply for the office building will be via the Town of Newburgh's municipal water system. Wastewater generated by the new office building will be disposed of by means of a new sewage disposal systems (SDS). This report summarizes all data and information necessary for the design of the SDS.

The water supply and SDS design have been designed in accordance with the following:

 New York State Department of Health (NYSDOH) Standards for Individual Water Supply and Individual Sewage Treatment Systems Appendix 75-A

- Orange County Department of Health (DCDOH) Water and Wastewater Systems
   Design and Construction Standards
- New York State Department of Environmental Conservation (NYSDEC) "Design Standards for Wastewater Treatment Works" for Intermediate Sized Sewage Facilities.
- Recommended Standards for Wastewater Facilities (Ten States Standards)
- NYS Plumbing Code

#### 3.0 WASTEWATER SYSTEM

The existing septic tank and seepage pit for the existing building is of unknown condition; therefore, they shall be abandoned in place in accordance with DCDOH regulations.

The proposed SDS field location for the office building is shown on the enclosed design plans. A 100% reserve area is also shown adjacent and to the south from the proposed primary system; however, based on the soil test results, it is unlikely that this area will ever need to be used assuming that the primary system is maintained properly (see soil test results in Appendix A).

#### 3.1 Estimated Wastewater Quantities

The proposed office will initially have 8 employees and new water saving fixtures throughout, so a design flow of 15 gpd/employee is utilized that can be reduced by 20%. The total design flow for the office building is therefore 96 gpd. The system has been conservatively designed for 120 gpd.

#### 3.2 Septic Tank

Per OCDOH requirements, the minimum required septic tank capacity for the office building is 1.5 X the design flow, or 225 gallons. The OCDOH requires a minimum tank size of 1,000 gallons. A new septic tank with a minimum capacity of 1,000 gallons will be provided for the new SDS.

#### 3.3 Soil Testing

Deep test excavations and percolation tests were conducted in the vicinity of the proposed replacement system on August 20, 2018. See Appendix A for soil testing data sheets.

#### 3.4 Disposal Field

Based upon the soil tests, the primary area shall be a conventional in-ground absorption trench system. The 100% reserve area has been sized large enough to accommodate the same

installation type as the primary area. Both the primary and reserve areas are based on an application rate of 0.50 gpd/sf for a design percolation rate of 31-45 minutes/inch. For the primary and reserve areas, a total of 120 feet of standard trench length is required. The layout for both the primary and reserve areas has been designed for three (3) trenches at 20 feet long for a total of 120' of trench length.

System Location	Design Percolation Rate (min./in.)	Required Length of Absorption Trench (ft.)
Refer to Design Plan	31-45	120

The laterals for the trenches will run parallel with the contours established by the required leveling for the primary area. The trench bottoms will be constructed level and the ends of distribution piping will be capped.

#### 3.4 Distribution Box

A pre-cast concrete 5-outlet distribution box will be utilized for the primary and reserve areas as shown on the plans. The proposed distribution box shall be set dead level on a 12-inch bed of pea gravel or clean sand and will be baffled at the inlet side. The covers for the boxes shall be removable but sealed to the box wall.

There will be a 2-inch minimum drop between the inlet and outlet inverts for each distribution box. In addition, there will be a minimum clearance between the invert of the outlet and the bottom of the distribution box of 4-inches to reduce solids carry over.

#### 4.0 WATER SUPPLY

Potable water will be supplied by the existing well located in the rear of the existing structure.

#### 5.0 TESTING

Upon completion, all elements of the SDS will be hydrostatically tested. The septic tank will be hydrostatically tested for 24 hours, unless they are seamless. Hydrostatic tests will be considered passing if the leakage is less than allowable leakage.

Appendix A:

**Soil Test Information** 

#### **INFILTRATION TEST DATA**

Name: 317 North Plank Road							Town of Newburgh			Date	: 8/20/	2018	
TAX GF	RID#												
3	5		3	-	7	&	3	5	-	3	*	6	

By: Michael A. Bodendorf, P.E. OCHD Inspector N/A

Lot No.	Test Hole No.	Test Hole Depth	Soil Type	Soaked			TEST	RUNS		
					*	1	2	3	4	5
			·		Finish	3;15	3:33	3:56	4:19	
1	1	24"	Brown Sandy-Loam	Yes	Start	3:00	3:15	3:35	3:58	······································
				; . · · · ·	Time (min)	15	18	21	21	
					Finish	3.06	3:13	3:24	3:35	
1	2	18"	Brown Sandy-Loam	Yes	Start	3:00	3:06	3:15	3:25	
	·				Time (min)	6	7	9	10	
	2	2 18"	Brown Sandy-Loam	Yes	Finish	4:33	5:12	5:51		
1					Start	4:00	4:35	5:12		
					Time (min)	33	37	39		
				· ·	Finish	4:12	4:37	5:05		
1	2	24"	Brown Sandy-Loam	Yes	Start	4:00	4:13	4:40		
					Time (min)	12	24	25		
				·	Finish					
					Start					
					Time	. ,				
					(min)					
					Finish					
	1	-			Start					
					Time (min)					

I, Michael A. Bodendorf, the undersigned, certify that the	ese percolation tests were done by myself or
under my direction according to the standard procedure.	The data and results presented are true and
correct	

Dated: 08/20/2018

Signature:

License No. (P.E.)

#### DEEP TEST RESULTS

Date:

08/20/2018

Name of Property: <u>317 North Plank Road</u> (€)(T)(¥) <u>Newburgh</u>

TAX GR	U fr												
3	5	-	3	-	6	&	3	5	-	3	-	7	

Owner of property: Shawn Jackson

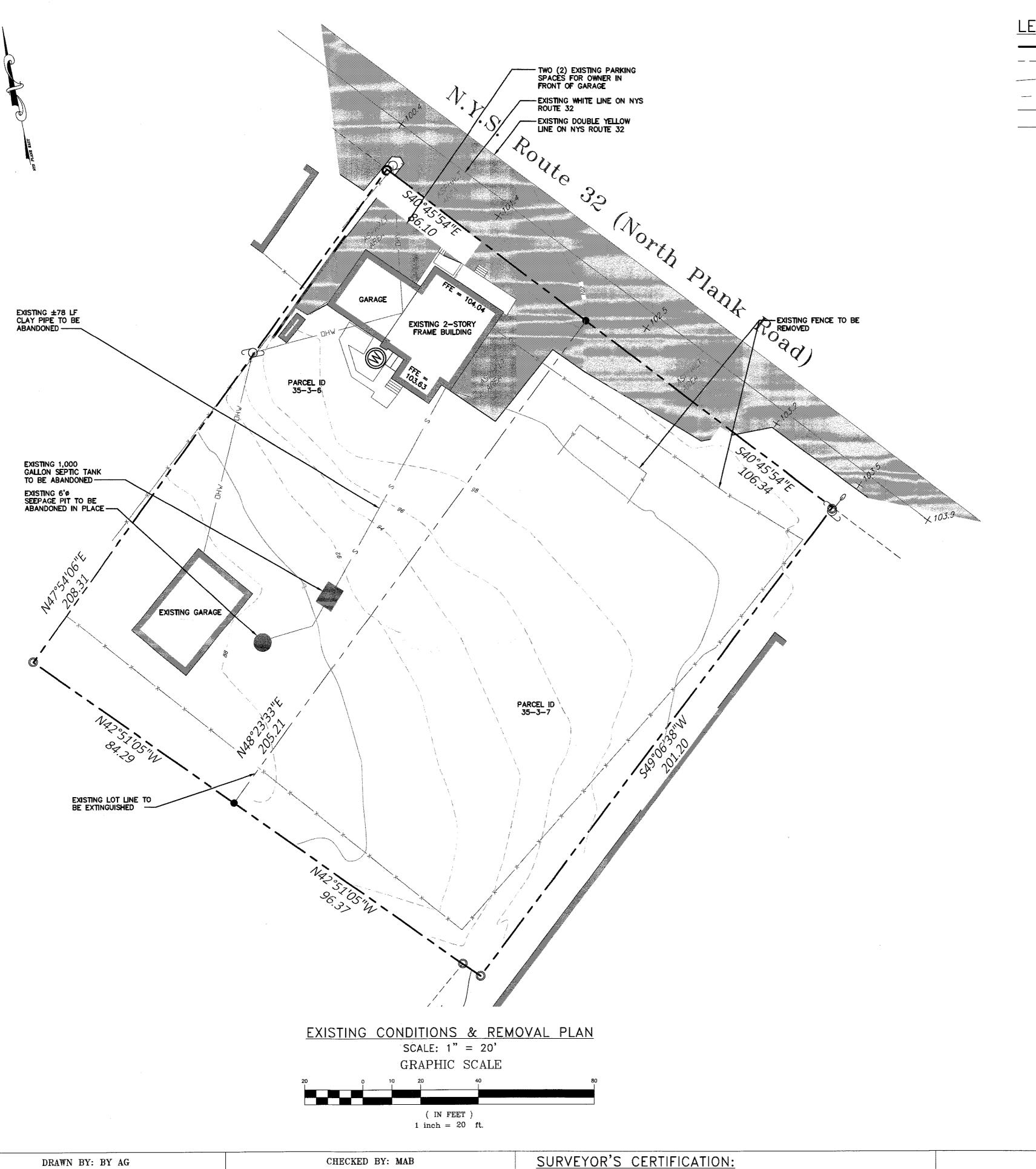
Engineer: Hudson Land Design

Person directing test: Michael A. Bodendorf, P.E.

OCHD Rep: N/A

*						•
HOLE #	LOT #	TOTAL DEPTH	ROCK DEPTH	WATER DEPTH	MOTTLING DEPTH	SOIL DESCRIPTION
1	1	60"	None	60"	None	0"-6" TOPSOIL, 6"- 60" BROWN SANDY CLAY LOAM
2	1	80"	80"	60"	42"	0"-6" TOPSOIL, 6"- 80" BROWN SANDY CLAY LOAM
3	1	72"	None	60"	36"	0"-8" TOPSOIL, 8"- 72" BROWN SANDY CLAY LOAM
4	1	87"	None	63"	42"	0"-8" TOPSOIL, 8"- 87" BROWN SANDY CLAY LOAM
-5	1	60"	None	60"	40"	0"-8" TOPSOIL, 8"- 60" BROWN SANDY CLAY LOAM
				-11		
		-				

General remarks (terrain; weather	; springs, streams	, etc.)		
Sunny, Mild Temperature		4		<u> </u>



I HEREBY CERTIFY THAT THE SURVEY SHOWN HEREON IS BASED ON ACTUAL FIELD MEASUREMENTS COMPLETED

SEAL

ON JULY 24, 2017.

THOMAS CERCHIARA P.L.S.

REVISIONS:

DESCRIPTION

BY NO. DATE

REVISIONS:

NO. DATE

DESCRIPTION

**LEGEND** 

EXISTING PROPERTY LINE — — — — — — — EXISTING ADJOINER LINE \_\_\_\_\_ 230 \_\_\_\_ EXISTING MAJOR CONTOUR \_\_ \_ \_ 232 \_\_\_ EXISTING MINOR CONTOUR EXISTING OVERHEAD WIRE X EXISTING FENCE EXISTING UTILITY POLE

SITE MAP SCALE: 1" = 500

ADJOINING OWNERS:

PARCEL: OWNER & ADDRESS PER FINAL ROLL JULY 1, 2009
1: PARROTT REALTY, LLC; 319 N. PLANK ROAD, NEWBURGH, NY 12550 2: CBPS REALTY, LLC; 208 S. PLANK ROAD, NEWBURGH, NY 12550

3: CNS ESTATES, LLC; PO BOX 44, MONSEY, NY 10952 4: CRONOMER VALLEY FIRE DISTRICT; 296 N. PLANK ROAD, NEWBURGH, NY 12550 5: CRONOMER VALLEY FIRE DISTRICT; 296 N. PLANK ROAD, NEWBURGH, NY 12550

6: CHARLES A. ZILAVY; 14 WEYANTS LANE, NEWBURGH, NY 12550 7: SULTANA BADER; 67 LEXINGTON DRIVE, NEWBURGH, NY 12550

8: CBPS REALTY, LLC; 208 S. PLANK ROAD, NEWBURGH, NY 12550 9: ROBERT DILLER: 6 BERRY LANE, NEWBURGH, NY 12550 10: RICHARD V. TITANIC; 74 KINGS ROAD, NEW WINDSOR, NY 12553

11: CHRISTOPHER SARRA; 12 BERRY LANE, NEWBURGH, NY 12550 MAP REFERENCES:

WATER SUPPLY:

SEWAGE DISPOSAL:

1. EXISTING FEATURES AS SHOWN ON THIS PLAN PROVIDED BY MAPPING OBTAINED FROM TEC LAND SURVEYORS, PS, LLC. ENTITLED "BOUNDARY SURVEY PREPARED FOR 317 NORTH PLANK ROAD", DATED OCTOBER 23, 2017.

35-3-6: PRIVATE WELL; 35-3-7: NONE

35-3-6: PRIVATE SDS; 35-3-7: NONE

PROJECT INFORMATION: SHAWN JACKSON PO BOX 321, MARLBORO, NY 10542 HUDSON LAND DESIGN P.C., 174 MAIN STREET, BEACON NY 12508 PARCEL OWNERS:

PROJECT ENGINEER: 317 N PLANK ROAD, NEWBURGH NY, 12550 PARCEL LOCATION: TAX PARCEL ID: 35-3-6 & 35-3-7 PARCEL AREA: ±0.89 ACRES TOTAL

OWNER'S CONSENT: THE UNDERSIGNED OWNER OF THE PROPERTY HEREON STATES THAT HE IS FAMILIAR WITH THIS MAP, ITS CONTENTS AND ITS LEGENDS AND HEREBY CONSENTS TO ALL SAID TERMS AND CONDITIONS AS STATED HEREON.

SHAWN JACKSON





HUDSON LAND DESIGN PROFESSIONAL ENGINEERING P.C. 174 MAIN ST., BEACON, NEW YORK 12508 13 CHAMBERS ST., NEWBURGH, NEW YORK 12550 PH: 845-440-6926

F: 845-440-6637

EXISTING CONDITIONS AND REMOVAL PLAN

317 NORTH PLAN ROAD

317 NORTH PLANK ROAD TOWNOF NEWBURGH ORANGE COUNTY, NEW YORK

TAX ID: 35-3-6 & 35-3-7

SHEET: 1 OF 4

Dig Safely.

800-962-7962

Call Before You Dig
Wait The Required Time
Confirm Utility Response
Respect the Marks
Dig With Care

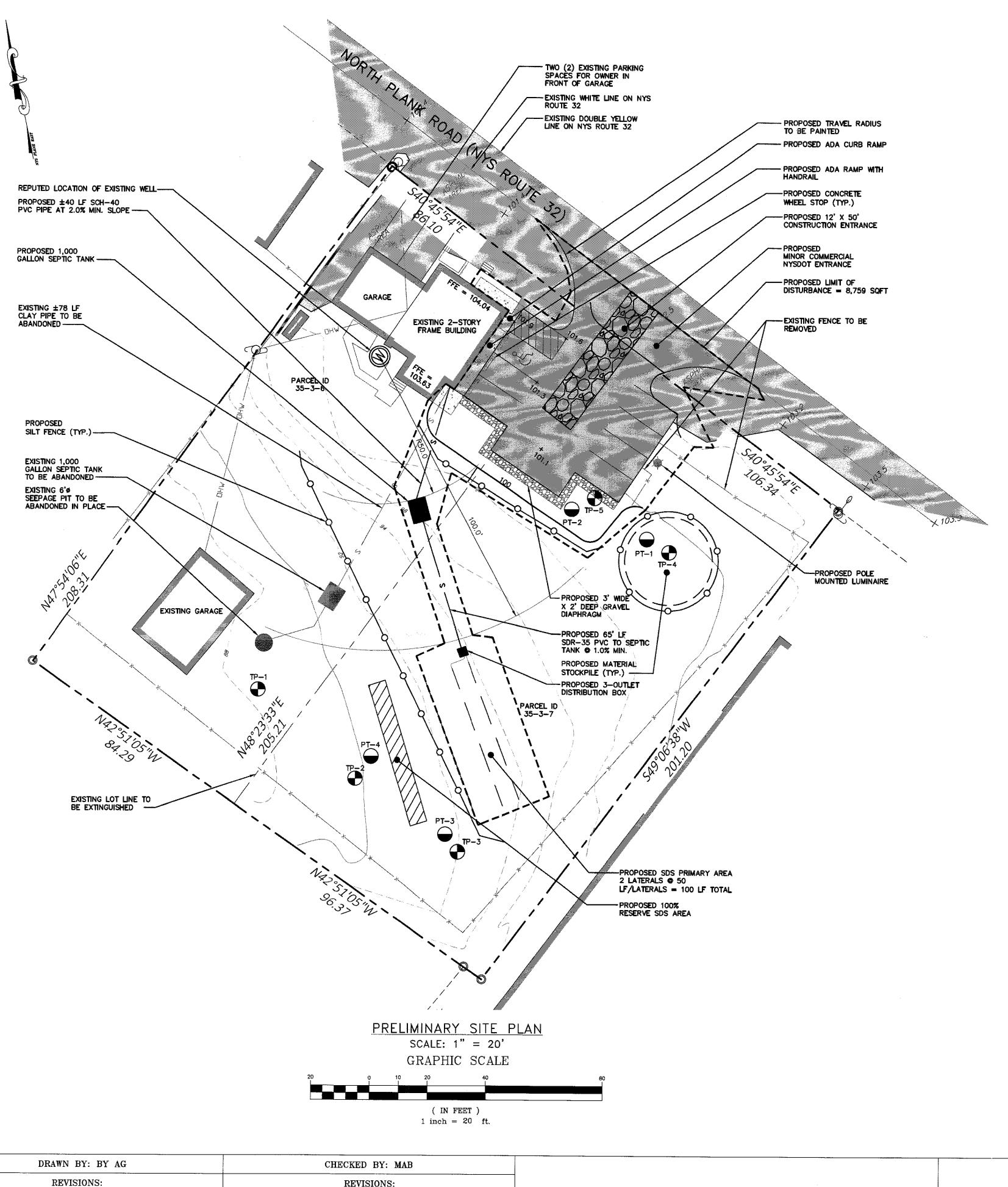
JOB #: 2018:035

DATE: 12/4/18

SCALE: 1" = 20'

TITLE: EX-1

UNAUTHORIZED ALTERATIONS OR ADDITIONS TO THIS DRAWING IS A VIOLATION OF SECTION 7209.2 OF THE NEW YORK EDUCATION LAW



NO. DATE

DESCRIPTION

BY NO. DATE

DESCRIPTION



HUDSON LAND DESIGN PROFESSIONAL ENGINEERING P.C. 174 MAIN ST., BEACON, NEW YORK 12508 13 CHAMBERS ST., NEWBURGH, NEW YORK 12550 PH: 845-440-6926

F: 845-440-6637

PRELIMINARY LOT CONSOLIDATION AND SITE PLAN

317 NORTH PLAN ROAD

SITE MAP

PARAMETER

LOT AREA:

OT WIDTH:

LOT DEPTH:

FRONT YARD:

SIDE YARD:

REAR YARD:

YARD SETBACKS:

SIDE YARD (TOTAL OF TWO):

MAIN BUILDING HEIGHT:

MAIN BUILDING HEIGHT:

BUILDING COVERAGE:

YARD SETBACKS (ACCESSORY STRUCTURE):

ADJOINING OWNERS:

PARCEL: OWNER & ADDRESS PER FINAL ROLL JULY 1, 2009

3: CNS ESTATES, LLC; PO BOX 44, MONSEY, NY 10952

9: ROBERT DILLER: 6 BERRY LANE, NEWBURGH, NY 12550

1: PARROTT REALTY, LLC; 319 N. PLANK ROAD, NEWBURGH, NY 12550

4: CRONOMER VALLEY FIRE DISTRICT; 296 N. PLANK ROAD, NEWBURGH, NY 12550

5: CRONOMER VALLEY FIRE DISTRICT; 296 N. PLANK ROAD, NEWBURGH, NY 12550

SCHEDULE OF REGULATIONS

(B ZONING DISTRICT)

15,000 SQUARE FEET MIN

30 FEET MINIMUM TOTAL

MAX 35 FEET, 2.5 STORIES

PERCOLATON TEST TABLE: IT1 TESTS RESULTS ESTABLISHED ON 8/20/2018

PT2:18" DEEP: 6 MIN/IN; 7 MIN/IN; 9 MIN/IN; 10 MIN/IN

PT3:18" DEEP: 33 MIN/IN; 37 MIN/IN; 39 MIN/IN

PT4: 24" DEEP: 12 MIN/IN: 24 MIN/IN: 25 MIN/IN

NO BEDROCK, GROUNDWATER @ 60", NO MOTTLING

PT1: 24" DEEP: 15 MIN/IN; 18 MIN/IN; 21 MIN/IN: 21 MIN/IN

DEEP TEST HOLE TABLE: DEEP TEST HOLE RESULTS ESTABLISHED ON 8/20/18

TP1: 0"-6" TOPSOIL, 6"- 60" BROWN SANDY CLAY LOAM.

TP2: 0"-6" TOPSOIL, 6"- 80" BROWN SANDY CLAY LOAM.

TP3: 0"-8" TOPSOIL, 8"- 72" BROWN SANDY CLAY LOAM,

TP4: 0"-8" TOPSOIL, 8"- 87" BROWN SANDY CLAY LOAM, NO BEDROCK, GROUNDWATER @ 63", MOTTLING @ 42"

TP5: 0"-8" TOPSOIL, 8"- 60" BROWN SANDY CLAY LOAM,

BEDROCK @ 80", GROUNDWATER @ 60", MOTTLING @ 42"

NO BEDROCK, GROUNDWATER @ 60". MOTTLING @ 36"

NO BEDROCK, GROUNDWATER @ 60", MOTTLING @ 40"

MAX 40% (NO PUBLIC WATER & SEWER

MIN 12 FEET, 1 STORY

& LOT CONFORMANCE TABLE:

100 FEET MINIMUM

125 FEET MINIMUM

40 FEET MINIMUM

15 FEET MINIMUM

30 FEET MINIMUM

5 FEET MINIMUM

REQUIREMENT

2: CBPS REALTY, LLC; 208 S. PLANK ROAD, NEWBURGH, NY 12550

6: CHARLES A. ZILAVY; 14 WEYANTS LANE, NEWBURGH, NY 12550

8: CBPS REALTY, LLC; 208 S. PLANK ROAD, NEWBURGH, NY 12550

10: RICHARD V. TITANIC; 74 KINGS ROAD, NEW WINDSOR, NY 12553

11: CHRISTOPHER SARRA; 12 BERRY LANE, NEWBURGH, NY 12550

7: SULTANA BADER; 67 LEXINGTON DRIVE, NEWBURGH, NY 12550

317 NORTH PLANK ROAD TOWNOF NEWBURGH ORANGE COUNTY, NEW YORK TAX ID: 35-3-6 & 35-3-7

JOB #: 2018:035 DATE: 12/4/18 SCALE: 1" = 20'

**Dig** Safely New York

800-962-7962

Call Before You Dig ☐ Wait The Required Time Confirm Utility Response Respect the Marks
Dig With Care

SCALE: 1" = 500'

35-3-7 & 35-3-6 38,973 SQFT

180.7 FT

201.2 FT

10.1 FT\*

10.1 FT\*

140.8 FT

26.3 FT

<35 FT

>12 FT

6.3%

150.7 FT

TITLE: SP-1

SHEET: 2 OF 4

UNAUTHORIZED ALTERATIONS OR ADDITIONS TO THIS DRAWING IS A VIOLATION OF SECTION 7209.2 OF THE NEW YORK EDUCATION LAW

LEGEND EXISTING PROPERTY LINE PROPOSED PROPERTY LINE — — — — — EXISTING ADJOINER LINE EXISTING MAJOR CONTOUR ---- EXISTING MINOR CONTOUR PROPOSED MAJOR CONTOUR PROPOSED MINOR CONTOUR EXISTING OVERHEAD WIRE PROPOSED SILT FENCE EXISTING FENCE EXISTING WATER MAIN WS PROPOSED WATER SERVICE LINE PROPOSED WATER SHUT-OFF VALVE EXISTING UTILITY POLE DEEP TEST PIT INFILTRATION TEST SITE SPECIFIC NOTES:

. THE CONTRACTOR SHALL PERFORM A UTILITIES CALL-OUT PRIOR TO CONSTRUCTION TO VERIFY ALL UNDERGROUND UTILITY LOCATIONS BY CONTACTING UFPO @ 1-800-962-7962. SPECIFIC ATTENTION SHALL BE PAID TO THE LOCATIONS OF THE GAS (IF APPLICABLE), WATER AND SEWER MAINS WITH RESPECT TO THE PROPOSED LOCATIONS FOR THE SERVICE

2. THE CONTRACTOR SHALL CONTACT THE TOWN OF NEWBURGH WATER DEPARTMENT TO SCHEDULE A PRE-CONSTRUCTION MEETING TO ENSURE THAT THE ARRANGEMENTS FOR WATER SUPPLY ARE COMMENCED IN ACCORDANCE WITH THE APPROVED PLANS AND AMENDMENTS THERETO AND GENERALLY ACCEPTED STANDARDS.

3. THE PROPOSED LOT SHALL BE SERVED BY THE TOWN OF NEWBURGH MUNICIPAL WATER AND SEWER SERVICES. 4. THE WATER SERVICE LINE AND METER SHALL BE INSTALLED IN ACCORDANCE WITH THE TOWN OF NEWBURGH WATER DEPARTMENT REQUIREMENTS.

5. THE WATER SERVICE LINE SHALL BE 1" K-COPPER. 6. THE RAW SEWER SERVICE LINE SHALL BE 4" SCH-40 PVC PIPE WITH PITCH AS SHOWN ON THE PLAN (MINIMUM OF 1/4"

PER FOOT SHALL BE MAINTAINED). 7. A ROAD OPENING PERMIT SHALL BE REQUIRED FOR THE INSTALLATION OF THE PROPOSED WATER AND SEWER SERVICES FOR THE NEW LOT. MAINTENANCE AND PROTECTION OF TRAFFIC FOR WATER SERVICE CONNECTIONS SHALL BE

PERFORMED IN ACCORDANCE WITH TOWN OF NEWBURGH AND NYSDOT REQUIREMENTS. 8. ALL EROSION CONTROL MEASURES SHALL BE INSTALLED PRIOR TO CONSTRUCTION. THE PROPOSED DRIVEWAY SHALL HAVE A STABILIZED CONSTRUCTION ENTRANCE. 9. ROOF LEADER CONNECTIONS TO BE MINIMUM 4" PVC OR HDPE @ 2.0% MIN.

10. SUMP PUMP TO BE PROVIDED FOR FOOTING DRAIN, IF NECESSARY. THE TYPE OF PUMP AND METHODS USED TO ENSURE PROPER DRAINAGE SHALL BE ACCEPTABLE TO THE TOWN OF NEWBURGH BUILDING DEPARTMENT. 11. THE DRIVEWAY SIGHT DISTANCE MEETS OR EXCEEDS COMPLIANCE WITH THE TOWN OF NEWBURGH'S 192-9(B) CODE AND THE NEW YORK STATE DEPARTMENT OF TRANSPORTATION REQUIREMENTS. THE STATE UTILIZES THE AMERICAN ASSOCIATION OF STATE HIGHWAY AND TRANSPORTATION OFFICIALS (AASHTO) GUIDELINES FOR INTERSECTION SIGHT DISTANCES. FOR ROADS WITH A SPEED LIMIT OF 45 MPH, AASHTO DESIGN TABLES CALL FOR A SIGHT DISTANCE OF 500 FEET TO THE LEFT AND 430 FEET TO THE RIGHT. THE MEASURED SIGHT DISTANCE IS AS FOLLOWS: SUBJECT PARCEL: SLSD LEFT =  $\pm 985$  FEET (TO INTERSECTION OF ROUTE 300) SLSD RIGHT =  $\pm 1,783$  FEET

FOR ROADS WITH A SPEED LIMIT OF 45 MPH, AASHTO DESIGN TABLES CALL FOR A STOPPING SIGHT DISTANCE OF 500 FEET TO THE LEFT AND 360 FEET TO THE RIGHT. THE MEASURED SIGHT DISTANCE IS AS FOLLOWS:

> SSD LEFT =  $\pm 985$  FEET SSD RIGHT =  $\pm 1.783$  FEET

12. THE CONTRACTOR SHALL FIELD VERIFY THE LOCATIONS AND INVERTS OF ALL CATCH BASINS, STORM SEWER LINES, SANITARY MANHOLES, SEWER LINES, WATERLINES, AND UNDERGROUND UTILITY LINES PRIOR TO CONSTRUCTION. THE CONTRACTOR SHALL NOT ASSUME THAT ALL LOCATIONS AS SHOWN ON THE PLAN ARE CORRECT. INVESTIGATIVE TEST PITS MAY BE REQUIRED TO VERIFY LOCATIONS.

SEWAGE DISPOSAL SYSTEM DESIGN NOTES:

NO FOOTING OR ROOF DRAINS, ETC. SHALL BE ALLOWED TO ENTER THE SYSTEM.

NO KITCHEN SINK GARBAGE DISPOSAL SYSTEMS ARE PLANNED OR INCLUDED IN THE DESIGN. PRIMARY SDS SHALL BE IN-GROUND SYSTEM.

DESIGN FLOW = 96 GPD (8 EMPLOYEES @ 15 GPD/EMPLOYEE = 120 GPD). THE USE OF WATER-SAVING FIXTURES ALLOWS THE FLOW TO BE REDUCED BY 15%, OR 12 GPD/EMPLOYEE FOR A RESULTANT FLOW OF 96 GPD.

THE PROPOSED SEPTIC TANK SIZE FOR THE OFFICE FACILITY IS 1,000 GALLONS.

PRIMARY AREA SDS DESIGN:

THE PERCOLATION RATE STABILIZED AT 39 MIN/IN RESULTING IN AN APPLICATION RATE OF 0.50 GPD/SF; THUS 96 LF OF 2' WIDE CONVENTIONAL ABSORPTION TRENCHES ARE REQUIRED. PROPOSED SDS DESIGN PROVIDES 2 LATERALS AT 50 LF/LATERAL FOR A TOTAL OF 100 LF OF TRENCH.

100% RESERVE AREA SDS DESIGN:

THE 100% RESERVE AREA IS BASED UPON THE SAME STABILIZED PERCOLATION RATE (39 MIN/IN) AND THE SAME APPLICATION RATE OF 0.50 GPD/SF. THE 100% EXPANSION AREA DESIGN UTILIZES THE SAME DESIGN STANDARDS AND DESIGN AS THE PRIMARY SDS AREA.

SUBSURFACE SEWAGE DISPOSAL NOTES:

1. PROPOSED EROSION CONTROL MEASURES SHALL BE INSTALLED PRIOR TO THE COMMENCEMENT OF CONSTRUCTION ACTIVITIES AND SHALL BE CONTINUALLY IN PLACE UNTIL THE END OF CONSTRUCTION AND STABILIZATION OF DISTURBED 2. ALL DISTURBED AREAS SHALL BE STABILIZED WITHIN 14 DAYS VIA TEMPORARY OR PERMANENT VEGETATIVE

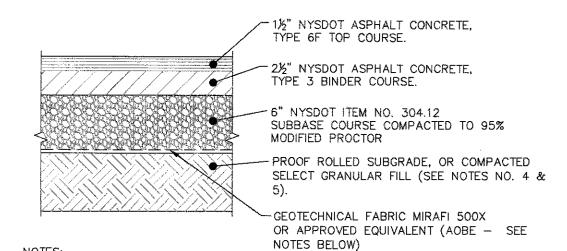
3. THE PROPOSED RAW SEWER LINE SHALL BE SET AT SUCH ELEVATION TO ENSURE GRAVITY FLOW FROM HOUSE TO THE PROPOSED SEPTIC TANK AND PUMP CHAMBER, WHILE MAINTAINING PROPER EARTH COVER ABOVE ALL PIPING.

PARKING NOTES:

1. PROPOSED PARKING LOT SPACE QUANTITY GENERATED FROM REVIEW OF THE TOWN OF NEWBURGH ZONING CODE SECTION 185-13C (b), AND CHAPTER 185 ZONING, ATTACHMENT 2 AS FOLLOWS:

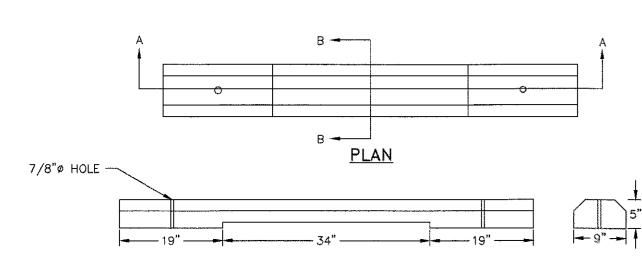
1. 185-13C (b): 1 SPACE PER 200 SQFT OF FLOOR AREA FOR THE FIRST 20,000 SQFT. THE OFFICE SPACE FLOOR AREA IS APPROXIMATELY 1,570 SQFT REQUIRING 7.85 OR 8 PARKING SPACES CODE 716: GENERAL OFFICE BUILDING, WEEKDAY PEAK = 0.79 AVERAGE PACKAGE GENERATION RATE X 8 EMPLOYEES = 6.32 SPACES = 7 SPACES REQUIRED.

3. A TOTAL OF NINE (9) SPACES ARE PROVIDED. TWO (2) ARE EXISTING IN FRONT OF THE EXISTING GARAGE, AND 7 NEW SPACES INCLUDING ONE (1) ACCESSIBLE SPACE ARE PROVIDED ON THE EAST SIDE OF THE BUILDING.



- 1. MATERIALS AND METHODS OF CONSTRUCTION SHALL BE IN CONFORMANCE WITH THE NEW YORK STATE DEPARTMENT OF TRANSPORTATION (NYSDOT) STANDARD SPECIFICATIONS FOR CONSTRUCTION AND MATERIALS, LATEST REVISION.
- 2. SUBGRADE SHALL NOT INCLUDE FROZEN MATERIALS, DEBRIS, ORGANIC MATERIALS, LARGE STONES OR OTHER UNSUITABLE MATERIALS.
- 3. TACK COAT WHEN SPECIFIED OR CALLED OUT IN THESE DRAWINGS OR REQUIRED BY THE REFERENCED SPECIFICATIONS SHALL CONFORM WITH SECTION 407-TACK COAT OF THE ABOVE REFERENCED NYSDOT STANDARD SPECIFICATIONS.
- 4. WHERE IT IS NECESSARY TO PLACE FILL FOR PURPOSES OF BRINGING THE SUBGRADE ELEVATION UP TO A SPECIFIED GRADE, THE FILL MATERIAL PLACED SHALL BE IN CONFORMANCE WITH SECTION 203-EXCAVATION AND EMBANKMENT OF THE ABOVE REFERENCED NYSDOT STANDARD SPECIFICATIONS.
- 5. IT IS EXPECTED THAT THE EXISTING SITE SUB-SOILS ARE SUITABLE. IF UNSUITABLE SOILS ARE ENCOUNTERED DURING CONSTRUCTION, THE CONTRACTOR SHALL CONTACT THE ENGINEER FOR POSSIBLE MODIFICATIONS TO THE PAVEMENT DETAIL.

## PAVEMENT SECTION DETAIL NOT TO SCALE

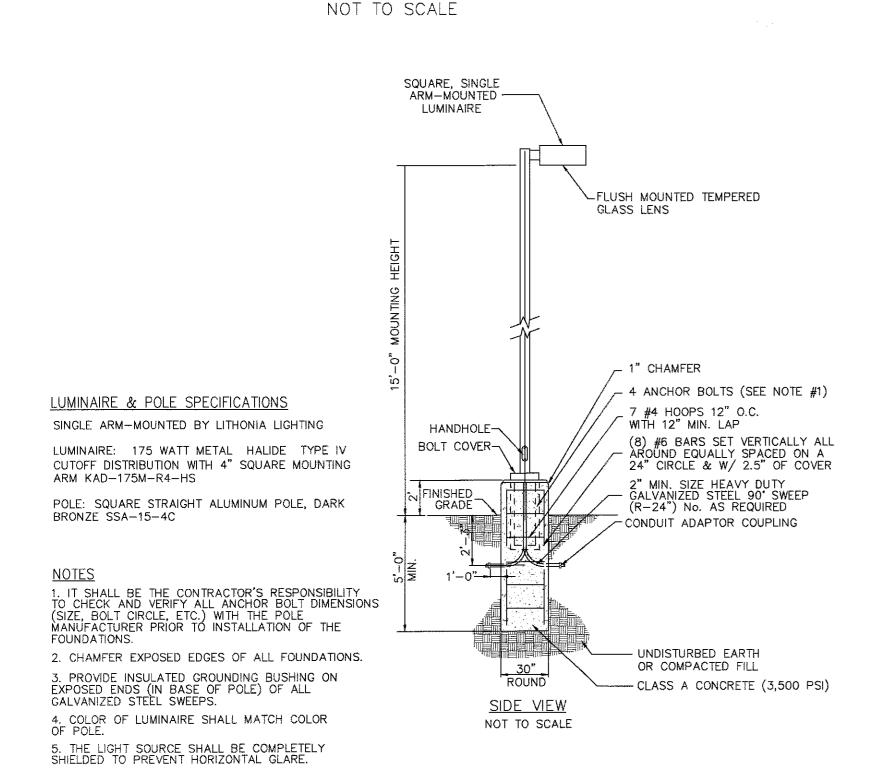


SECTION A-A

1. PRECAST CONCRETE WHEEL STOP SHOWN BY WOODARD'S CONCRETE PRODUCTS, MODEL SBB. 2. THE BACK OF THE WHEEL STOP SHALL BE SET IN PLACE ON TOP OF THE PAVEMENT, PLACED 12" FROM THE EDGE OF PAVEMENT, AND WITH BOTH ENDS BEARING EVENLY TO THE SIDE OF EACH STALL. 3. CONTRACTOR TO FURNISH TWO (2) ANCHORING DOWELS, GRADE 60 #5 REBAR BY 18" LONG, PER WHEEL STOP, DRIVEN SO THAT THEY ARE FLUSH WITH THE TOP SURFACE OF THE WHEEL STOP. PRE-DRILL HOLES INTO THE PAVEMENT IF NECESSARY.

## PRECAST CONCRETE WHEEL STOP DETAIL

SECTION B-B



TYPICAL SPACING FOR EXPANSION JOINT CONTROL JOINTS **EXPANSION** TYPICAL SPACING FOR CONTROL JOINT IN CONCRETE CURB SECTION

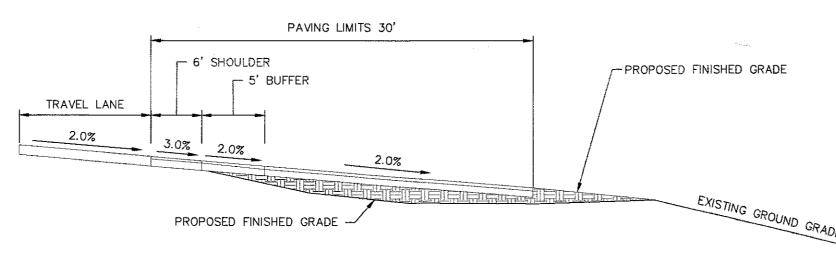
SLOPE AT 2% MAX. CLASS A CONCRETE SECTION A-A

-6X6-W2.9XW2.9 W.W.F. TOOLED JOINT 5'-0" O.C. (SEE NOTE NO. 4 BELOW) OR AS SHOWN ON PLANS -/-- 6X6-W2.9XW2.9 W.W.F. (1/4" R AND SEALER) 1/4" R AND SEALER --(SEE NOTE NO. 4 BELOW) TYPICAL - 1- 1/4" FIXED OBJECT OR EXISTING SIDEWALK SUBBASE PREMOLDED EXPANSION JOINT COMPACTED SUBGRADE OR COMPACTED SELECT FILLER AND SEALER APPROX. COMPACTED SUBGRADE OR COMPACTED SELECT -GRANULAR FILL AS REQUIRED TO BRING WIRES AT JOINT 20' O.C. OR AS INDICATED ON GRANULAR FILL AS REQUIRED TO BRING SUBGRADE TO CORRECT GRADE. SUBGRADE TO CORRECT GRADE. (SEE NOTE NO. 10 BELOW)-(SEE NOTE NO. 10 BELOW) <u>EXPANSION JOINT</u> CONTROL JOINT

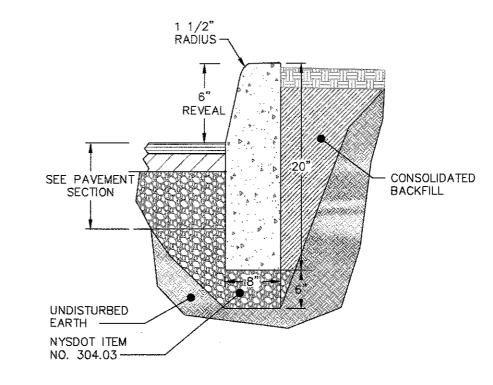
1. 10' SPACING OF CONTROL JOINTS SHALL BE USED FOR CAST IN PLACE CONCRETE CURBS.

- 2. MATERIAL AND METHODS OF CONSTRUCTION SHALL BE IN CONFORMANCE WITH THE NEW YORK STATE DEPARTMENT OF TRANSPORTATION (NYSDOT) STANDARD SPECIFICATIONS FOR CONSTRUCTION AND MATERIALS, LATEST REVISION. 3. ALL CONCRETE SHALL BE 3,500 PSI CLASS A CONCRETE. CONCRETE MATERIALS, PLACEMENT, AND CONSTRUCTION SHALL CONFORM WITH SECTION 500 OF THE ABOVE
- REFERENCED NYSDOT STANDARD SPECIFICATIONS. 4. REINFORCING STEEL FOR CONCRETE SHALL CONFORM WITH SECTION 556 - REINFORCING STEEL FOR CONCRETE STRUCTURES OF THE ABOVE REFERENCED NYSDOT
- STANDARD SPECIFICATIONS AND AS SPECIFICALLY CALLED OUT IN THE DRAWINGS.
- 5. ALL EXPOSED SURFACED SHALL HAVE A BROOM TEXTURED FINISH. 6. EXPANSION JOINTS SHALL BE LOCATED A MAXIMUM OF 20' ON CENTER, OR AS INDICATED ON PLANS.
- 7. JOINTS SHALL NOT BE SAW CUT.
- 8. EXPOSED CONCRETE SURFACES SHALL BE TREATED WITH "SUREBOND" / SAFEBOND" SB-7000 INTENSIFIER BRIGHT PROTECTOR AND SIDEWALK SEALER, OR EQUAL. RATE AND METHOD OF APPLICATION SHALL BE IN ACCORDANCE WITH MANUFACTURE'S RECOMMENDATIONS.
- 9. SUBBASE MATERIAL SHALL CONFORM WITH SECTION 304 OF THE ABOVE REFERENCED NYSDOT STANDARD.
- 10. WHERE IT IS NECESSARY TO PLACE FILL FOR PURPOSE OF BRINGING THE SUBGRADE ELEVATION UP TO A SPECIFIED GRADE, THE FILL MATERIAL PLACED SHALL BE IN CONFORMATION WITH SECTION 203-EXCAVATION AND EMBANKMENT OF THE ABOVE REFERENCED NYSDOT STANDARD SPECIFICATIONS. 11. ALL WORK SHALL CONFORM WITH SECTION 608-SIDEWALK, DRIVEWAYS, AND BICYCLE PATHS OF THE ABOVE REFERENCED NYSDOT STANDARD SPECIFICATIONS.

### CONCRETE SIDEWALK DETAIL NOT TO SCALE



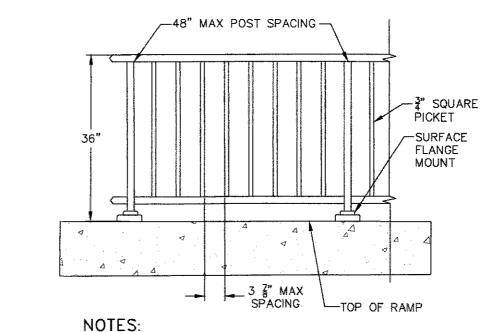
DRIVEWAY PROFILE FOR UNCURBED HIGHWAY WITHOUT SIDEWALK IN FILL SECTION WITHOUT ROADSIDE DITCH NOT TO SCALE



1. CONCRETE CURB SHALL BE 4000 PSI CAST-IN-PLACE.

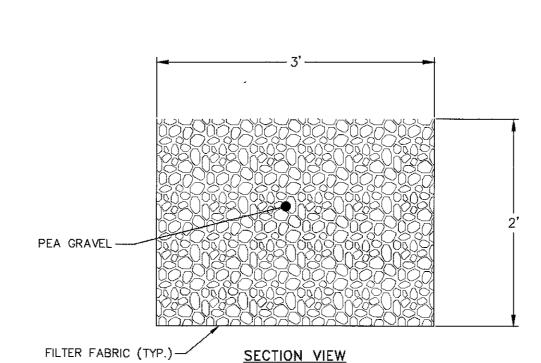
2. EXPANSION JOINTS OF 1/2" CELLULOSE OR SIMILAR MATERIAL SHALL BE PLACED AT 10 FOOT INTERVALS.

CAST-IN-PLACE CONCRETE CURB DETAIL NOT TO SCALE



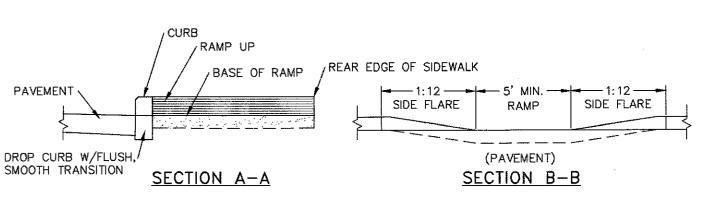
SPECIFICATIONS AS PER HANSEN ARCHITECTURAL SYSTEMS. 550 SE ALEXANDER STREET, HILLSBORO, OREGON 97123 OR EQUIVALENT 3/4" PICKET FENCE DETAIL FOR ADA RAMP

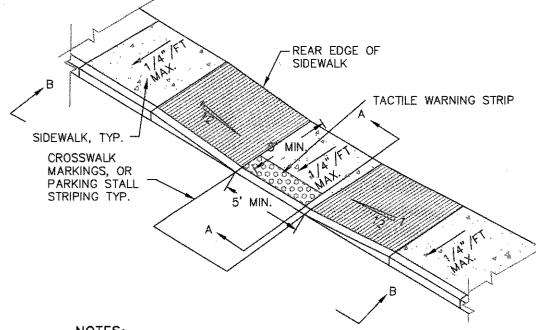
NOT TO SCALE



1. SEE PLANS FOR LENGTH AND TABLE BELOW FOR REQUIRED WIDTH AND DEPTH. 2. APPROXIMATELY 6" OF THE TOP OF THE STONE DIAPHRAGM CAN BE DECORATIVE

> PEA-GRAVEL DIAPHRAGM DETAIL NOT TO SCALE

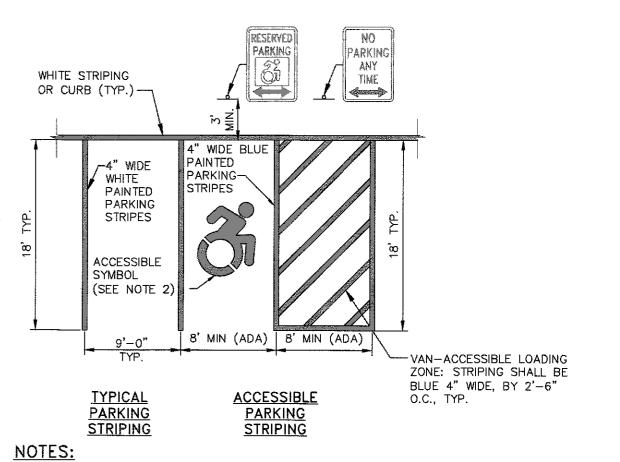




I. ALL WORK SHALL CONFORM WITH THE LATEST NYSDOT STANDARD SPECIFICATION FOR CONSTRUCTION AND MATERIALS; SPECIFICALLY SECTION 608- SIDEWALKS, DRIVEWAYS, AND BICYCLE PATHS.

- 2. SLOPE RAMP AND SIDE FLARES AS INDICATED IN THE PLANS OR AS ORDERED BY THE ENGINEER.
- 3. TACTILE WARNING STRIPS SHALL BE PROVIDED ON ALL RAMPS IN ACCORDANCE W/ ADA REQUIREMENTS.

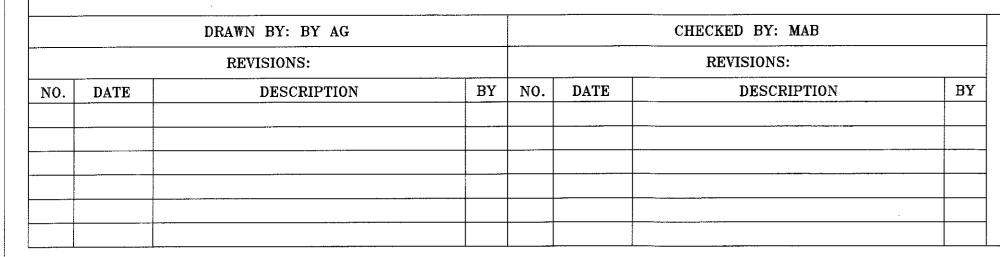
PEDESTRIAN RAMP WITH DROP CURB DETAIL NOT TO SCALE



. ALL DIMENSIONS SUBJECT TO CURRENT MUNICIPALITY ZONING AND SITE REGULATIONS. 2. PAINTED ACCESSIBLE SYMBOL TO BE IN ACCORDANCE WITH NYSDOT AND ADA 3. IF PARKING ABUTS A SIDEWALK, THEN THE REGULATORY SIGNS SHALL BE PLACED BEHIND THE SIDEWALK.

PARKING AND STRIPING DETAIL NOT TO SCALE

## POLE AND LUMINARE DETAIL NOT TO SCALE







HUDSON LAND DESIGN PROFESSIONAL ENGINEERING P.C. 174 MAIN ST., BEACON, NEW YORK 12508 13 CHAMBERS ST., NEWBURGH, NEW YORK 12550 PH: 845-440-6926 F: 845-440-6637

317 NORTH PLAN ROAD

SITE DETAILS

317 NORTH PLANK ROAD TOWNOF NEWBURGH ORANGE COUNTY, NEW YORK

TAX ID: 35-3-6 & 35-3-7 SHEET: 3 OF 4

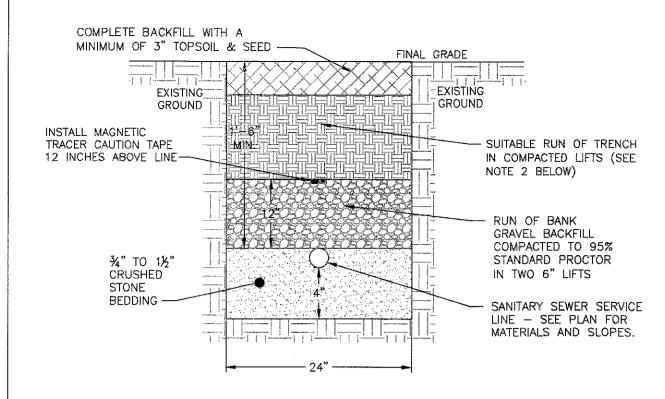
JOB #: 2018:035

DATE: 12/4/18

SCALE: AS NOTED

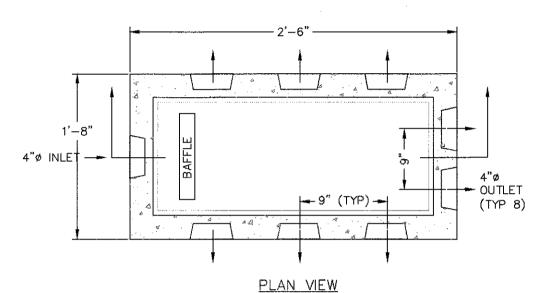
TITLE: SD-1

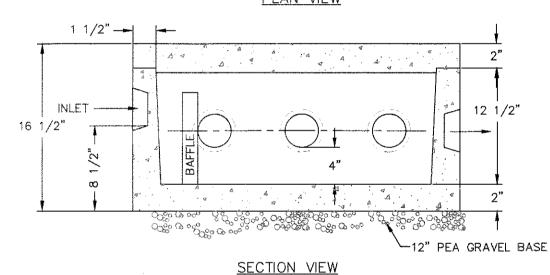
UNAUTHORIZED ALTERATIONS OR ADDITIONS TO THIS DRAWING IS A VIOLATION OF SECTION 7209.2 OF THE NEW YORK EDUCATION LAW



1. EXCAVATION AND TRENCHING SHALL MEET ALL OSHA REQUIREMENTS 2. SUITABLE RUN OF TRENCH SHALL NOT INCLUDE FROZEN MATERIALS, DEBRIS, ORGANIC MATERIALS, LARGE STONES OR OTHER UNSUITABLE MATERIALS. IF THE RUN OF TRENCH MATERIAL IS FOUND TO BE UNSUITABLE. A SUITABLE BACKFILL MATERIAL SHALL BE IMPORTED AND USED.

SEWAGE EFFLUENT LINE TRENCH DETAIL NOT TO SCALE





ALL OUTLETS SHALL BE SET AT THE SAME ELEVATION. DISTRIBUTION BOX SHALL BE SET LEVEL AND ALL UNUSED OUTLETS SHALL BE PLUGGED.

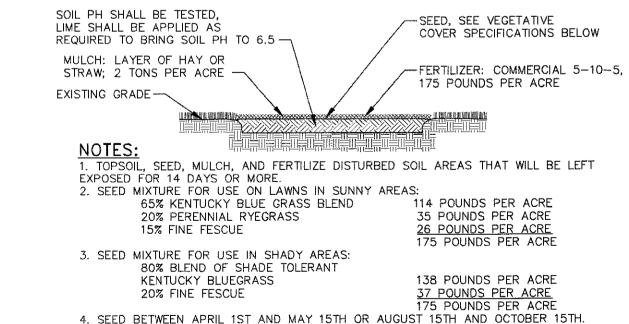
2. PRE-CAST DISTRIBUTION BOX SHOWN IS MODEL DB-9/8 OUTLET BOX, EXPANDED SUPPLY PRODUCTS, INC. 3330 U.S RTE. 9. COLD SPRING, NY (845) 265-3771.

3. BAFFLE SHALL BE PROVIDED BY CONTRACTOR.

4. MAXIMUM EARTH COVERAGE ABOVE DISTRIBUTION BOX SHALL NOT EXCEED 12".

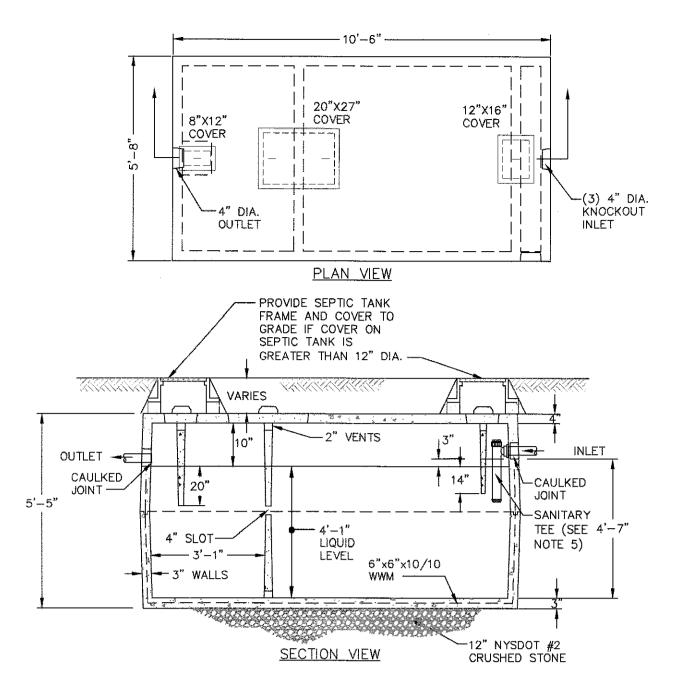
5. FLOW EQUALIZERS ARE REQUIRED ON ALL OUTLETS.

## PRECAST 8-OUTLET CONCRETE DISTRIBUTION BOX WITH BAFFLE DETAIL NOT TO SCALE



TOPSOIL, SEED AND MULCH DETAIL NOT TO SCALE

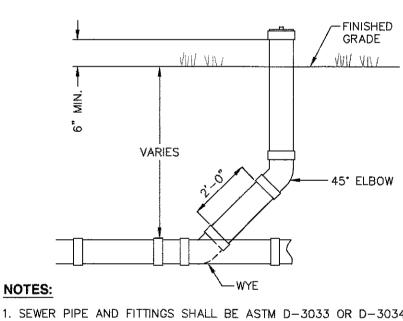
SEEDING MAY OCCUR BETWEEN MAY 15TH AND AUGUST 15TH IF ADEQUATE IRRIGATION IS 5. TOPSOIL SHALL HAVE AT LEAST 6% BY WEIGHT OF FINE TEXTURED STABLE ORGANIC MATERIAL, AND NO GREATER THAN 20% TOPSOIL SHALL HAVE NOT LESS THAN 20% FINE TEXTURED MATERIAL (PASSING THE NO. 200 SIEVE) AND NOT MORE THAN 15% CLAY



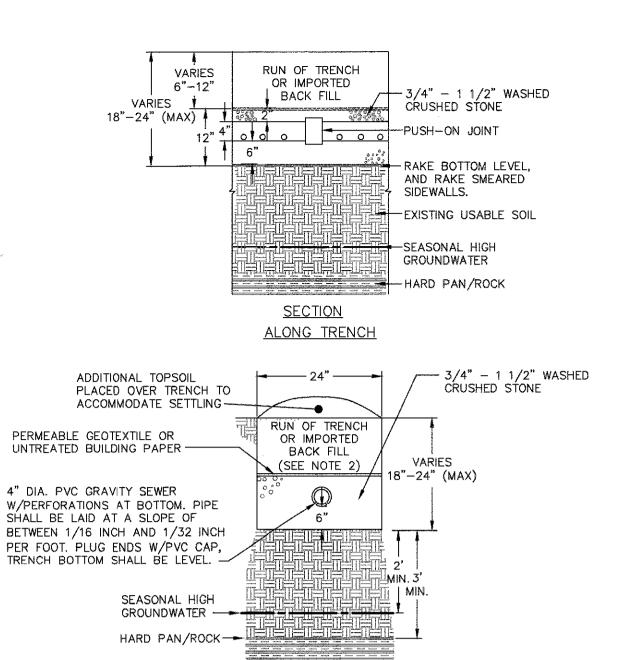
NOTES:

1. IF TANK IS DELIVERED TO THE SITE IN SECTIONS, THE CONTRACTOR SHALL MAKE IT WATER TIGHT. A WATER TIGHTNESS TEST SHALL BE COMPLETED BY THE CONTRACTOR, WITNESSED BY THE ENGINEER AND THE DCHD, AND SHALL INCLUDE FILLING THE TANK AND MEASURING WATER LEVEL 2. ALL PIPES CONNECTIONS INTO THE TANK SHALL BE MADE WATER TIGHT BY USING NON-SHRINKING GROUT 3. CONCRETE SHALL HAVE A MINIMUM COMPRESSIVE STRENGTH OF 4000 PSI AT 28 DAYS. 4. PRE-CAST SEPTIC TANK SHOWN IS MODEL ST-1500 BY EXPANDED SUPPLY PRODUCTS, INC. 3330 U.S RTE. 9, COLD SPRING, NY (845) 265-3771. 5. SANITARY TEE SHALL BE USED ON INLET SIDE TO MEET REQUIRED 16" BAFFLE DEPTH BELOW

## PRECAST CONCRETE 1,500 GALLON SEPTIC TANK DETAIL NOT TO SCALE



1. SEWER PIPE AND FITTINGS SHALL BE ASTM D-3033 OR D-3034 SDR-35. 2. CLEANOUT SHALL BE INSTALLED FOR RESERVE SYSTEM ONLY; MIN. EVERY CLEANOUT DETAIL NOT TO SCALE

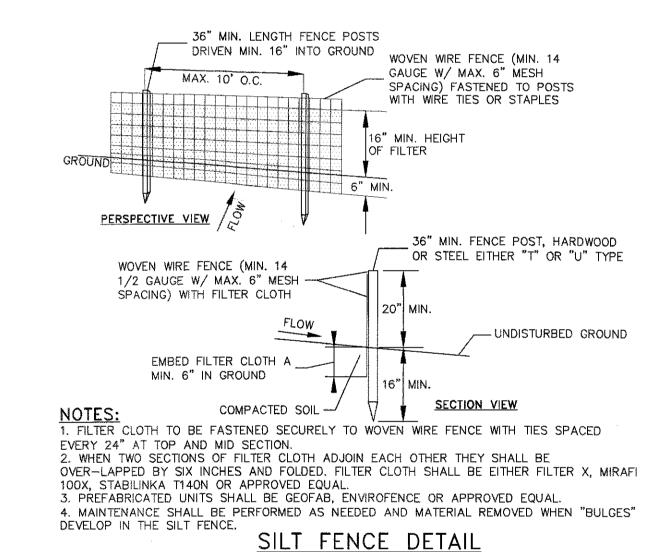


SPACING BETWEEN ABSORPTION FIELD TRENCHES IS 6' O.C. 2. FOR INGROUND SYSTEM, BACKFILL TRENCH WITH RUN OF TRENCH BACKFILL. 3. TOTAL TRENCH DEPTH NOT TO EXCEED 24".

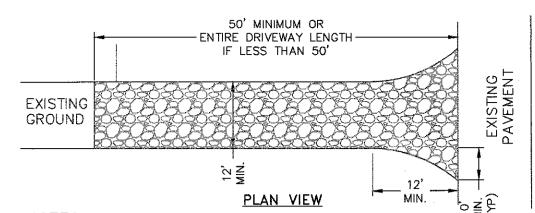
**SECTION** 

THROUGH PIPE

## CONVENTIONAL ABSORPTION TRENCH DETAIL NOT TO SCALE



NOT TO SCALE



1. STONE SIZE - USE 1-4 INCH STONE, OR RECLAIMED OR RECYCLED CONCRETE EQUIVALENT. THICKNESS - NOT LESS THAN SIX (6) INCHES. 3. WIDTH - 12 FOOT MINIMUM, BUT NOT LESS THAN THE FULL WIDTH AT POINTS WHERE INGRESS OR EGRESS OCCURS. 24 FOOT MINIMUM IF SINGLE ENTRANCE TO SITE. 4. GEOTEXTILE - WILL BE PLACED OVER THE ENTIRE AREA PRIOR TO PLACING OF STONE. 5. SURFACE WATER - ALL SURFACE WATER FLOWING OR DIVERTED TOWARD CONSTRUCTION ENTRANCES SHALL BE PIPED BENEATH THE ENTRANCE. IF PIPING IS IMPRACTICAL, A MOUNTABLE BERM WITH 5:1 SLOPES WILL BE

6. MAINTENANCE - THE ENTRANCE SHALL BE MAINTAINED IN A CONDITION WHICH WILL PREVENT TRACKING OR FLOWING OF SEDIMENT ONTO PUBLIC RIGHTS-OF-WAY. THIS MAY REQUIRE PERIODIC TOP DRESSING WITH ADDITIONAL STONE AS CONDITIONS DEMAND AND REPAIR AND/OR CLEANOUT OF ANY MEASURE USED TO TRAP SEDIMENT, ALL SEDIMENT SPILLED, DROPPED, WASHED OR TRACTED ONTO PUBLIC RIGHTS-OF-WAY MUST BE REMOVED IMMEDIATELY. 7. WHEN WASHING IS REQUIRED, IT SHALL BE DONE ON AN AREA STABILIZED WITH STONE AND WHICH DRAINS INTO AN APPROVED SEDIMENT TRAPPING

8. PERIODIC INSPECTION AND NEEDED MAINTENANCE SHALL BE PROVIDED AFTER EACH RAIN. STABILIZED CONSTRUCTION

ENTRANCE DETAIL NOT TO SCALE

## **EROSION AND SEDIMENT CONTROL NOTES:**

. ALL EROSION CONTROL MEASURES EMPLOYED DURING THE CONSTRUCTION PROCESS SHALL BE INSPECTED BY THE CONTRACTOR IN ACCORDANCE WITH THE MAINTENANCE SCHEDULE. ALL EROSION CONTROL STRUCTURES SHALL BE REPAIRED AND MAINTAINED AS NECESSARY BY THE CONTRACTOR 2. ALL STORMWATER MANAGEMENT STRUCTURES (E.G. CATCH BASINS) SHALL BE REGULARLY INSPECTED FOR SEDIMENT ACCUMULATIONS. CATCH BASINS SHALL BE CLEANED WHEN SEDIMENT DEPTH REACHES A MAXIMUM OF ONE-HALF THE AVAILABLE

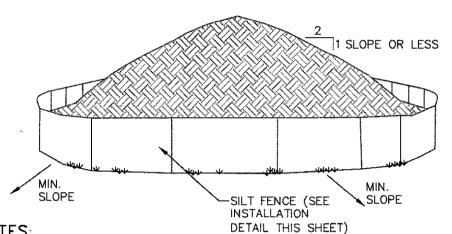
ALL EROSION CONTROL INSTALLATION AND MAINTENANCE MEASURES SHALL MEET THE REQUIREMENTS OF THE NEW YORK STANDARDS AND SPECIFICATIONS FOR EROSION AND SEDIMENT CONTROL. ANY PILE OF POTENTIALLY EROSIVE MATERIAL TEMPORARILY STOCKPILED ON THE SITE DURING THE CONSTRUCTION PROCESS SHALL BE LOCATED IN AN AREA AWAY FROM STORM DRAINAGE AND SHALL BE PROPERLY PROTECTED FROM EROSION BY A SURROUNDING SILT

PERMANENT SEEDED AREAS FOR EROSION CONTROL SHALL BE IN ACCORDANCE WITH DETAIL AND SPECIFICATIONS ON THE DETAILS SHEET. AREAS UNDERGOING CLEARING OR GRADING AND WHERE WORK IS DELAYED OR COMPLETED AND WILL NOT BE REDISTURBED FOR A PERIOD OF 21 DAYS OR MORE SHALL BE STABILIZED WITH TEMPORARY OR PERMANENT VEGETATIVE COVER WITHIN 14 ON-SITE DUST CONTROL SHALL BE ACCOMPLISHED BY STANDARD METHODS OF LIGHTLY WATERING ALL EXPOSED SOIL AND RAPIDLY STABILIZING THE REGRADED AREAS

WITH TOPSOIL, LOAM AND/OR SEEDING 8. THE CITY ENGINEER AND PROJECT ENGINEER SHALL BE NOTIFIED NO LESS THAN 48 HOURS PRIOR TO THE START OF ANY SITE WORK, AND BY SUCH NOTIFICATION, SHALL BE PROVIDED WITH THE NAME AND TELEPHONE NUMBER OF THE GENERAL CONTRACTOR RESPONSIBLE FOR SUCH WORK. 9. THE CITY AND/OR ITS REPRESENTATIVES MAY INSPECT EROSION AND SEDIMENT

CONTROL PRACTICES ON THE SITE DURING CONSTRUCTION AND RECOMMEND THAT THE CONTRACTOR INSTALL ADDITIONAL EROSION CONTROL MEASURES IF DEEMED NECESSARY TO PROTECT ANY UNDISTURBED AREAS OF THE SITE. ANY SUCH REQUESTS SHALL BE MADE DIRECTLY TO THE CONTRACTOR AND QUALIFIED PROFESSIONAL AND FOLLOWED UP WITH A WRITTEN NOTIFICATION TO THE DEVELOPER. IN ADDITION, THE PROJECT ENGINEER SHALL BE CONSULTED ON ANY SPECIAL ADDITIONS OR DELETIONS OF EROSION CONTROL MEASURES WARRANTED BY CHANGING FIELD CONDITIONS. 10. THE CONTRACTOR/OWNER SHALL MAINTAIN A RECORD OF ALL EROSION AND SEDIMENT CONTROL INSPECTION REPORTS AT THE SITE IN A LOG BOOK. THE SITE LOG BOOK SHALL BE MAINTAINED ON SITE AND BE MADE AVAILABLE TO THE PERMITTING AUTHORITY. THE OWNER/CONTRACTOR SHALL, ON A MONTHLY BASIS, POST AT THE SITE A SUMMARY OF THE SITE INSPECTION ACTIVITIES IN A PUBLICLY ACCESSIBLE LOCATION. 11. IF GROUNDWATER IS ENCOUNTERED DURING CONSTRUCTION ACTIVITIES, THE CONTRACTOR SHALL CONSTRUCT A DEWATERING PIT IN ACCORDANCE WITH NEW YORK STANDARDS AND SPECIFICATIONS FOR EROSION AND SEDIMENT CONTROL TO FILTER WATER FOR PUMPING TO A SUITABLE LOCATION.

12. WHEN ALL DISTURBED AREAS ARE STABLE, ALL TEMPORARY EROSION AND SEDIMENT CONTROL MEASURES SHALL BE REMOVED PER THE APPROVAL OF THE TOWN ENGINEER AND QUALIFIED PROFESSIONAL.



1. AREA CHOSEN FOR STOCKPILING OPERATIONS SHALL BE DRY AND STABLE.
2. EACH PILE SHALL BE SURROUNDED WITH SILT FENCING, THEN STABILIZED WITH VEGETATION OR COVERED.

<u>TEMPORARY SOIL STOCKPILE DETAIL</u> NOT TO SCALE

## DRAWN BY: BY AG CHECKED BY: MAB REVISIONS: REVISIONS: NO. DATE DESCRIPTION BY NO. DATE DESCRIPTION





HUDSON LAND DESIGN PROFESSIONAL ENGINEERING P.C 174 MAIN ST., BEACON, NEW YORK 12508 13 CHAMBERS ST., NEWBURGH, NEW YORK 12550 PH: 845-440-6926

SDS & EROSION AND SEDIMENT CONTROL DETAILS

317 NORTH PLAN ROAD

317 NORTH PLANK ROAD TOWNOF NEWBURGH ORANGE COUNTY, NEW YORK

TAX ID: 35-3-6 & 35-3-7

JOB #: 2018:035

DATE: 12/4/18

SCALE: AS NOTED TITLE: SD-2

SHEET: 4 OF 4

UNAUTHORIZED ALTERATIONS OR ADDITIONS TO THIS DRAWING IS A VIOLATION OF SECTION 7209.2 OF THE NEW YORK EDUCATION LAW